Phase I Environmental Site Assessment

Caddo Ward II Industrial Development Corporation

Ward II Industrial Park Caddo Parish, Louisiana

September 2021

PREPARED IN ACCORDANCE WITH PHASE I ENVIRONMENTAL SITE PROCESS ASTM DESIGNATION E 1527-13



TABLE OF CONTENTS

1.0	SUMM	IARY	1		
2.0	INTRODUCTION				
	2.1	Purpose	8		
	2.2	Scope of Services	9		
	2.3	SIGNIFICANT ASSUMPTIONS	9		
	2.4	LIMITATIONS AND EXCEPTIONS	9		
	2.5	SPECIAL TERMS AND CONDITIONS	10		
	2.6	User Reliance	10		
3.0	SITE DESCRIPTION				
	3.1	LOCATION AND LEGAL DESCRIPTION	11		
	3.2	SITE AND VICINITY GENERAL CHARACTERISTICS	11		
	3.3	CURRENT USE OF THE PROPERTY	13		
	3.4	DESCRIPTION OF STRUCTURES, ROADS, OTHER IMPROVEMENTS			
	0.1	ON THE SITE	13		
	3.5	CURRENT USES OF ADJOINING PROPERTIES			
	3.3	CONNENT USES OF ADJOINING FROM EXTRES			
4.0	USER	PROVIDED INFORMATION			
	4.1	TITLE RECORDS			
	4.2	ENVIRONMENTAL LIENS OR ACTIVITY AND USE LIMITATIONS			
	4.3	Specialized Knowledge			
	4.4	COMMONLY KNOWN OR REASONABLY ASCERTAINABLE INFORMATION	16		
	4.5	VALUATION REDUCTION FOR ENVIRONMENTAL ISSUES	17		
	4.6	OWNER, PROPERTY MANAGER, AND OCCUPANT INFORMATION	17		
	4.7	REASON FOR PERFORMING PHASE I	18		
5.0	RECORDS REVIEW				
	5.1	STANDARD ENVIRONMENTAL RECORD SOURCES			
	5.2	ADDITIONAL ENVIRONMENTAL RECORD SOURCES			
	5.3	Physical Setting Sources			
	5.4	HISTORICAL USE INFORMATION ON THE PROPERTY			
	5.5	HISTORICAL USE INFORMATION ON ADJOINING PROPERTIES			
6.0	SITE RECONNAISSANCE				
0.0	6.1	METHODOLOGY AND LIMITING CONDITIONS			
	6.2	GENERAL SITE SETTING			
	6.3	Interior and Exterior Observations			
7.0	INTERVIEWS				
7.0		INTERVIEWS WITH OWNER, SITE MANAGER, AND OCCUPANTS			
	7.1				
	7.2	INTERVIEWS WITH LOCAL GOVERNMENT OFFICIALS	31		
8.0	FINDINGS, OPINIONS AND CONCLUSIONS				
9.0	ADDITIONAL SERVICES				
	9.1	ASBESTOS-CONTAINING BUILDING MATERIALS AND LEAD-BASED PAINT	38		
	9.2	Radon	38		

	9.3 LEAD-IN-DRINKING-	Lead-In-Drinking-Water	38		
	9.4	MOLD	38		
	9.5	WETLANDS	38		
	9.6	ENDANGERED SPECIES	39		
10.0	REFERENCES4				
11.0	SIGNATURES OF ENVIRONMENTAL PROFESSIONALS				
12.0	QUAL	IFICATIONS OF ENVIRONMENTAL PROFESSIONALS	42		
	APPEI	NDICES	43		
		SITE MAPS	44		
		SITE PHOTOGRAPHS	45		
		HISTORICAL RESEARCH DOCUMENTATION			
		RECORDS REVIEW DOCUMENTATION			
		INTERVIEW DOCUMENTATION			
		ADDITIONAL SERVICES DOCUMENTATION	49		

1.0 SUMMARY

Headwaters, Inc. was retained by North Louisiana Economic Partnership on behalf of Caddo Ward II Industrial Development Corporation to conduct a Phase I Environmental Site Assessment (ESA) on an approximate 975.78-acre parcel of land located within Caddo Parish, Louisiana. For the purposes of this Phase I ESA, the property is referred to as the Ward II Industrial Park site. The Phase I ESA was completed during July to September 2021. Headwaters, Inc. completed the site reconnaissance visits on July 26, 27 and 28 and September 21, 2021. This Phase I ESA is prepared for Ward II Industrial Development Corporation, Caddo Parish Commission and North Louisiana Economic Partnership. They are the only intended users of this report.

This report describes the methodology used to conduct the ESA, results of the ESA and conclusions based upon the data collected. Headwaters, Inc. performed this ESA in conformance with standards developed and published by the ASTM International as ASTM *Standard Practice for Environmental Site Assessments* (*Designation E 1527-13*). This assessment was conducted in accordance with the requirements of the Environmental Protection Agency's "All Appropriate Inquiries" final rule as recorded in 40 CFR Part 312 and the American Society for Testing and Materials (ASTM) Standard Practice for Environmental Site Assessments: Phase I Environmental Site Assessment Process, ASTM Standard E 1527-13.

The subject property is located within Section 1, Township 21 North, Range 16 West and Sections 5, 6, and 8, Township 21 North, Range 15 West, Caddo Parish, Louisiana. The property is approximately 975.78 acres in size and is situated along Roy "Hoppy" Hopkins Drive between Louisiana Highway 1 and Louisiana Highway 170/Gilliam-Vivian Road just southeast of the town of Vivian in Caddo Parish, Louisiana. More specifically, the property is located at Global Positioning System (GPS) coordinates 32.839114, -93.959510. No physical street address was noted for the property.

Primary access to the subject property is provided via Louisiana Highway 170/Gilliam-Vivian Road to the east and Louisiana Highway 1 to the west. Internal access throughout the property is primarily restricted to Roy "Hoppy" Hopkins Drive that transects the central portion of the property from east to west. Access to the undeveloped portions of the industrial park is primarily restricted to foot and UTV travel.

Parcels of land in Caddo Parish are assigned a Geographical Number by the tax assessor's office with the first six digits representing the Township/Range/Section. According to the Caddo Parish public records, the subject property is currently comprised of twelve (12) tax parcels including:

- 211505000002500 owned by Caddo Ward II Industrial Development Corporation (152.453 acres)
- 211506000000700 owned by Caddo Parish Commission (160 acres)
- 211506000001800 owned by Caddo Ward II Industrial Development Corporation (29.091 acres)
- 211506000001900 owned by Caddo Ward II Industrial Development Corporation (7.909 acres)
- 211506000002200 owned by Caddo Ward II Industrial Development Corporation (238.03 acres)
- 211508000001200 owned by Caddo Ward II Industrial Development Corporation (40 acres)
- 21160100000100 owned by Caddo Parish Commission (69 acres)
- 21160100003000 owned by Caddo Ward II Industrial Development Corporation (9.48 acres)
- 211601000002200 owned by Caddo Ward II Industrial Development Corporation (192.482 acres)
- 211601000001400 owned by James S. Hubbard (21.54 acres)
- 21160100001000 owned by Knight Land & Oil Development Company, LLC (39.85 acres)
- 211601000001900 owned by Doylene Moore (25.5 acres)

A Chain of Title for the property was not provided by the user for review and inclusion into this assessment. Warranty Deeds were provided by the user and are included in the appendices to this report.

The preponderance of the subject property can best be currently described as vacant industrial property utilized for silviculture purposes. Most of the property is forested with some areas cleared for future development. Dating back to 1949, the property was in trees and open fields and most likely utilized for both agriculture and silviculture purposes as well as rural residential. Interior roads can be seen laid out through the central portion of the site. Louisiana Highway 170 is visible along the eastern boundary. The Superior Oil Refinery is observed to the southwest of the subject property. Surrounding properties are mostly forested with some open fields. In a 1957 aerial photograph, the property appears with scattered trees and a few open fields. In a 1970 aerial, the southeastern portion of the property appears to be in oil field use while the rest of the property remains in agriculture and silviculture. No changes occurred on

the property on the 1975 aerial except for a timber harvest on the eastern portion of the subject property. In a 1985 aerial photograph, the subject property appears much the same as it did on the 1975 aerial. Superior Tie & Timber can be seen on the former location of the Superior Oil Refinery to the southwest. A 1989 aerial shows another timber harvest in the central portion of the subject property. Roy "Hoppy" Hopkins Drive is first visible on the 1998 aerial photograph and enters the property from the west before terminating in the central portion of the site. Allen's Electric Motor Services was constructed on the adjacent property to the west on the 2004 imagery. In a 2007 aerial photograph, Roy "Hoppy" Hopkins Drive was extended east through the central portion of the property to connect with Louisiana Highway 170. In addition, a square lot was cleared for future industrial development. No changes occurred on the 2010 imagery. An oil/gas well was constructed on the adjoining property to the south on the 2013 imagery. In a 2017 aerial, more land within the central portion of the subject property was cleared for development. Based on our investigations, no other known land use has been associated with the subject property. Currently, there are no structures located on the site.

The property is located outside the town limits of Vivian, Louisiana and Caddo Parish does not have zoning classifications. Most of the property is located within Zone X, an area of minimal flood hazard. However, 37.80 acres of the subject property along a drainage in the eastern portion of the site is located within Zone A, an area with a one percent annual chance flood hazard.

A review of the U.S.G.S. 1998 Vivian South, Louisiana Quadrangle Maps covering the subject property revealed that the property is gently sloping with an elevation ranging from of approximately 200 to 330 feet above sea level. The general topographic gradient of the property is south in the eastern portion of the subject property and west in the western portion of the site. Drainage from the property is directed generally south in the eastern portion of the site towards Tiger Branch. The western portion of the property drains west-southwest towards Harold Creek.

The geographic area in which the property is located has been historically rural in nature. Located within the Western Coastal Plain (133B) Major Land Resource Area, forest and grassland are important land uses. This area supports pine-hardwood vegetation. The forested areas in this MLRA are used to produce lumber and pulpwood. The cleared land is used mostly for pasture and hay. Where the water supply is adequate, such crops as corn, grain sorghum, oats, soybeans, peanuts, rice, and vegetables are grown.

Headwaters, Inc. retained Environmental Data Resources, Inc. (EDR) to provide the EDR Area/Corridor Report, which is an environmental database search of local, state, tribal and federal agency information. The search was performed to the minimum search distance required by ASTM E 1527-13 standards. The information was compiled by EDR and is documented in a report dated July 23, 2021 located in the appendices to this report.

The records review conducted on the property by EDR did not reveal the presence of any recognized environmental conditions that would point towards the likely presence of contamination on the subject property. The subject property was listed in one (1) of the databases searched by EDR.

A review of the Underground Injection Wells Listing (UIC), as provided by EDR, and dated 02/02/2021 has revealed that there is one (1) UIC site within the subject property.

1. Exxon SWD #1, Serial # 974422 operated by Nathan Hale Oil Co. located on the subject property in Section 5, Township 21 North, Range 15 West, Caddo Parish is listed in the UIC database. This well is listed as an active injection well that produced salt water. It was permitted in 2013. The measured depth is 1,320 feet. According to the latest inspection report, this well is in compliance and passed inspection. Given the achieved compliance, no impacts to the subject property are expected.

Furthermore, one (1) surrounding site was identified within multiple databases in the search radius around the subject property.

A review of the CORRACTS list, as provided by EDR, and dated 03/22/2021 has revealed that there is one (1) CORRACTS site within approximately one (1) mile of the subject property.

A review of the DEL SHWS list, as provided by EDR, and dated 04/08/2021 has revealed that there is one (1) DEL SHWS site within approximately one (1) mile of the subject property.

1. Superior Tie & Timber Co. also known as Trans-Serve Inc. located at 14800 Highway 1, Vivian, LA 71082 is listed on the Deleted Potential & Confirmed Hazardous Waste/Contaminated Sites (DEL SHWS), National Pollutant Discharge Elimination System (NPDES), LDEQ UST and Remediation Division (REM), Superfund

Enterprise Management System Archive (SEMS-Archive), Corrective Action Report (CORRACTS), RCRA-Treatment, Storage and Disposal (TSDF) and RCRA-Large Quantity Generators (LQG) databases. This company engaged primarily in the business of manufacturing wooden railroad ties. Operations commenced in 1980 on the former site of the Superior Oil Refinery. The facility was originally classified as a TSD with creosote wood preservation followed by wastewater treatment via aeration basin and transfer to evaporation ponds. The facility is a RCRA generator (LAD 980622054) listed as a Class I LQG. The facility received closure permit LAD980622054-CP1 for Evaporation Pond 1 in 1985. The facility currently has a town permit #91187-2 for its wastewater discharge into the Vivian wastewater treatment system. During a June 2000 site inspection, the facility appeared to discharge storm water runoff under NPDES LAR00A11S. A 45,000-gallon capacity underground storage tank (UST) used to store creosote fuel/oil mix was closed in 1992 under LDEQ UST Division. EPA performed a preliminary assessment of this site in 1988-1989. According to the report, the facility was an active creosote wood treatment plant that did not store or generate hazardous waste. The facility's wastewater was discharged into the Vivian wastewater treatment system. Evaporation pond 1 was used for wastewater treatment but it was clean closed under DEQ-HWD in 1986. Soil and groundwater sampling conducted by the EPA showed no contamination migration on the site. Based on the results of the preliminary assessment, the EPA assigned the site a No Further Action Planned (NFRAP) designation in 1989. In June 2000, LDEQ-RSD conducted a follow-up inspection and, after examining all permit information, made a complete tour of the facility noting no serious environmental problems. LDEQ-OEC also conducted an inspection of the facility in June 2000 and found two violations which were corrected at the time of the inspection. As a result, it was recommended that the LDEQ-RSD take No Further Action (NFA) regarding the site. Superior Tie & Timber is currently registered as an Archived superfund site by the EPA and does not require any clean up action or further investigation at this time. Superior Tie and Timber is located 0.572 miles south of the subject property. Given the NFA designation, no impacts to the subject property are anticipated.

The site reconnaissance activities conducted on the property by Headwaters, Inc. revealed the presence of **recognized environmental conditions** that would point towards the likely presence of contamination

on the subject property. During the site investigation conducted on July 26, 27 and 28, 2021, Headwaters, Inc. noted no evidence of hazardous substances but did reveal petroleum products located within the subject property. Specifically, stained soil in the vicinity of an oil well operated by Nathan Hale Oil Company. The soil staining was observed near Humble D-1 Serial No. 113147 which is an active-producing oil well. This well was permitted in 1965 and completed in 1966. The well passed inspection in 2014 and 2020. The soil staining appears to be coming from a flow line leak. It is the recommendations of this Phase I ESA that the soil staining be excavated and properly disposed of offsite. In addition, consideration should be given to a limited Phase II ESA in this area including soil testing and/or groundwater monitoring to determine the presence or absence of the identified REC.

Five (5) **potential business environmental risks** were identified. These potential business environmental risks could have an impact on the business associated with the planned use of the property.

- 1. The EDR DataMap™ Well Search Report revealed the presence of approximately forty-nine (49) state oil/gas wells located within the boundaries of the subject property. The location and/or presence of these oil/gas wells should be considered during any construction/redevelopment activities.
- Review of the 1998 Vivian South, LA Quadrangle map revealed the presence of Hancock Cemetery located within the boundaries of the subject property. The location and/or presence of this cemetery should be considered during any construction/redevelopment activities.
- 3. The National Wetlands Inventory (NWI) revealed the presence of potential riverine streams within the boundaries of the subject property. Given this, a U.S. Army Corps of Engineers (USACE) Section 404 wetlands permit authorization may be required for the proposed construction project and further coordination with the USACE Vicksburg District Regulatory Program may be required. A copy of the NWI map is included in the appendices of this report.
- 4. A review of the Federal Emergency Management Agency's National Flood Insurance Program, Caddo Parish Unincorporated Areas Flood Insurance Rate Map Panel 22017C0200H dated 5/19/2014 was conducted. This review confirmed that most of the subject property is in Zone X, an area of minimal flood hazard.

However, 37.80 acres of the subject property along a drainage in the eastern portion of the site is located within Zone A, an area with a one percent annual chance flood hazard. A copy of the FEMA flood map is included in the appendices of this report.

5. A review of the United States Department of the Interior Fish and Wildlife Service Louisiana Ecological Services Field Office List of threatened and endangered species that may occur in the proposed project location or may be affected by the proposed project revealed the presence of four (4) threatened, endangered, or candidate species on this species list. These include the Northern Long-eared Bat (*Myotis septentrionalis*), Red-cockaded Woodpecker (*Picoides borealis*), Monarch Butterfly (*Danaus plexippus*) and *Geocarpon minimum*. Given this, further coordination with the Louisiana Ecological Services Field Office may be required.

2.0 INTRODUCTION

2.1 PURPOSE

The purpose of conducting this Phase I Environmental Assessment is to determine if the real property (including improvements) being considered for purchase or development is subject to "recognized environmental conditions," particularly those described in the Comprehensive Environmental Response, Compensation and Liability Act (CERCLA) and the Clean Water Act (CWA), where applicable. The term "recognized environmental conditions", as defined under ASTM E 1527-13, is intended to mean the presence or likely presence of hazardous substances or petroleum products that may be found in, on, or at a property due to any release to the environment; under conditions indicative of a release to the environment; or under conditions that pose a material threat of a future release to the environment. The term is not intended to include "de minimis" conditions that generally do not present a threat to human health or the environment and that generally would not be the subject of an enforcement action if brought to the attention of appropriate governmental agencies. conditions are not recognized environmental conditions. The preparation of this environmental site assessment is intended to permit the user to satisfy one of the requirements to qualify for the "innocent landowner, contiguous property owner, or bona fide limitations prospective purchaser" to CERCLA liability (hereinafter, the "landowner liability protections" or "LLPs"), that is, the practice that constitutes "all appropriate inquiries into the previous ownership and uses of the property consistent with good commercial and customary practice" as defined in 42 U.S.C. §9601(35) (B).

In addition to the "landowner liability protections" to CERCLA liability, it is further the intent of this Phase I Environmental Site Assessment (ESA) to complete a coordination process with all the appropriate local, state, and federal resource agencies to provide reasonably ascertainable documentation of all potential recognized environmental conditions that may affect the utilization of the subject property for use as commercial real estate. As a result, coordination with all appropriate local, state, and federal resource agencies was completed and documentation of the coordination process is included within the appendices to this report.

2.2 **SCOPE OF SERVICES**

The scope of services limiting the performance of this environmental site assessment shall be inclusive only to the extent that the following methodology was observed:

- 2.2.1 A site description was prepared that describes the surficial and obvious physical characteristics of the property being assessed to include the past and present uses and those of the adjoining properties.
- **2.2.2** Local, state, federal and other reasonably ascertainable records of public information were researched and evaluated as to the likelihood that the property is subject to recognized environmental conditions.
- 2.2.3 A formal and systematic site reconnaissance and interview process was conducted to evaluate and collect information from visual, physical, and verbal sources as to whether the property is subject to recognized environmental conditions.
- **2.2.4** A report detailing the findings, opinions and conclusions of the environmental site assessment was prepared that describes and provides documentary proof of the information concerning any identified recognized environmental conditions relating to the property.

The preparation of this assessment was conducted in accordance with procedures established by the ASTM International, ASTM Designation E 1527-13, "Standard Practice for Environmental Site Assessments: Phase I Environmental Site Assessment Process".

2.3 SIGNIFICANT ASSUMPTIONS

No significant assumptions were made during site reconnaissance or the records review process. This report is, however, based on the accuracy of interviews and reviewed records and databases.

2.4 <u>LIMITATIONS AND EXCEPTIONS</u>

This report is site-specific in that it relates to an assessment of environmental conditions of the specific parcel heretofore identified. Consequently, this report does not address any additional issues raised in transactions, such as the purchase of business entities, or interest therein, or of their assets, that may well involve environmental liability pertaining to properties previously owned or operated or other off-site environmental liabilities.

No environmental site assessment can wholly eliminate uncertainty regarding the potential for recognized environmental conditions relating to a property. Performance of this environmental site assessment is intended to reduce, but not eliminate, uncertainty regarding the potential for recognized environmental conditions in connection within the subject property, and this report recognizes reasonable limits of time and cost.

2.5 **SPECIAL TERMS AND CONDITIONS**

Preparation of this report does not address whether requirements in addition to "all appropriate inquiries" have been met to qualify for LLPs (for example, the duties specified in 42 U.S.C. §9607(b)(3)(a) and (b), including the continuing obligation not to impede the integrity and effectiveness of activity and use limitations (AULs), or the duty to take reasonable steps to prevent releases, or the duty to comply with legally required release reporting obligations).

This report does not address requirements of any state or local laws or of any federal laws other than the all appropriate inquiries provisions of the LLPs. Users are cautioned that federal, state, and local laws may impose environmental assessment obligations that are beyond the scope of this report. Users should also be aware that there are likely to be other legal obligations regarding hazardous substances or petroleum products discovered on the property that are not addressed in this report and that may pose risks of civil and/or criminal sanctions for non-compliance.

2.6 <u>USER RELIANCE</u>

It is the responsibility of the user of this report to help identify the possibility of recognized environmental conditions relating to the property. This includes review of reasonably ascertainable recorded land title records and lien records for environmental liens or activity and use limitations currently recorded against or relating to the property.

3.0 SITE DESCRIPTION

3.1 LOCATION AND LEGAL DESCRIPTION

The subject property is located within Section 1, Township 21 North, Range 16 West and Sections 5, 6, and 8, Township 21 North, Range 15 West, Caddo Parish, Louisiana. The property is approximately 975.78 acres in size and is situated along Roy "Hoppy" Hopkins Drive between Louisiana Highway 1 and Louisiana Highway 170/Gilliam-Vivian Road just southeast of the town of Vivian in Caddo Parish, Louisiana. More specifically, the property is located at Global Positioning System (GPS) coordinates 32.839114, -93.959510. No physical street address was noted for the property.

Copies of the U.S.G.S. 1998 Vivian, Louisiana Quadrangle Map, the USDA NAIP 2019 color aerial photograph, and The EDR Aerial Photo Decade Package (Years 1949, 1957, 1970, 1975, 1985, 1989, 1998, 2004, 2007, 2010, 2013 and 2017) depicting the approximate site boundaries and surrounding areas are included in the appendices to this report.

3.2 SITE AND VICINITY GENERAL CHARACTERISTICS

In general, the subject property is located outside the town of Vivian, Louisiana in Caddo Parish. The geographic area in which the property is located has been historically rural in nature. Located within the Western Coastal Plain (133B) Major Land Resource Area, forest and grassland are important land uses. This area supports pine-hardwood vegetation. The forested areas in this MLRA are used to produce lumber and pulpwood. The cleared land is used mostly for pasture and hay. Where the water supply is adequate, such crops as corn, grain sorghum, oats, soybeans, peanuts, rice, and vegetables are grown.

The preponderance of the subject property can best be currently described as vacant industrial property utilized for silviculture purposes. Most of the property is forested with some areas cleared for future development. Dating back to 1949, the property was in trees and open fields and most likely utilized for both agriculture and silviculture purposes as well as rural residential. Interior roads can be seen laid out through the central portion of the site. Louisiana Highway 170 is visible along the eastern boundary. The

Superior Oil Refinery is observed to the southwest of the subject property. Surrounding properties are mostly forested with some open fields. In a 1957 aerial photograph, the property appears with scattered trees and a few open fields. In a 1970 aerial, the southeastern portion of the property appears to be in oil field use while the rest of the property remains in agriculture and silviculture. No changes occurred on the property on the 1975 aerial except for a timber harvest on the eastern portion of the subject property. In a 1985 aerial photograph, the subject property appears much the same as it did on the 1975 aerial. Superior Tie & Timber can be seen on the former location of the Superior Oil Refinery to the southwest. A 1989 aerial shows another timber harvest in the central portion of the subject property. Roy "Hoppy" Hopkins Drive is first visible on the 1998 aerial photograph and enters the property from the west before terminating in the central portion of the site. Allen's Electric Motor Services was constructed on the adjacent property to the west on the 2004 imagery. In a 2007 aerial photograph, Roy "Hoppy" Hopkins Drive was extended east through the central portion of the property to connect with Louisiana Highway 170. In addition, a square lot was cleared for future industrial development. No changes occurred on the 2010 imagery. An oil/gas well was constructed on the adjoining property to the south on the 2013 imagery. In a 2017 aerial, more land within the central portion of the subject property was cleared for development. Based on our investigations, no other known land use has been associated with the subject property. Currently, there are no structures located on the site.

The property is located outside the town limits of Vivian, Louisiana and Caddo Parish does not have zoning classifications. Most of the property is located within Zone X, an area of minimal flood hazard. However, 37.80 acres of the subject property along a drainage in the eastern portion of the site is located within Zone A, an area with a one percent annual chance flood hazard.

A review of the U.S.G.S. 1998 Vivian South, Louisiana Quadrangle Maps covering the subject property revealed that the property is gently sloping with an elevation ranging from of approximately 200 to 330 feet above sea level. The general topographic gradient of the property is south in the eastern portion of the subject property and west in the western portion of the site. Drainage from the property is directed generally south in the eastern portion of the site towards

Tiger Branch. The western portion of the property drains west-southwest towards Harold Creek.

3.3 CURRENT USE OF THE PROPERTY

The current land use of the property is a developing industrial park. The Caddo Ward II Industrial Park is located within the northwest corner of Louisiana in proximity to the states of Texas to the west and Arkansas to the north. This "Gateway Region" has a unique location close to two east-west interstate highways (I-20 and I-30), a north-south interstate (I-49), and a north-south rail service (KCS), providing easy access to millions of potential customers.

3.4 <u>DESCRIPTION OF STRUCTURES, ROADS, OTHER IMPROVEMENTS ON THE SITE</u>

The site reconnaissance did not reveal the presence of any structures currently located on the subject property. Initial development and improvements of the industrial park began on the west side and consist of an asphalt road, Roy "Hoppy" Hopkins Drive, that extends between Louisiana Highway 1 and Louisiana Highway 170. The industrial park currently has one tenant, Allen's Electric Motor Service, in an approximate 40,000 square foot building. This parcel was intentionally left out of the industrial park boundary for the purposes of this Phase I ESA and is considered an adjacent property to the west. Allen's Electric Motor services the oil field market in northwestern Louisiana.

The subject property has public road access to Roy "Hoppy" Hopkins Drive and Louisiana Highway 170/Gilliam-Vivian Road. Interior access within the site is primarily restricted to Roy "Hoppy" Hopkins Drive via an 80-foot wide right-of-way that transects the central portion of the property from east to west. Access to the undeveloped portions of the industrial park is primarily restricted to foot and UTV travel. No other roads, streets or parking facilities were identified within the boundaries of the subject property.

Other improvements to the site include water service through a 12-inch water main with hydrants, sanitary sewer service through an 8-inch sewer main with a lift station, street lighting, natural gas through a 4-inch gas main and electricity through a 69kV electric highline. Electricity is provided to the site by American Electric Power/Southwestern Electric Power Company (AEP/SWEPCO).

Water and sewer are provided by the Town of Vivian. Telecommunications are provided by Centurylink. Natural gas is provided by Center Point/Reliant.

3.5 CURRENT USES OF ADJOINING PROPERTIES

Most of the surrounding properties are in undeveloped forestland. Caddo Parish public records show the adjacent properties are:

- North Chevron U.S.A. Inc.
- North Doylene Moore
- North Michael Raymond Sloss 12.5% et al
- North BW&C Equipment Co. Inc. ½ et al
- North Parker Family Interests, LLC
- North The One Foundation
- North Red Oak Properties, LLC
- North LA Highway 170
- North Sarah Virginia Barlow
- North James Gregory Lacaze & Lorrie Ann Lewing Lacaze
 & Travis L. Freeman
- North Munis K. Woolbert, Jr.
- East Shelly T. Hortman and Scott A. Hortman ½ et al
- South Mount Gilead Road
- South John A. Caldwell, et al
- South Karen Lee Bonner Moore
- South Andrew Pauland Wells
- South Nathan and Becky Joyce Jetton Hale
- South Texaco, Inc.
- South James S. Hubbard
- West Allen's Electric Motor Service, Inc.
- West Stephen Randall Wilson, Jr.
- West Billie Platt and Gale Carr ½ et al
- West KCS railroad

Allen's Electric Motor Service, Inc. on the adjoining property to the west occupies an approximate 40,000 square foot industrial building that was built around 2002. It services the oil field market in northwestern Louisiana.

4.0 USER PROVIDED INFORMATION

4.1 TITLE RECORDS

A file examination and title search has not been provided on the subject property. Copies of Warranty Deed(s) for the property were provided by the user and are included in the appendices to this report. According to the Caddo Parish public records, the subject property is currently comprised of twelve (12) tax parcels including:

- 211505000002500 owned by Caddo Ward II Industrial Development Corporation (152.453 acres)
- 211506000000700 owned by Caddo Parish Commission (160 acres)
- 211506000001800 owned by Caddo Ward II Industrial Development Corporation (29.091 acres)
- 211506000001900 owned by Caddo Ward II Industrial Development Corporation (7.909 acres)
- 211506000002200 owned by Caddo Ward II Industrial Development Corporation (238.03 acres)
- 211508000001200 owned by Caddo Ward II Industrial Development Corporation (40 acres)
- 211601000000100 owned by Caddo Parish Commission (69 acres)
- 211601000003000 owned by Caddo Ward II Industrial Development Corporation (9.48 acres)
- 211601000002200 owned by Caddo Ward II Industrial Development Corporation (192.482 acres)
- 211601000001400 owned by James S. Hubbard (21.54 acres)
- 211601000001000 owned by Knight Land & Oil Development Company, LLC (39.85 acres)
- 211601000001900 owned by Doylene Moore (25.5 acres)

The most recent past owners have been Lakeway Development, Barrow Health, and Texaco. It is understood that the user is performing due diligence on the property to utilize this information to help market Ward II Industrial Park as a viable location for industrial manufacturing, warehousing and/or distribution purposes.

4.2 ENVIRONMENTAL LIENS OR ACTIVITY AND USE LIMITATIONS

No evidence of any past environmental liens and/or activity and use limitations were noted relative to the property. A Chain of Title for the property was not provided by the user for review and inclusion into this assessment. Warranty Deed(s) for the property were provided by the user and are included in the appendices to this report. According to EDR's report, no Federal Superfund Liens were found on the subject property. Additionally, the records review did not reveal the presence of any CERCLA Lien Information on the subject property. The user is not aware of any environmental cleanup liens or activity and land use limitations against the property. The Ward II Industrial Park is subject to restrictive covenants that dictate the land use, building construction, height limitations, building set-backs, driveway approaches, parking areas, loading docks, outside storage, fencing, easements, tract subdivision, signs, landscaping, site maintenance, waste discharge, nuisances and pollution.

4.3 SPECIALIZED KNOWLEDGE

The user has no specialized knowledge or experience related to the property other than what is contained in this report. The subject property has traditionally been used for agriculture, silviculture, rural residential, cemetery and oil/gas exploration purposes. No other land use other than for what has been previously mentioned has been associated with the property. This park is owned by two public entities – Ward II Industrial Development Corporation and the Caddo Parish Commission. Neither property owner is engaged in business that provides specialized knowledge of chemicals and processes used by neighboring parcels.

4.4 <u>COMMONLY KNOWN OR REASONABLY ASCERTAINABLE</u> <u>INFORMATION</u>

The user is not aware of any commonly known or reasonably ascertainable information relating to the property other than what is contained in this report. Conveyance records of Caddo Parish, LA were examined for the surface ownership of the subject property. Recent past owners have been Lakeway Development, Barrow Health, and Texaco. The subject property traditionally has been used for agriculture, silviculture, rural residential, cemetery and oil/gas exploration purposes. Furthermore, no specific

chemicals are present or once were present on the property other than those used for those purposes. No chemical spills or other releases have been associated with the property and no environmental cleanups have taken place on the property according to site reconnaissance, records reviewed and interviews with those knowledgeable of the property. The property may have included the use of herbicides, pesticides, and fertilizers in connection with past farming activities. However, herbicides, pesticides, and fertilizers are usually excluded from recognized environmental conditions (RECs) as defined by ASTM Practice E 1527-13 if applied in accordance with labeling requirements established for that product or typical routine application. In addition, redevelopment of the property will result in mixing of the soils. As a result, any previous farming use, including the use of herbicides, pesticides, and fertilizers, is not anticipated to impact the property.

4.5 VALUATION REDUCTION FOR ENVIRONMENTAL ISSUES

According to the user, the purchase price is commensurate with fair market value of the property. The purpose of this industrial park is to generate jobs within a rural community. Any change in the purchase price would be intended to secure well paid jobs, not because of a known contaminant. An appraisal of the property was not provided by the user. It should be noted that the user is not required to disclose the actual purchase price to the environmental professional.

4.6 OWNER, PROPERTY MANAGER, AND OCCUPANT INFORMATION

According to the Caddo Parish public records, the subject property is currently comprised of twelve (12) tax parcels including:

- 211505000002500 owned by Caddo Ward II Industrial Development Corporation (152.453 acres)
- 211506000000700 owned by Caddo Parish Commission (160 acres)
- 211506000001800 owned by Caddo Ward II Industrial Development Corporation (29.091 acres)
- 211506000001900 owned by Caddo Ward II Industrial Development Corporation (7.909 acres)
- 211506000002200 owned by Caddo Ward II Industrial Development Corporation (238.03 acres)
- 211508000001200 owned by Caddo Ward II Industrial Development Corporation (40 acres)

- 211601000000100 owned by Caddo Parish Commission (69 acres)
- 211601000003000 owned by Caddo Ward II Industrial Development Corporation (9.48 acres)
- 211601000002200 owned by Caddo Ward II Industrial Development Corporation (192.482 acres)
- 211601000001400 owned by James S. Hubbard (21.54 acres)
- 21160100001000 owned by Knight Land & Oil Development Company, LLC (39.85 acres)
- 211601000001900 owned by Doylene Moore (25.5 acres)

The property is currently vacant. The user requested the Phase I ESA for their use in marketing the property as a viable location for manufacturers and distributors.

4.7 REASON FOR PERFORMING PHASE I

The reason for performing the Phase I ESA is to satisfy the requirements to qualify for landowner liability protection (LLP) to CERCLA liability.

5.0 RECORDS REVIEW

5.1 STANDARD ENVIRONMENTAL RECORD SOURCES

5.1.1 FEDERAL NPL SITE LIST

The records review did not reveal the presence of any national priority list sites or proposed national priority list sites within a 1.0-mile radius of the subject property. Further, no federal superfund liens were found on the subject property.

5.1.2 FEDERAL DELISTED NPL SITE LIST

The records review did not reveal the presence of any national priority list deletions within a 1.0-mile radius of the subject property.

5.1.3 FEDERAL CERCLIS LIST

The records review did not reveal the presence of any federal facility site information listing or superfund enterprise management system sites within a 0.5-mile radius of the subject property.

5.1.4 FEDERAL CERCLIS NFRAP SITE LIST

The records review did not reveal the presence of any archived superfund enterprise management system sites within a 0.5-mile radius of the subject property.

5.1.5 FEDERAL RCRA CORRACTS FACILITIES LIST

A review of the CORRACTS list, as provided by EDR, and dated 03/22/2021 has revealed that there is one (1) CORRACTS site within approximately one (1) mile of the subject property.

Superior Tie and Timber located at 14800 Highway 1, Vivian, LA 71082 is listed on the CORRACTS database. The facility is a RCRA generator (LAD 980622054) listed as a Class I Large Quantity Generator. Superior Tie and Timber is located 0.572 miles south of the subject property.

5.1.6 FEDERAL RCRA NON-CORRACTS TSD FACILITIES LIST

The records review did not reveal the presence of any RCRA-treatment, storage, and disposal facilities within a 0.5-mile radius of the subject property.

5.1.7 FEDERAL RCRA GENERATORS LIST

The records review did not reveal the presence of any RCRA-large quantity generators, RCRA-small quantity generators, or RCRA-conditionally exempt small quantity generators within a 0.25-mile radius of the subject property.

5.1.8 FEDERAL INSTITUTIONAL CONTROL/ENGINEERING CONTROL REGISTRIES

The records review did not reveal the presence of any land use control information system registries, engineering controls sites list, or sites with institutional controls within a 0.5-mile radius of the subject property.

5.1.9 FEDERAL ERNS LIST

The records review did not reveal the presence of any emergency response notification system list on the subject property.

5.1.10 STATE AND TRIBAL-EQUIVALENT CERCLIS

The records review did not reveal the presence of any CERCLA/Uncontrolled sites file list within approximately 1.0 mile of the subject property.

5.1.11 STATE AND TRIBAL LANDFILL AND/OR SOLID WASTE DISPOSAL SITE LISTS

The records review did not reveal the presence of any solid waste landfills or debris site locations within a 0.5-mile radius of the subject property.

5.1.12 STATE AND TRIBAL LEAKING STORAGE TANK LISTS

The records review did not reveal the presence of any leaking underground storage tanks or leaking underground storage tanks on Indian land within approximately 0.5 miles of the subject property.

5.1.13 STATE AND TRIBAL REGISTERED STORAGE TANK LISTS

The records review did not reveal the presence of any underground storage tanks, above ground storage tanks, or underground storage tanks on Indian land within approximately 0.25 miles of the subject property.

5.1.14 <u>STATE AND TRIBAL INSTITUTIONAL</u> CONTROL/ENGINEERING CONTROLS REGISTRIES

The records review did not reveal the presence of any sites with engineering controls or sites with institutional controls within a 0.5-mile radius of the subject property.

5.1.15 STATE AND TRIBAL VOLUNTARY CLEANUP SITES

The records review did not reveal the presence of any voluntary cleanup priority listing or voluntary evaluation program sites within a 0.5-mile radius of the subject property.

5.1.16 STATE AND TRIBAL BROWNFIELD SITES

The records review did not reveal the presence of any uncontrolled sites list within approximately 0.5 miles of the subject property.

5.2 ADDITIONAL ENVIRONMENTAL RECORD SOURCES

5.2.1 LOCAL BROWNFIELD LISTS

The records review did not reveal the presence of any Brownfield sites within approximately 0.5 miles of the subject property.

5.2.2 LOCAL LISTS OF LANDFILL/SOLID WASTE DISPOSAL SITES

Review of the Louisiana recycling directory, commercial waste tire haulers, report of the status of open dumps on Indian lands, open dump inventory, and Torres Martinez reservation illegal dump site locations did not reveal the presence of any landfill/solid waste disposal sites within a 0.5-mile radius of the subject property.

5.2.3 LOCAL LISTS OF HAZARDOUS WASTE/CONTAMINATED SITES

A review of the DEL SHWS list, as provided by EDR, and dated 04/08/2021 has revealed that there is one (1) DEL SHWS site within approximately one (1) mile of the subject property.

Superior Tie & Timber Co. located at 14800 Highway 1, Vivian, LA 71082 is listed on the DEL SHWS database. Superior Tie & Timber is currently registered as an Archived superfund site by the EPA and does not require any clean up action or further investigation at this time. Both the EPA and LDEQ have assigned the site a No Further Action (NFA) designation. Superior Tie & Timber Co. is located 0.572 miles south of the subject property. Given the NFA status, no impacts to the subject property are expected.

5.2.4 LOCAL LAND RECORDS

The records review did not reveal the presence of any CERCLA lien information on the subject property.

5.2.5 RECORDS OF EMERGENCY RELEASE REPORTS

Review of the hazardous materials information reporting system did not reveal the presence of any emergency release reports on the subject property.

5.2.6 OTHER ASCERTAINABLE RECORDS

A review of the Underground Injection Wells Listing (UIC), as provided by EDR, and dated 02/02/2021 has revealed that there is one (1) UIC site within the subject property.

Exxon SWD #1, Serial # 974422 operated by Nathan Hale Oil Co. located on the subject property in Section 5, Township 21 North, Range 15 West, Caddo Parish is listed in the UIC database. This well is listed as an active injection well that produced salt water. It was permitted in 2013. The measured depth is 1,320 feet. According to the latest inspection report, this well is in compliance and passed inspection. Given the achieved compliance, no impacts to the subject property are expected.

5.2.7 EDR EXCLUSIVE RECORDS

The records review did not reveal the presence of any manufactured gas plants within a 1.0-mile radius of the subject property. Additionally, the records review did not reveal the presence of any historic gas stations or historic dry cleaners within a 0.125-mile radius of the subject property.

5.2.8 EXCLUSIVE RECOVERED GOVERNMENT ARCHIVES

Review of the recovered government archive state hazardous waste facilities list, solid waste facilities list, and leaking underground storage tank list did not reveal the presence of any facilities on the subject property.

5.3 PHYSICAL SETTING SOURCES

A review of the U.S.G.S. 1998 Vivian South, Louisiana Quadrangle Maps covering the subject property revealed that the property is gently sloping with an elevation ranging from of approximately 200 to 330 feet above sea level. The general topographic gradient of the property is south in the eastern portion of the subject property and west in the western portion of the site. Drainage from the property is directed generally south in the eastern portion of the site towards Tiger Branch. The western portion of the property drains west-southwest towards Harold Creek. Onsite drainage can be considered well drained across most of the tract. Surface topography may be indicative of the direction of groundwater flow. Therefore, it is assumed that groundwater also flows south in the eastern portion of the property and west-southwest in the western portion of the site. The depth to groundwater is about 42 to 60 inches across most of the site.

The geology of the general area consists of Tertiary and Cretaceous marine sediments underlying most of this area. The water wells in the area are tapped from the Mississippi embayment aquifer system Wilcox Aquifer. The depth of these wells range from 127 to 225 feet. Drinking water is supplied to the property by the Vivian Water System. The source of their water is surface water intake from James Bayou Caddo Lake.

As evidenced by the USDA Custom Soil Resource Report for Caddo Parish, Louisiana, the soils within the limits of the subject property consist of Bernaldo fine sandy loam, 0 to 3 percent slopes

(BaB), Bowie fine sandy loam, 1 to 5 percent slopes (BoC), Briley loamy fine sand, 1 to 5 percent slopes (BrC), Dubach fine sandy loam, 1 to 5 percent slopes (DuC). Eastwood fine sandy loam, 1 to 5 percent slopes (EaC), Guyton-lulus complex, 0 to 1 percent slopes, frequently flooded (GYA), Keithville very fine sandy loam, 1 to 5 percent slopes (KeC), Kirvin fine sandy loam, 5 to 15 percent slopes (KiD), Metcalf-Timpson complex, 0 to 2 percent slopes (MEA), Sacul fine sandy loam, 1 to 5 percent slopes (SaC), Sailes fine sandy loam, 1 to 5 percent slopes (SeC), Sailes fine sandy loam, 5 to 12 percent slopes (SeE), and Wrightsville-Timpson complex, 0 to 1 percent slopes (WTA). Each of these soils is classified as not hydric (0%) by the USDA NRCS except for BaB which is classified as 1 to 32 percent hydric and GYA and WTA which are classified as 33 to 65 percent hydric.

A review of the Federal Emergency Management Agency's National Flood Insurance Program, Caddo Parish Unincorporated Areas Flood Insurance Rate Map Panel 22017C0200H dated 5/19/2014 was conducted. This review confirmed that most of the subject property is in Zone X, an area of minimal flood hazard. However, 37.80 acres of the subject property along a drainage in the eastern portion of the site is located within Zone A, an area with a one percent annual chance flood hazard. A copy of the FEMA flood map is included in the appendices of this report.

5.4 <u>HISTORICAL USE INFORMATION ON THE PROPERTY</u>

Reasonably ascertainable records for the subject property extended back to approximately 1949. Data failure occurred prior to that date and during the 1960s. However, the research did not identify any significant data gaps during the completion of this Phase I ESA. Historical land use review of the subject property was provided by historic aerial photography reviewed and interviews with those knowledgeable of the property. Aerial photography indicates the subject property was utilized for agriculture, silviculture, rural residential, cemetery and oil/gas exploration purposes from 1949 until present day. The current land use is vacant industrial property.

Dating back to 1949, the property was in trees and open fields and most likely utilized for both agriculture and silviculture purposes as well as rural residential. Interior roads can be seen laid out through the central portion of the site. Louisiana Highway 170 is

visible along the eastern boundary. The Superior Oil Refinery is observed to the southwest of the subject property. Surrounding properties are mostly forested with some open fields. In a 1957 aerial photograph, the property appears with scattered trees and a few open fields. In a 1970 aerial, the southeastern portion of the property appears to be in oil field use while the rest of the property remains in agriculture and silviculture. No changes occurred on the property on the 1975 aerial except for a timber harvest on the eastern portion of the subject property. In a 1985 aerial photograph, the subject property appears much the same as it did on the 1975 aerial. Superior Tie & Timber can be seen on the former location of the Superior Oil Refinery to the southwest. A 1989 aerial shows another timber harvest in the central portion of the subject property. Roy "Hoppy" Hopkins Drive is first visible on the 1998 aerial photograph and enters the property from the west before terminating in the central portion of the site. Allen's Electric Motor Services was constructed on the adjacent property to the west on the 2004 imagery. In a 2007 aerial photograph, Roy "Hoppy" Hopkins Drive was extended east through the central portion of the property to connect with Louisiana Highway 170. In addition, a square lot was cleared for future industrial development. No changes occurred on the 2010 imagery. An oil/gas well was constructed on the adjoining property to the south on the 2013 imagery. In a 2017 aerial, more land within the central portion of the subject property was cleared for development. Based on our investigations, no other known land use has been associated with the subject property. Currently, there are no structures located on the site.

Review of historical topo maps was also conducted. The 1998 topo map shows forestland interspersed with a few open fields on the subject property. The 1998 topo map also shows interior roads laid out within the central, eastern, and western portions of the subject property. Features identified within the subject property on the 1998 topo map include a drill hole in the southwestern portion of the property, Hancock Cemetery in the central portion of the property, and an oil field in the southeastern portion of the property. Surrounding properties are mostly forested. The Kansas City Southern railroad is depicted on the west property boundary along Louisiana Highway 1. Superior is noted to the southwest and Vivian to the northwest. The records and historical photographs (Years 1949, 1957, 1970, 1975, 1985, 1989, 1998, 2004, 2007, 2010,

2013 and 2017) reviewed did not reveal any other known land use activities on the subject property.

5.5 <u>HISTORICAL USE INFORMATION ON ADJOINING PROPERTIES</u>

Through time, the general land use of the properties adjoining the subject property has been dedicated to undeveloped forestland, single family residential, road right-of-way, and oil field.

Caddo Parish public records show the adjacent properties are:

- North Chevron U.S.A. Inc.
- North Doylene Moore
- North Michael Raymond Sloss 12.5% et al
- North BW&C Equipment Co. Inc. ½ et al
- North Parker Family Interests, LLC
- North The One Foundation
- North Red Oak Properties, LLC
- North LA Highway 170
- North Sarah Virginia Barlow
- North James Gregory Lacaze & Lorrie Ann Lewing Lacaze & Travis L. Freeman
- North Munis K. Woolbert, Jr.
- East Shelly T. Hortman and Scott A. Hortman ½ et al
- South Mount Gilead Road
- South John A. Caldwell, et al
- South Karen Lee Bonner Moore
- South Andrew Pauland Wells
- South Nathan and Becky Joyce Jetton Hale
- South Texaco, Inc.
- South Iames S. Hubbard
- West Allen's Electric Motor Service, Inc.
- West Stephen Randall Wilson, Jr.
- West Billie Platt and Gale Carr ½ et al
- West KCS railroad

Allen's Electric Motor Service, Inc. on the adjoining property to the west occupies an approximate 40,000 square foot industrial building that was built around 2002. It services the oil field market in northwestern Louisiana.

6.0 SITE RECONNAISSANCE

6.1 <u>METHODOLOGY AND LIMITING CONDITIONS</u>

Given the nature of the property, systematic transect lines were not employed in the site reconnaissance methodology. mapping system was employed whereby the visual and/or physical features of the property and adjoining properties were mapped on a property site map utilizing the Global Positioning System (GPS) waypoints. Data point locations were established using a systematic approach based upon observations of any structures, roads or other improvements that were encountered in the field. Prior to the site visit, aerial photography was reviewed to identify structures and potential areas of concern (disturbed areas or other features) and those areas were physically inspected along with other accessible areas. These data point locations are identified utilizing the GPS and their location to the property. In addition, representative photographs were taken at each data point location. Limitations such as dense vegetation were encountered on portions of the subject property during the site reconnaissance. As a result, data points and site photographs were not obtained in these areas. No additional limitations were imposed during site reconnaissance by physical obstructions such as adjacent buildings, bodies of water, asphalt, or other paved areas, or other physical constraints such as snow or rain.

6.2 **GENERAL SITE SETTING**

As discussed, the preponderance of the subject property can best be currently described as vacant industrial property utilized for silviculture purposes. The current land use of the property is a developing industrial park. The Caddo Ward II Industrial Park is located within the northwest corner of Louisiana in proximity to the states of Texas to the west and Arkansas to the north. This "Gateway Region" has a unique location close to two east-west interstate highways (I-20 and I-30), a north-south interstate (I-49), and a north-south rail service (KCS), providing easy access to millions of potential customers. Currently, there are no standing structures located on the site.

6.3 INTERIOR AND EXTERIOR OBSERVATIONS

6.3.1 HAZARDOUS SUBSTANCES AND PETROLEUM PRODUCTS IN CONNECTION WITH IDENTIFIED USES

No indication of any hazardous substances or petroleum products, including storage, handling and disposal were found on the subject property during the site reconnaissance other than the oil field wells previously mentioned.

6.3.2 STORAGE TANKS

The site reconnaissance did not reveal the presence of any storage tanks on the property other than one aboveground storage tank, presumably to hold water, located on its side on the far west side of the site. In addition, the Nathan Hale Oil Company Exxon Lease Tank Battery is located within the southeast corner of the site.

6.3.3 ODORS

The site reconnaissance did not reveal the presence of any strong, pungent, or noxious odors on the subject property.

6.3.4 POOLS OF LIQUID

No pools or sumps containing liquids likely to be hazardous substances or petroleum products were observed during the site reconnaissance.

6.3.5 <u>DRUMS</u>

The site reconnaissance did not reveal the presence of any drums on the property.

6.3.6 <u>HAZARDOUS SUBSTANCES AND PETROLEUM PRODUCTS</u> <u>CONTAINERS</u>

The site reconnaissance did not reveal the presence of any hazardous substances or petroleum products containers on the property.

6.3.7 UNIDENTIFIED SUBSTANCE CONTAINERS

The site reconnaissance did not reveal the presence of any unidentified substance containers on the property.

6.3.8 PCBS

While overhead electrical lines are present along Roy "Hoppy Hopkins Drive, no indications or presence of PCBs were noted on the subject property. Pole mounted transformers associated with the electrical lines were visually inspected and all appear to be in normal operating condition with no signs of leakage.

6.3.9 HEATING/COOLING

Currently, there are no standing structures located on the site. Therefore, the site reconnaissance did not reveal the presence of any heating/cooling components on the property.

6.3.10 STAINS OR CORROSION

The site reconnaissance did not reveal the presence of any stains or corrosion on the subject property.

6.3.11 DRAINS AND SUMPS

The site reconnaissance did not reveal the presence of any drains or sumps on the subject property.

6.3.12 PITS, PONDS, OR LAGOONS

The site reconnaissance did not reveal the presence of any pits, ponds, or lagoons on the subject property.

6.3.13 STAINED SOIL OR PAVEMENT

The site reconnaissance did not reveal the presence of any stained soil or pavement on the subject property other than one area of stained soil located near Nathan Hale Oil Company Humble D-1 active-producing oil well located in the southeastern portion of the site. The stained soil is a recognized environmental condition.

6.3.14 STRESSED VEGETATION

The site reconnaissance did not reveal the presence of any stressed vegetation on the subject property.

6.3.15 SOLID WASTE

The site reconnaissance did not reveal the presence of any solid waste disposal sites, garbage dumps, or trash dumps on the subject property other than one pile of debris on the far west side of the site, just north of the electrical business. It appears to be sheet metal siding/roofing left over from when they built the adjacent building (Allen's Electric Motor Services, Inc.). Additionally, the site reconnaissance did not reveal the presence of any unnatural fill on the subject property. General refuse was observed along roadways.

6.3.16 WASTEWATER

The site reconnaissance did not reveal the presence of any wastewater or other liquids (except for storm water) on the subject property. Sanitary sewer service is provided to the industrial park through an 8-inch sewer main with a lift station.

6.3.17 WELLS

Review of the EDR DataMap™ Well Search report revealed the presence of nine (9) federal water wells, thirty-nine (39) state water wells, and 1,804 state oil/gas wells located within one (1) mile of the subject property. Of these, approximately forty-nine (49) state oil/gas wells are located within the boundaries of the subject property including one (1) active injection well Exxon SWD #1, Serial # 974422 operated by Nathan Hale Oil Co. For more information on these wells, please see the well information found in the EDR report located in the appendices to this report.

6.3.18 SEPTIC SYSTEMS

The site reconnaissance did not reveal the presence of any onsite septic system on the subject property.

7.1 <u>INTERVIEWS WITH OWNER, SITE MANAGER, AND OCCUPANTS</u>

Justyn Dixon, President of North Louisiana Economic Partnership, completed the user questionnaire on July 29, 2021. Mr. Dixon was not aware of any environmental cleanup liens or activity and land use limitations filed or recorded against the subject property. According to Mr. Dixon, there is no zoning at the site. However, the industrial park is intended for industrial manufacturing and distribution. There are industrial park covenants that indicate height restrictions (45 ft.) and minimum setbacks. According to Mr. Dixon, this park is owned by two public entities - Ward II Industrial Development Corporation and the Caddo Parish Commission. Neither property owner is engaged in business that provides specialized knowledge of chemicals and processes used by neighboring parcels. Furthermore, Mr. Dixon was not aware of any chemical releases, environmental cleanups, or contamination present at the property. Mr. Dixon stated that recent past owners have been Lakeway Development, Barrow Health and Texaco. Mr. Dixon stated that the purchase price is commensurate with fair market value of the property. The purpose of this industrial park is to generate jobs within the rural community. Any change in the purchase price would be intended to secure well paid jobs, not because of a known contaminant. The reason for the Phase I ESA is to utilize this information to help market Ward II Industrial Park as a viable location for manufacturers and distributors. The type of property transaction is sale. Mr. Dixon identified the following parties who will rely on the Phase I report: Ward II Industrial Development Corporation, Caddo Parish Commission, and North Louisiana Economic Partnership. James LaCaze, President of Ward II Industrial Development Corporation (318-470-8791) was listed as the site contact. Mr. Dixon was aware of a Phase I ESA completed in December 2010 by Alliance Inc.

7.2 INTERVIEWS WITH LOCAL GOVERNMENT OFFICIALS

Interagency reviews were petitioned of the following governing agencies:

7.2.1 The local fire department was not contacted regarding any known recognized environmental conditions or emergency

responses regarding the subject property. All public information requests are submitted to the Caddo Parish Communications manager. Please see response below in Section 7.2.3.

- 7.2.2 The Louisiana Department of Health (ldh.la.gov) website was accessed on July 29, 2021, regarding the drinking water supplied to the subject property. According to the 2020 Consumer Confidence Report for the Vivian Water System (PWS# LA1017037), the drinking water supplied to the property from the municipal system meets or exceeds all Federal and State drinking water standards.
- 7.2.3 The Communications Manager for Caddo Parish, Krystle Beauchamp, (318-226-6900) was contacted via telephone on August 23, 2021, regarding any known recognized environmental conditions or emergency responses regarding the subject property. Headwaters, Inc. left a voicemail for Ms. Beauchamp and followed up with an email Public Information Request. To date, Ms. Beauchamp has not returned our phone call or email.

8.0 FINDINGS, OPINIONS AND CONCLUSIONS

Headwaters, Inc. has performed a Phase I Environmental Site Assessment in conformance with the scope and limitations of ASTM Practice E 1527 on the Ward II Industrial Park site. Any exceptions to or deletions from this practice are described in Section 2.0 of this report. This assessment has revealed no evidence of recognized environmental conditions relating to the property except for the following.

Headwaters, Inc. retained Environmental Data Resources, Inc. (EDR) to provide the EDR Area/Corridor Report, which is an environmental database search of local, state, tribal and federal agency information. The search was performed to the minimum search distance required by ASTM E 1527 standards. The information was compiled by EDR and is documented in a report dated July 23, 2021 located in the appendices to this report.

The records review conducted on the property by EDR did not reveal the presence of any recognized environmental conditions that would point towards the likely presence of contamination on the subject property. The subject property was listed in one (1) of the databases searched by EDR.

A review of the Underground Injection Wells Listing (UIC), as provided by EDR, and dated 02/02/2021 has revealed that there is one (1) UIC site within the subject property.

1. Exxon SWD #1, Serial # 974422 operated by Nathan Hale Oil Co. located on the subject property in Section 5, Township 21 North, Range 15 West, Caddo Parish is listed in the UIC database. This well is listed as an active injection well that produced salt water. It was permitted in 2013. The measured depth is 1,320 feet. According to the latest inspection report, this well is in compliance and passed inspection. Given the achieved compliance, no impacts to the subject property are expected.

Furthermore, one (1) surrounding site was identified within multiple databases in the search radius around the subject property.

A review of the CORRACTS list, as provided by EDR, and dated 03/22/2021 has revealed that there is one (1) CORRACTS site within approximately one (1) mile of the subject property.

A review of the DEL SHWS list, as provided by EDR, and dated 04/08/2021 has revealed that there is one (1) DEL SHWS site within approximately one (1) mile of the subject property.

1. Superior Tie & Timber Co. also known as Trans-Serve Inc. located at 14800 Highway 1, Vivian, LA 71082 is listed on the Deleted Potential & Confirmed Hazardous Waste/Contaminated Sites (DEL SHWS), National Pollutant Discharge Elimination System (NPDES), LDEQ UST and Remediation Division (REM), Superfund Enterprise Management System Archive (SEMS-Archive), Corrective Action Report (CORRACTS), RCRA-Treatment, Storage and Disposal (TSDF) and RCRA-Large Quantity Generators (LQG) databases. This company engaged primarily in the business of manufacturing wooden railroad ties. Operations commenced in 1980 on the former site of the Superior Oil Refinery. The facility was originally classified as a TSD with creosote wood preservation followed by wastewater treatment via aeration basin and transfer to evaporation ponds. The facility is a RCRA generator (LAD 980622054) listed as a Class I LQG. The facility received closure permit LAD980622054-CP1 for Evaporation Pond 1 in 1985. The facility currently has a town permit #91187-2 for its wastewater discharge into the Vivian wastewater treatment system. During a June 2000 site inspection, the facility appeared to discharge storm water runoff under NPDES LAR00A11S. A 45,000-gallon capacity underground storage tank (UST) used to store creosote fuel/oil mix was closed in 1992 under LDEQ UST Division. EPA performed a preliminary assessment of this site in 1988-1989. According to the report, the facility was an active creosote wood treatment plant that did not store or generate hazardous waste. The facility's wastewater was discharged into the Vivian wastewater treatment system. Evaporation pond 1 was used for wastewater treatment but it was clean closed under DEQ-HWD in 1986. Soil and groundwater sampling conducted by the EPA showed no contamination migration on the site. Based on the results of the preliminary assessment, the EPA assigned the site a No Further Action Planned (NFRAP) designation in 1989. In June 2000, LDEQ-RSD conducted a follow-up inspection and, after examining all permit information, made a complete tour of the facility noting no serious environmental problems. LDEQ-OEC also conducted an inspection of the facility in June 2000 and found two violations which were corrected at the time of the inspection. As a result, it was recommended that the LDEQ-RSD take No Further Action (NFA) regarding the site. Superior Tie & Timber is currently

registered as an Archived superfund site by the EPA and does not require any clean up action or further investigation at this time. Superior Tie and Timber is located 0.572 miles south of the subject property. Given the NFA designation, no impacts to the subject property are anticipated.

The site reconnaissance activities conducted on the property by Headwaters, Inc. revealed the presence of recognized environmental **conditions** that would point towards the likely presence of contamination on the subject property. During the site investigation conducted on July 26, 27 and 28, 2021, Headwaters, Inc. noted no evidence of hazardous substances but did reveal petroleum products located within the subject property. Specifically, stained soil in the vicinity of an oil well operated by Nathan Hale Oil Company. The soil staining was observed near Humble D-1 Serial No. 113147 which is an active-producing oil well. This well was permitted in 1965 and completed in 1966. The well passed inspection in 2014 and 2020. The soil staining appears to be coming from a flow line leak. It is the recommendations of this Phase I ESA that the soil staining be excavated and properly disposed of offsite. In addition, consideration should be given to a limited Phase II ESA in this area including soil testing and/or groundwater monitoring to determine the presence or absence of the identified REC.

Five (5) **potential business environmental risks** were identified. These potential business environmental risks could have an impact on the business associated with the planned use of the property.

- 1. The EDR DataMap™ Well Search Report revealed the presence of approximately forty-nine (49) state oil/gas wells located within the boundaries of the subject property. The location and/or presence of these oil/gas wells should be considered during any construction/redevelopment activities.
- 2. Review of the 1998 Vivian South, LA Quadrangle map revealed the presence of Hancock Cemetery located within the boundaries of the subject property. The location and/or presence of this cemetery should be considered during any construction/redevelopment activities.
- 3. The National Wetlands Inventory (NWI) revealed the presence of potential riverine streams within the boundaries of the subject property. Given this, a U.S. Army Corps of Engineers (USACE) Section 404 wetlands permit authorization may be required for the

proposed construction project and further coordination with the USACE Vicksburg District Regulatory Program may be required. A copy of the NWI map is included in the appendices of this report.

- 4. A review of the Federal Emergency Management Agency's National Flood Insurance Program, Caddo Parish Unincorporated Areas Flood Insurance Rate Map Panel 22017C0200H dated 5/19/2014 was conducted. This review confirmed that most of the subject property is in Zone X, an area of minimal flood hazard. However, 37.80 acres of the subject property along a drainage in the eastern portion of the site is located within Zone A, an area with a one percent annual chance flood hazard. A copy of the FEMA flood map is included in the appendices of this report.
- 5. A review of the United States Department of the Interior Fish and Wildlife Service Louisiana Ecological Services Field Office List of threatened and endangered species that may occur in the proposed project location or may be affected by the proposed project revealed the presence of four (4) threatened, endangered, or candidate species on this species list. These include the Northern Long-eared Bat (*Myotis septentrionalis*), Red-cockaded Woodpecker (*Picoides borealis*), Monarch Butterfly (*Danaus plexippus*) and *Geocarpon minimum*. Given this, further coordination with the Louisiana Ecological Services Field Office may be required.

Analysis of historical records, historical uses, federal, state, local and tribal government records, physical setting information and user specialized knowledge by Headwaters, Inc. did not reveal the presence of any vapor encroachment conditions on the subject property. The Federal EPA Radon Zone for Caddo Parish is Zone 3. Counties in Radon Zone 3 have a predicted average indoor radon screening level less than 2 picocuries per liter. EPA recommends homeowners take steps to reduce radon levels when homes have radon levels of 4 picocuries per liter or more. Therefore, no further actions are recommended.

The site reconnaissance and records review did not reveal the presence of any recognized environmental conditions on the property that would negatively affect utilization of the subject property for use as commercial property. The information gathered during the site reconnaissance and records review did not present any significant data gaps that may affect our ability as the environmental professional to identify recognized environmental conditions relating to the subject property. Headwaters, Inc. was not provided with and/or has no knowledge of any prior

environmental assessment reports conducted on the subject property other than a Phase I ESA of the Ward II Industrial Park Caddo Parish, Louisiana prepared for Ward II Industrial Development Corporation by Alliance Incorporated in December 2010. This assessment along with the onsite investigation revealed that there were no recognized environmental conditions in connection with the site. Therefore, no further assessment was required.

Based upon the findings of all aspects of the site assessment and records review conducted in accordance with procedures established by ASTM International, ASTM Designation E 1527-13, "Standard Practice for Environmental Site Assessments: Phase I Environmental Site Assessment Process", no further actions other than what has previously been stated are recommended.

9.0 ADDITIONAL SERVICES

9.1 <u>ASBESTOS-CONTAINING BUILDING MATERIALS AND LEAD-BASED PAINT</u>

Neither an asbestos survey nor lead based paint inspection was conducted as a component of the Phase I ESA process. Since there are no standing structures currently located on the site, it is not suspected that the subject property contains Asbestos Containing Materials (ACMs) or lead based paint.

9.2 RADON

The Federal EPA Radon Zone for Caddo Parish is Zone 3. Counties in Radon Zone 3 have a predicted average indoor radon screening level less than 2 picocuries per liter. EPA recommends homeowners take steps to reduce radon levels when homes have radon levels of 4 picocuries per liter or more. Given this, no impacts to the subject property from radon is expected.

9.3 **LEAD IN DRINKING WATER**

According to the 2020 Consumer Confidence Report for the Vivian Water System (PWS# LA1017037), the detected amount of lead for 2017-2019 was 3 parts per billion (ppb). The Maximum Containment Level (MCL) or the highest level of a contaminant that is allowed in drinking water is 15 ppb for lead. Therefore, the drinking water supplied to the property from the municipal system meets Federal drinking water standards for lead. The 2020 Consumer Confidence Report for the Vivian Water System (PWS# LA1017037) is included in the appendices to the report.

9.4 MOLD

Currently, there are no structures located on the site. Therefore, the site reconnaissance did not reveal the presence of any moisture intrusions and/or mold growth.

9.5 WETLANDS

The National Wetlands Inventory (NWI) revealed the presence of potential riverine streams within the boundaries of the subject property. Given this, a U.S. Army Corps of Engineers (USACE) Section 404 wetlands permit authorization may be required for the

proposed construction project and further coordination with the USACE Vicksburg District Regulatory Program may be required. A copy of the NWI map is included in the appendices of this report.

9.6 **ENDANGERED SPECIES**

A review of the United States Department of the Interior Fish and Wildlife Service Louisiana Ecological Services Field Office List of threatened and endangered species that may occur in the proposed project location or may be affected by the proposed project revealed the presence of four (4) threatened, endangered, or candidate species on this species list. These include the Northern Long-eared Bat (Myotis septentrionalis), Red-cockaded Woodpecker (Picoides borealis), Monarch Butterfly (Danaus plexippus) and Geocarpon minimum. Given this, further coordination with the Louisiana Ecological Services Field Office may be required.

10.0 REFERENCES

American Society of Testing and Materials (ASTM). 2013. *Standard Practice for Environmental Site Assessments: Phase I Environmental Site Assessment Process*. Designation E 1527-13. ASTM International, West Conshohocken, PA.

Environmental Data Resources, Inc. (EDR) – The EDR Area/Corridor Report, The EDR Aerial Photo Decade Package, and Certified Sanborn® Map Report, edrnet.com, dated July 23, 2021.

Environmental Protection Agency (EPA). Accessed 2021. Database identifies Resource Conservation and Recovery Act (RCRA) Treatment, Storage, and Disposal (TSD) facilities and RCRA generators.

Federal Emergency Management Agency (FEMA). Accessed: September 29, 2021. National Flood Insurance Program, Flood Insurance Rate Map. (http://www.msc.fema.gov).

Geospatial Data Gateway. Accessed 2021. Aerial Photography, USGS Quadrangle Maps, and other GIS information. (https://gdg.sc.egov.usda.gov).

Louisiana Department of Environmental Quality (LDEQ). Accessed 2021. Database identifies state uncontrolled sites (CERCLA), leaking underground storage tanks (LUSTs), registered underground storage tanks (USTs), municipal solid waste facilities, and state permitted water wells.

Louisiana Department of Health, (https://ldh.la.gov) website. Accessed: July 29, 2021. Consumer Confidence Report.

United States Department of Agriculture (USDA), Natural Resource Conservation Service (NRCS). Web Soil Survey – Custom Soil Resource Report, websoilsurvey.nrcs.usda.gov, Accessed: September 28, 2021.

11.0 SIGNATURES OF ENVIRONMENTAL PROFESSIONALS

SIGNATURE(S) OF ENVIRONMENTAL PROFESSIONAL(S)

I declare that, to the best of my knowledge, I meet the definition of an Environmental Professional (EP) as set forth in 40 CFR §312.10.

I have the specific qualifications based on education, training and experience necessary to exercise professional judgment to develop opinions and conclusions regarding conditions relative to a property of the nature, history, and setting of the subject property. I have developed and performed all the appropriate inquires in conformance with ASTM E 1527-13 Standard Practice for Environmental Site Assessments.

Walt Dinkelacker

President

Headwaters, Inc.

P. O. Box 2836

Ridgeland, MS 39158-2836

(601) 634-0097

Clay Cromwell

Vice President

Headwaters, Inc.

P. O. Box 2836

Ridgeland, MS 39158-2836

(601) 634-0097

12.0 QUALIFICATIONS OF ENVIRONMENTAL PROFESSIONALS



Scope of Services and Statement of Qualifications

INTRODUCTION

Company Information

Headwaters, Inc. is a broad-based natural resources management and consulting firm, headquartered in Ridgeland, Mississippi, with a field office located in Tupelo, Mississippi. Our company has, for 28 years, maintained a multifaceted natural resources management focus dealing primarily with issues related to environmental management, regulatory compliance, Phase I Environmental Site Assessments, forest resources, wildlife and fisheries management, and conservation easements. The Headwaters professional staff has compiled well over 100 years of experience in natural resources management, development, compliance, and permitting. Our staff is highly qualified with extensive experience and training which enables us to offer a wide range of dependable services with confidence. Headwaters has served, and currently serves, as the principal environmental consulting firm for a broad spectrum of client sectors that include various branches of State and Federal government agencies, Fortune 500 oil and gas companies, Fortune 500 electrical generation companies, and one of the largest rail way transportation companies in the southern United States. Our unique approach to completing all facets of environmental assessments, audits, and permitting needs is based upon our years of experience as natural resources managers. This has led Headwaters to be one of the premier natural resources consulting firms in the southern United States. Headwaters enjoys an exceptional reputation with the State and Federal resource agencies which has developed through years of providing thorough and dependable environmental documentation. The Headwaters philosophy to approaching the environmental process is based primarily upon taking a positive approach to finding solutions that address project needs and minimize project impacts. This positive approach to the regulatory process has insured a long-term pattern of success for both Headwaters and most importantly, our client base.

Headwaters began its operations in Vicksburg, Mississippi, in March 1989. Since that time, the company has enjoyed steady growth and moved into its current corporate office facilities in July 2013. Following our role as the principal environmental consultant for Toyota Motors Manufacturing and their Mississippi auto production facility, Headwaters established a branch office in Tupelo, Mississippi. Serving as consultants for major economic development projects in the southeastern United States, our Tupelo office provides assistance in managing our niche market with respect to economic development regulatory needs. With our corporate facility in Ridgeland, each office allows us to provide cost effective personnel and logistical support throughout Mississippi.



USACE Wetland Delineations

The staff of Headwaters, Inc. is well versed in conducting wetland and stream field delineations within ecoregions throughout the southeast, including Arkansas, Louisiana, Mississippi, and Texas. Our knowledge and experience are based on the U.S. Army Corps of Engineers (USACE) Wetlands Research Program Technical Report Y-87-1 (Corps of Engineers Wetlands Delineation Manual January 1987- Final Report) by Environmental Laboratory and the Waterways Experiment Station and the Regional Supplement Version 2.0 (November 2010 – Atlantic and Gulf Coastal Plain and May 2012 – Eastern Mountains and Piedmont). Continued research, training, and field experience within these ecoregions has led Headwaters to remain the premier environmental firm to conduct wetland and stream delineations, and regulatory coordination and management.

USACE Pre-Application Meetings

The Headwaters personnel are highly experienced in all phases of the wetland delineation and determination, and regulatory permitting processes across the southern United States. Understanding the USACE regulatory program and having the opportunity to work with each major USACE District in the southern United States has allowed us the opportunity to develop professional relationships with each USACE District Regulatory Branch. A major aspect of the Section 404 Wetland Permit process is being able to know and identify the permitting requirements and conditions for each USACE District. Pre-application meetings with the USACE and/or other regulatory agencies are important when verifying the scope of work, permitting types/timelines, supplemental studies, and mitigation components to any project. The evolution of regulatory policies and the interpretation differences between Districts makes pre-application meetings a key component in any project planning. The experienced staff of Headwaters will ensure that each facet of the project will be presented and understood by the regulatory agencies to develop a realistic time-line and budget relative to the regulatory requirements.

Phase I Environmental Site Assessments (ESAs)

The primary purpose for conducting a Phase I ESA is to determine if the real property (including improvements) being considered for purchase, refinance, foreclosure, or development is subject to "recognized environmental conditions" (RECs), particularly those described in the Comprehensive Environmental Response, Compensation and Liability Act (CERCLA) and the Clean Water Act (CWA), where applicable. The preparation of a Phase I ESA is intended to permit the purchaser to satisfy requirements that qualify for the "innocent landowner defense" to CERCLA liability, namely "all appropriate inquiry into the previous ownership and uses of the property consistent with good commercial or customary practice", as defined in 42 USC §9601(35)(B).

The Headwaters environmental professionals have completed numerous Phase I ESAs on both developed and undeveloped properties throughout the southern United States. Headwaters personnel perform all the Phase I ESAs in conformance with standards developed and published by the ASTM International as ASTM *Standard Practice for Environmental Site Assessments (Designation E 152-13)*. The Phase I ESAs completed by the Headwaters staff are conducted in accordance with the requirements of the Environmental Protection Agency (EPA's) "All Appropriate Inquiries" final rule as recorded in 70 CFR 66070, and the American Society for Testing and Materials (ASTM) Standard Practice for Environmental Site Assessments: Phase I Environmental Site Assessment Process, ASTM Standards E 1527-13.

Our experience working with Entergy has led to the development of a Transaction Screening Process and Phase I ESA process meeting the required standards as well as supplying Entergy personnel with the information necessary to make decisions.



Threatened and Endangered Species Surveys

Headwaters offers an experienced team of threatened and endangered species specialists and offers a complete range of threatened and endangered species surveys and management services to fulfill your regulatory requirements. During the initial project planning, the staff of Headwaters will review the U.S. Fish and Wildlife Service (USFWS) and the State Department of Wildlife Fisheries (DWF) database for threatened and endangered species, candidate species, and other notable species of concern in association with the project area. Review of critical habitat is also a vital part of the initial project planning and will be completed using the critical habitat mapper interface and GIS technology. Based upon these initial findings, consultation with the USFWS can be important during the initial project planning, routing studies, alternative analysis, etc. to understand permit options. Having the knowledge at this stage in the design process will reduce potential construction delays and cost.

USACE Section 404/Section 10 Permitting

Headwaters personnel are well experienced in the completion of the USACE Section 404/Section 10 Permitting process across all the USACE Districts encompassing the southern U.S. The USACE Section 404/Section 10 permitting is conducted following the completion of the wetlands delineation and subsequent reporting. Though each USACE District evaluates projects and has different specific rules they operate under, the Headwaters team has developed standardized evaluation processes to determine the need for and the type of permitting authorization that is required for each project. The Headwaters team is also well versed in the specifics of all the Regional Conditions included within each Section 404 Permit and has the proven knowledge needed to evaluate the project permitting requirements relative to those permit conditions.

USACE Section 408 Permitting

Under Section 408 of the Rivers and Harbors Act, the USACE Civil Works within each USACE District has the authority to review and permit any and all proposed actions that could potentially permanently or temporarily affect any USACE Civil Works projects. Within the southern U.S., the vast majority of the potentially affected Civil Works Projects include the major river systems and other tributaries levee systems/USACE navigation projects. For the most part, these levee systems were constructed by the USACE or under the auspices of the USACE Civil Works and are controlled and maintained by a local levee district.

The Headwaters personnel has extensive experience successfully completing Section 408 coordination, review, and permitting for numerous projects within the southern U.S. on all aspects of utility line crossings on affected USACE Civil Works Projects. The staff has substantial working knowledge of all aspects of the Section 408 Permitting requirements and an in-depth knowledge of the requirements and procedures included in the updated Engineer Circular (EC) 1165-2-216 and has a good working relationship with the USACE Levee Section staff in each of the affected USACE Districts.



DEQ Section 401 Water Quality Certifications

Upon the completion of the field wetland and stream delineation and review of the project design, a determination of the unavoidable wetland and stream impacts will be completed, which will provide guidance on the regulatory permitting requirements. In conjunction with a USACE Section 404 wetland permit, it may be that a Department of Environmental Quality (DEQ) Section 401 Water Quality Certification (WQC) is required. The Section 401 WQC is administered by the Water Quality Certification Branch of the DEQ to ensure that impacts to surface waters do not violate established water quality standards necessary for the health, safety, and welfare of the public and the environment. Section 401 of the Clean Water Act requires that:

- each State evaluate a proposed project relative to the water quality standards,
- the water quality criteria, established by the State, will not be violated during the course of the proposed project,
- the USACE provides the applicable State with a copy of the proposed project information for review and comment, and
- a USACE discharge permit cannot be issued for a project that does not meet State water quality criteria.

Desktop Ecological Surveys

Headwaters routinely completes desktop ecological surveys within the region for several clients and for differing projects. Once a location is identified, Headwaters staff utilizes the GIS data and mapping to clearly identify the project footprint and the surrounding pertinent areas to complete the desktop reviews. The desktop ecological reviews include an assessment of the most current aerial photography and topographic mapping, LiDAR data and historical aerial photography to develop the baseline data and evaluation. The desktop reviews also include an assessment of the USFWS Threatened and Endangered Species database, the pertinent State species of concern and any State listed species and a review of the historical and present habitat types. The review also includes an identification of the past and current land use activities and a determination of any State and/or regional watershed, habitat and species management plans along with any potential State or Federal lands that may be affected. The desktop review also includes a review of the available State Department of Environmental Quality database to determine the potential for any adverse environmental conditions present within the area. The assessment findings are documented in a preliminary environmental assessment reporting format and includes all the information and GIS mapping and data assimilated during the desktop survey, database reviews and file reviews affected the location.

Wildlife Protection Areas Special Use Permits

For activities within a Wildlife Management Area (WMA), National Forest, National Wildlife Refuge, or designated Scenic River, a Special Use Permit (SUP) typically is required. The SUP will remain separate from other State and Federal permit requirements that may also be pertinent for a specific project. Coordination will be completed directly with the Department of Wildlife and Fisheries for each respected State.



Storm Water Pollution Prevention Plan (SWPPP) Preparation

Headwaters personnel are extremely experienced in completing the Construction Notice of Intents (CNOI) and Storm Water Pollution Prevention Plans (SWPPP) required by states across the southern U.S. Though the states' overall storm water general permits are similar, each state has specific rules under which they operate and the Headwaters team is very familiar with each of them. Headwaters has developed a standardized evaluation process for each state to determine the need for and the type of permitting authorization requirements that are applicable for each individual project. Our team understands that storm water plans vary from project to project depending on the size of the area to be disturbed and the specific areas to be impacted (e.g., stream channels, wetlands) and are to be site specific.

Environmental Compliance Inspections

Headwaters personnel are well experienced in storm water permitting requirements, and the associated environmental compliance/storm water inspections. To conduct quality inspections, it is extremely important that the qualified inspector understand Best Management Practices, and how and when they should be utilized. Inspections are to cover receiving streams, outfalls, erosion and sediment controls, ingress/egress to the project site, and SPCC requirements among other items.

Environmental Assessments (EAs)

The National Environmental Policy Act (NEPA) is utilized when there are any Federal agency authorizations, funding and, to some degree, regulatory authority. NEPA can also apply if there are certain permitting actions that require compliance on the part of the Federal permitting agency. NEPA was implemented to be utilized by Federal agencies as a decision-making tool that integrates into the decision-making process for environmental considerations. As a result, all Federal agency projects and/or actions require some form of NEPA documentation. The NEPA Environmental Assessment (EA) is the most commonly utilized process for evaluating projects and for decision making. It is utilized by all the Federal agencies and is consistent with the resource categories that are evaluated. However, most Federal agencies have developed their own formatting and assessment methodologies that cover the evaluation process. The NEPA EA process is predicated upon the assessment and evaluation of a preferred action in comparison to alternative actions that meet a specific project purpose and need and against the no-action alternative.

Environmental Impact Statements (EISs)

The NEPA Environmental Impact Statement (EIS) is typically utilized by the lead Federal agencies for projects that are larger in size and scope or that may have significant public interest. The EIS process utilizes relatively the same evaluation processes as the EA and typically includes the assessment of the same natural and human resource categories relative to adverse impacts. It is also based upon the assessment of different alternatives that meet the project purpose and need as well as the no-action alternative. The EIS process differs considerably from one lead Federal agency to the other but like the EA process it is utilized as a decision-making tool by the lead Federal agency.



National Park Service (NPS) Permits

The Headwaters personnel have extensive knowledge and experience in the coordination of the National Park Service (NPS) permitting requirements for projects that may affect NPS properties and/or facilities. In particular, the location of the NPS Natchez Trace Parkway can pose a significant issue for linear projects and Headwaters has successfully coordinated several permitting authorizations with the NPS personnel as it relates to linear crossings on the NPS park properties and particularly for utility line crossings.

The NPS permit process is an involved procedure and includes the completion of the National Environmental Policy Act (NEPA) Environmental Assessment (EA) or Categorical Exclusion process. In many cases, the NPS completes the NEPA compliance documentation internally. However, on some projects, the NPS has required the applicant to complete the NEPA process for the NPS review and issuance of the Finding of No Significant Impact (FONSI).

Hazard Tree Identification

The Headwaters staff includes both Professional Registered Foresters and Forestry Technicians who have extensive experience in completing the hazard and risk tree assessments on transmission line projects. The Headwaters personnel fully understand and have experience in completing the hazard and risk tree assessments utilizing various Vegetation Hazard and Risk Tree Assessment Guidelines and conduct the assessments throughout Mississippi and Louisiana on a routine basis.

Typically, Headwaters coordinates with the right-of-way agents and the surveyors to obtain the parcel mapping for the right-of-way purchases. From there, we coordinate with the clearing contractor relative to their progress so that the risk trees field assessments can be scheduled and completed in conjunction with their clearing activities. Once the risk trees are identified, Headwaters computes the tree volumes and values and develops the Timber Valuation Report by parcel utilizing the most current timber value information for the State and/or area in which the parcel is located. The Timber Valuation Report is transmitted to the Owner of the Right-of-Way to be utilized for reimbursement to the individual landowners. We have also developed a project spreadsheet that tracks the parcels that have been completed and submitted that is shared on a weekly basis with Right-of-Way Owner and the right-of-way agents.



United States Fish and Wildlife Services (USFWS)

Section 7 Consultation and Permitting

The USFWS Section 7 Consultation and Permitting is associated with actions of a Federal agency or under the auspices of the authorities of a Federal agency. The requirements are in place to ensure that all Federal agencies comply with The Endangered Species Act (ESA) and to ensure that all Federal actions will not jeopardize the existence of any listed species. Under Section 7, it is the requirement of the Federal agency to initiate consultation with the USFWS during the project planning phase and usually begins with informal consultation. If there is a determination that there are no likely affects, the consultation ends at that point. If there may be effects on a listed species or their habitats, then the Federal agency responsible for the action completes a biological assessment to assist in the determination of project effects on the species or habitats.

Headwaters personnel have substantial experience in all aspects of the Section 7 Consultation and permitting with the USFWS on large federally authorized or funded projects in the southeastern United States. We have coordinated the Section 7 consultation with the USFWS and the USACE, and have also completed the biological assessment documentation for large federally authorized and/or funded projects in Mississippi. In addition, Headwaters staff routinely completes the informal Section 7 consultation with the USFWS relative to the Section 404 Wetland Permit evaluation process with the USACE. Headwaters has also completed mitigation plan documentation for Section 7 consultation where the Federal action would adversely affect but not jeopardize the existence of the species and have coordinated the approval of the mitigation plan documentation with the USFWS. Headwaters is also currently completing the biological assessment documentation and the Section 7 consultation for a large flood control project in the Jackson, Mississippi Metropolitan Area.

Section 10 Consultation and Permitting

Section 10 of the Endangered Species Act (ESA) is in place to provide the USFWS with regulatory authority over any non-federal action that could adversely affect listed species or their habitats. Headwaters staff routinely completes the Section 10 consultation activities with both the USFWS and the National Marine Fisheries Service (NMFS) on projects that do not require another Federal agency permit authorization. Most of the USACE Section 404 permits require the informal Section 7 consultation and the Headwaters personnel have extensive experience with the consultation process and permitting process. In most cases, Incidental Take Permits are not required but the consultation with the USFWS takes place on projects that do not require Section 7 consultation to insure compliance with the ESA.

If a non-federal action could result in a potential take of a listed species, Section 10 provides the permitting authorization in the form of an Incidental Take Permit that the USFWS would issue. It also typically requires that a Habitat Conservation Plan (HCP) is provided as a part of the Incidental Take Permit application. The HCP includes documentation of the minimization and/or mitigation of the proposed action on the species and more particularly on the species habitat. Headwaters has significant experience in both the coordination of the Incidental Take Permit authorization and the development of the HCP for project specific affects.



General Mapping/GIS

Headwaters experienced GIS staff routinely creates and displays GIS and mapping data for a wide range of projects. Headwaters staff utilizes industry-standard GIS data management and mapping platforms to provide accurate and project-specific mapping and geographic data management. Headwaters utilizes field-captured data, aerial imagery, topographic quadrangle maps, and other pertinent GIS data to create maps and exhibits to support all permit applications. Headwaters staff routinely produces mapping deliverables in a wide range of digital formats, as well as presentation-grade map exhibits.

Drone Analysis

Unmanned aerial vehicles (UAVs) or drones are increasingly being utilized in a variety of applications such as Li-DAR mapping, habitat analyses, and construction monitoring. We currently employ Part 107 licensed UAV pilots for the purpose of utilizing drone applications as needed.



Experience

Headwaters has had the pleasure and opportunity to assist the State of Mississippi and local economic developers in serving as the principle environmental consultants for substantial projects throughout the state. Notable projects include Nissan, Toyota, SeverCorr, Yokohama Tire Corporation, and Continental Tire.

As the lead environmental consultant for Kansas City Southern Railway Company, Headwaters has conducted environmental assessments and provided permitting services throughout the States of Mississippi, Louisiana, Texas, and Oklahoma in the previous three (3) years.

While we have completed countless Threatened and Endangered Species Assessments across the southeast and in all areas of Mississippi, the most notable T/E project would be the Biological Assessment (BA) completed for the Mississippi Department of Environmental Quality (MDEQ) and the U.S. Fish and Wildlife Service (USFWS) associated with the Hurricane Katrina Infrastructure funding along the Mississippi Gulf Coast.

Other areas of expertise include numerous projects completed under the auspices of the National Environmental Protection Act (NEPA). During the previous five (5) years, we have completed NEPA documents that have resulted in a Finding of No Significant Impact (FONSI) for a number of different agencies including the Federal Highway Administration, the Economic Development Administration, the Tennessee Valley Authority, the Department of Housing and Urban Development, the Department of Veterans Affairs, the U.S. Department of Agriculture, the U.S. Forestry Service, the U.S. Army Corps of Engineers, the Federal Railroad Administration, and the U.S. Fish and Wildlife Service. While each agency has minor differences in their own respective environmental review process, the experience gained by the Headwaters staff during the successful completion of projects with each of these agencies has proved to be invaluable.

The experience gained by the Headwaters staff has led to excellent working relationships with USACE Districts spanning Vicksburg, Mobile, Nashville, New Orleans, Little Rock, Galveston, Ft. Worth, and Albuquerque Districts. The Headwaters staff is particularly knowledgeable of the permit process and has excelled in working with the Regulatory community in terms of providing quality information in the correct format, which results in quicker turnaround times during the permit and mitigation processes.

As a service oriented firm, Headwaters understands the importance of performing at a high level and delivering project results within the project schedule. With a fully staffed team of professionals, we have the ability to place a priority on high profile projects that have demanding schedules while not becoming distracted with ancillary tasks. While we have grown over the years, our internal growth has been directly linked to providing a high level of service to our client-base year after year. We, at Headwaters, have never advertised or placed a high emphasis on marketing. Our client base has steadily grown by "word of mouth" and our workload has proportionately grown by providing repeat services to the same client-base year after year. We measure our success by the success of our clients and, fortunately, we have been blessed with an outstanding client-base that continues to thrive.

As noted, Headwaters continues to serve as the principal environmental consultant for a broad sector of clients across the southeast. Our clients would attest to our performance on keeping the environmental and permitting endeavors on track in terms of meeting all of the environmental coordination and permitting requirements. Headwaters has made a long-term commitment to being a premier environmental consulting firm in terms of providing quality services to the public and private entities within the southeast. Simply put, we do not measure our success in numbers or locations; we measure our success by the success of our clients.



PERFORMANCE

In addition to our client commitments, it is also important to note our relationships with the State and Federal regulatory agencies are an integral part of the environmental compliance process. You will note that we have repeated this statement throughout this response. We can proudly state that no other environmental consulting firm located within the State of Mississippi has the reputation that the Headwaters team has with the regulatory agencies and has the track record that we have in completing projects. We value the trust that has been established between Headwaters and the regulatory agencies.

In addition to our relationships with these State and Federal regulatory agencies through the coordination processes, we also serve and have served as environmental consultants on projects directly for some of the listed agencies including MDOT, MDEQ, MDA, MDWFP, USACE, and the USFWS. We believe that any and all of these agencies will attest to our qualifications, abilities, expertise and performance in completing all phases of the environmental review, assessment, coordination and permitting processes.

It is also important to note that Headwaters has and continues to coordinate with and complete projects for most of the major natural resources and conservation organizations in the state, including the Audubon Society, the Nature Conservancy, the Mississippi Fish and Wildlife Foundation, the Mississippi Land Trust, the Mississippi River Trust, the Mississippi Wildlife Federation, and Ducks Unlimited.



CONTACTS

For additional information, please contact:

Clay Cromwell

Walt Dinkelacker

clay@headwaters-inc.com walt@headwaters-inc.com

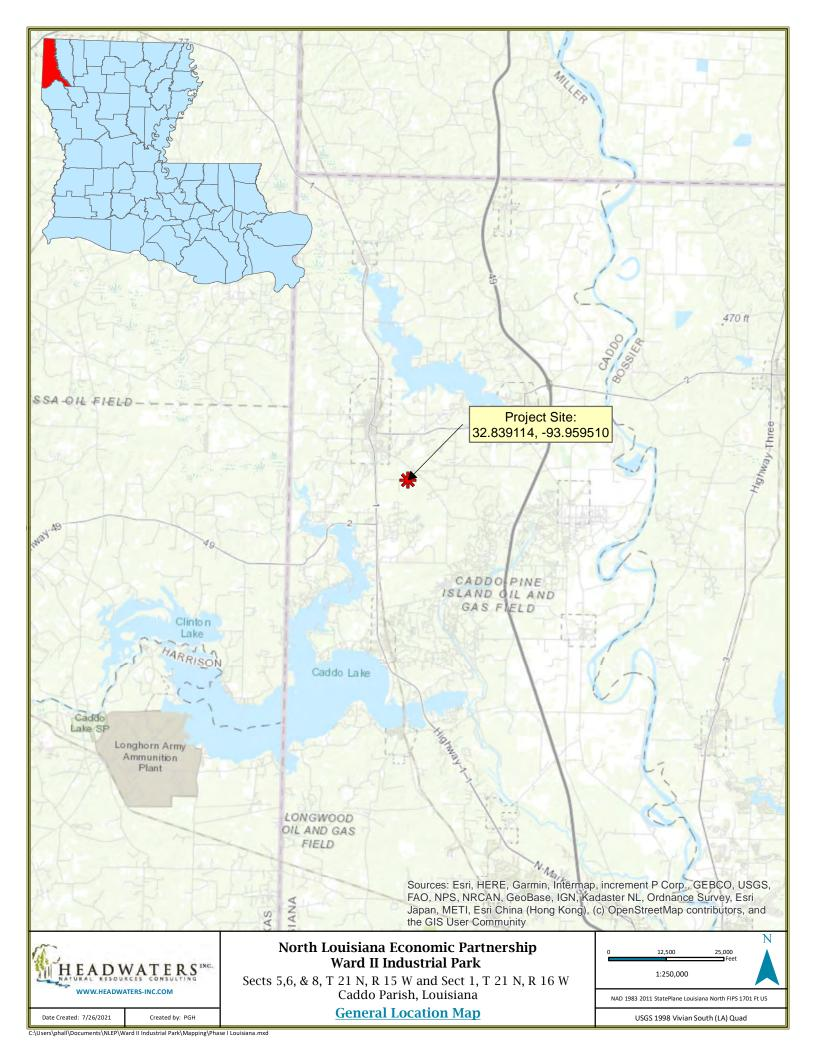
601-634-0097

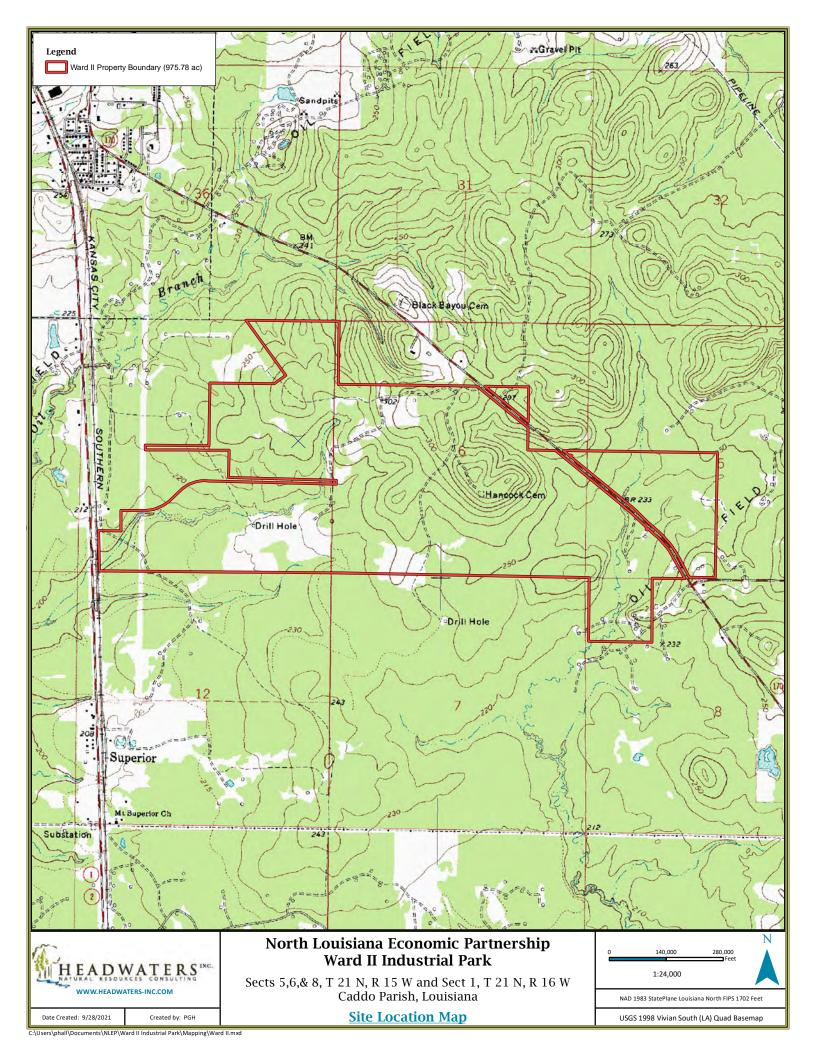
www.headwaters-inc.com

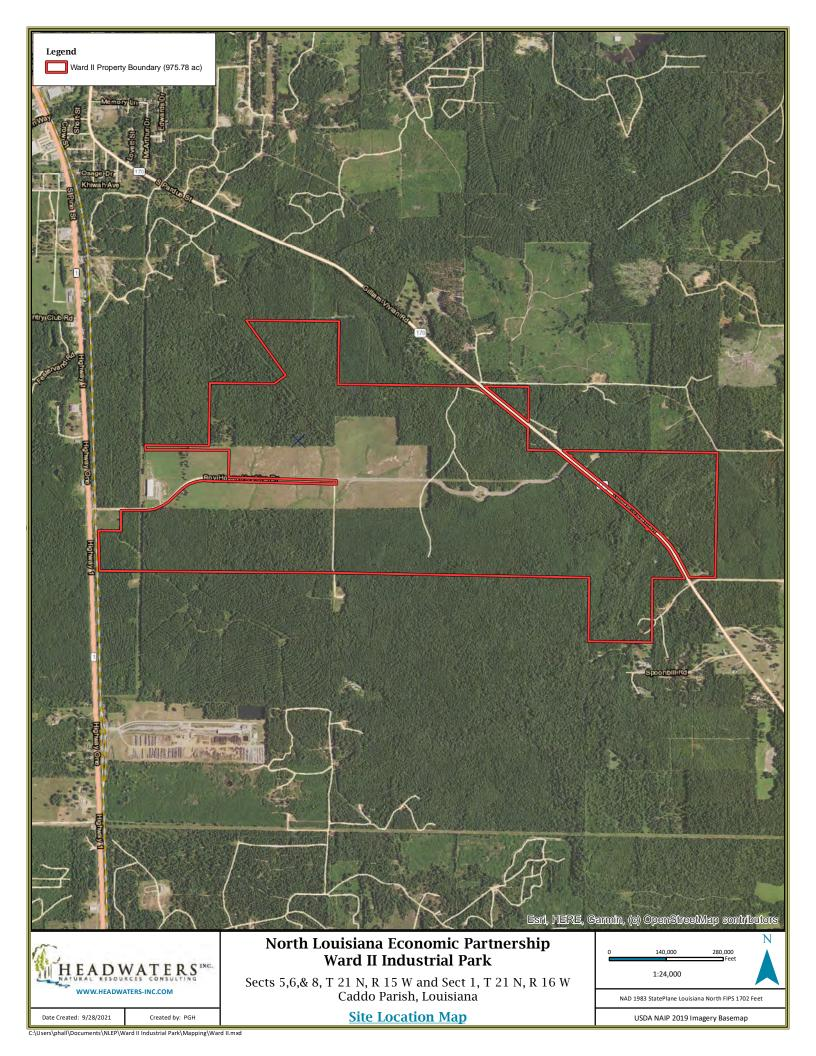


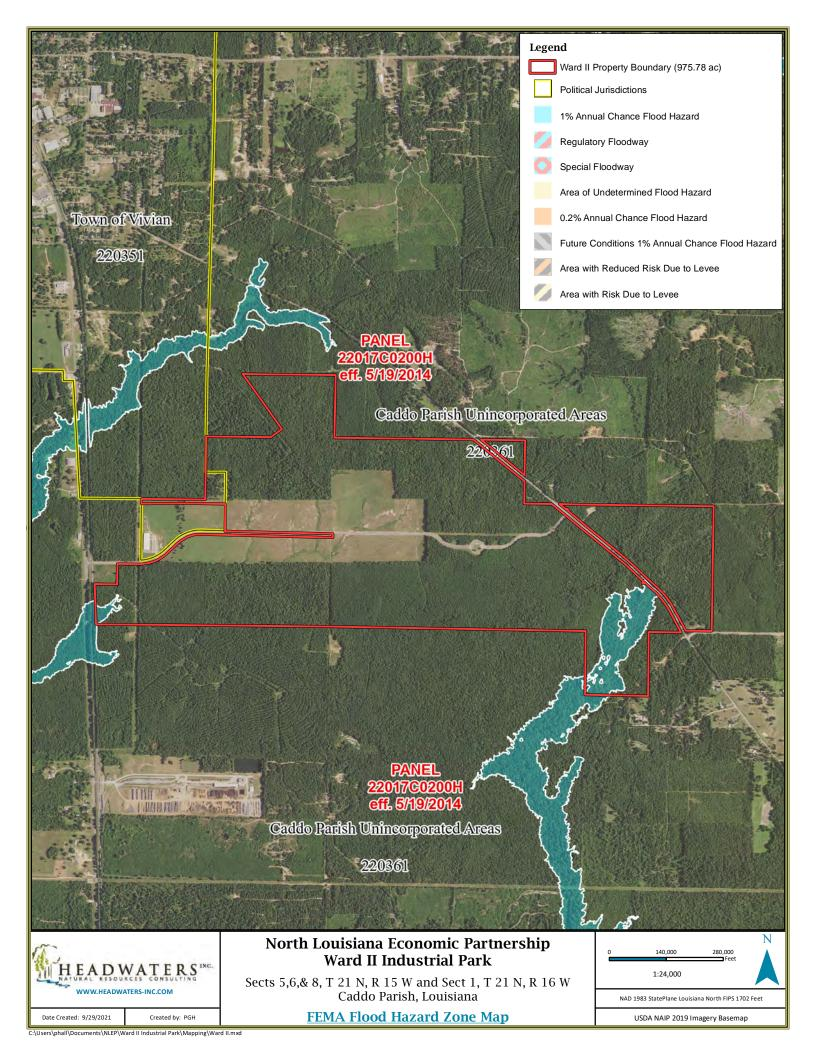
APPENDICES

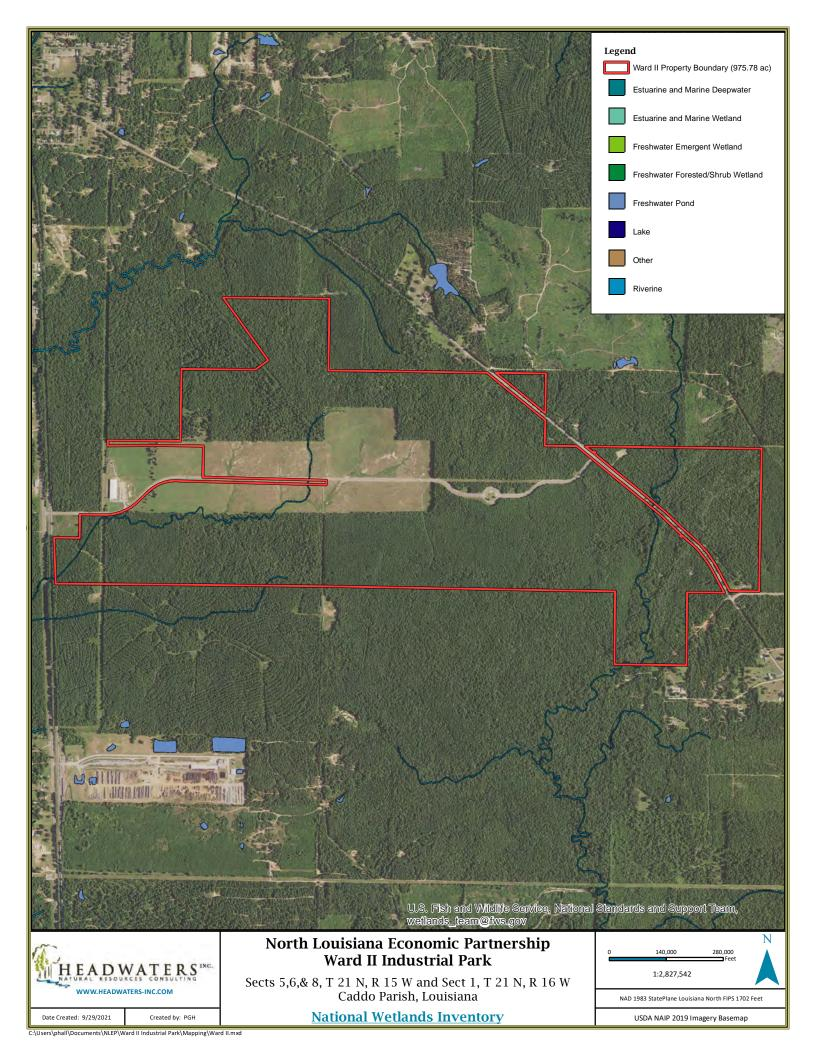
SITE MAPS

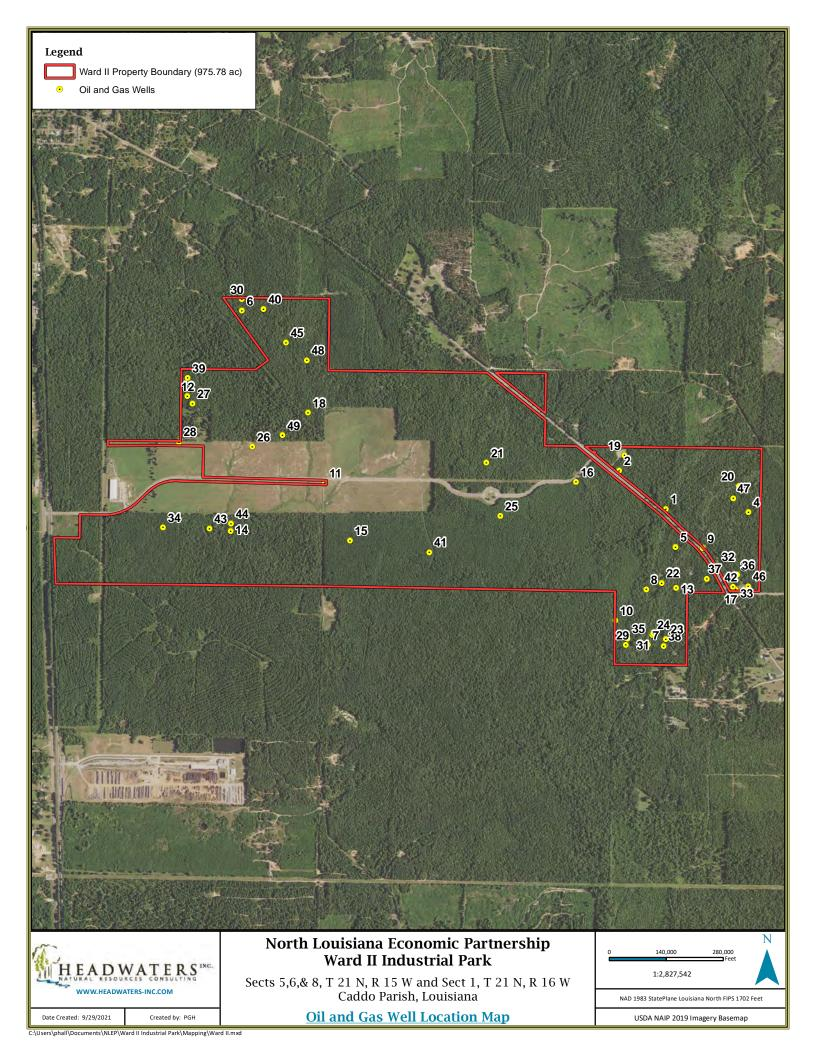




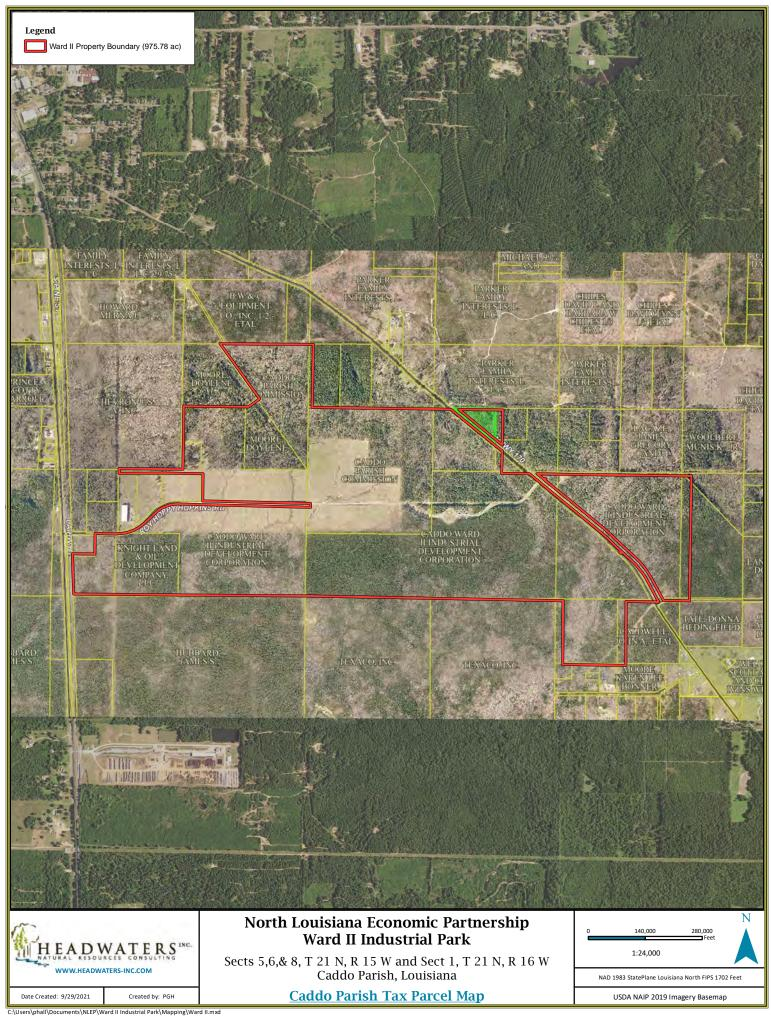








FID	WELL SERIAL # WELL NAME	WELL#	WELL OPERATOR	WELL STATUS	lat	long
1	83013 HUMBLE OIL	001	THE YOUNG COMPANY	DRY AND PLUGGED NO PRODUCT SPECIFIED	32.83774019	-93.94548312
2	82866 HUMBLE	001	INACTIVE OPERATOR	DRY AND PLUGGED NO PRODUCT SPECIFIED	32.83963807	-93.94828376
3	106732 JSU 17; HUMBLE	001	D. W. CHUMLEY, JR.	PLUGGED AND ABANDONED OIL	32.83443974	-93.94128339
4	107330 HUMBLE A	012	INACTIVE OPERATOR	PLUGGED AND ABANDONED OIL	32.83763863	-93.94058169
5	114873 HUMBLE	D-2	NATHAN HALE OIL CO.	ACTIVE - PRODUCING OIL	32.83583948	-93.94488337
6	183985 HALE A	002	INACTIVE OPERATOR	PERMIT EXPIRED	32.84738845	-93.97079827
7	196230 EXXON	003	FRANK HALE	DRY AND PLUGGED OIL	32.83092681	-93.94644331
8	195202 EXXON A	001	FRANK HALE	SHUT-IN PRODUCTIVE -NO FUTURE UTILITY OIL	32.83370121	-93.94658483
9	202480 EXXON	003	NATHAN HALE OIL CO.	SHUT-IN PRODUCTIVE -FUTURE UTILITY OIL	32.8358055	-93.94326153
10	201413 EXXON	004	FRANK HALE	DRY AND PLUGGED NO PRODUCT SPECIFIED	32.83212234	-93.94839923
11	198636 THIGPEN-HEROLD B	001	MONROE WELL SERVICE-BROADWAY	PERMIT EXPIRED	32.83881595	-93.96574433
12	172161 H G W	002	H G W OIL CO.	ACT 404 ORPHAN WELL-ENG NO PRODUCT SPECIFIED	32.84307552	-93.97395881
13	96378 HUMBLE OIL&REFINING CO	003	INACTIVE OPERATOR	DRY AND PLUGGED NO PRODUCT SPECIFIED	32.83379528	-93.9448218
14	99264 ARKLA		CADDO OIL CO.,INC.	ACT 404 ORPHAN WELL-ENG NO PRODUCT SPECIFIED	32.8363475	-93.97129476
15	27015 STANDARD OIL CO FEE		INACTIVE OPERATOR	DRY AND PLUGGED NO PRODUCT SPECIFIED	32.83594488	-93.96420075
16	311 A N G CO FEE	(28)1	INACTIVE OPERATOR	PLUGGED AND ABANDONED GAS	32.83903465	-93.95084951
17	248751 EXXON		NATHAN HALE OIL CO.	PERMIT EXPIRED	32.83388559	-93.94143418
18	214093 DAWES		PARKER OIL COMPANY	SHUT-IN PRODUCTIVE -FUTURE UTILITY OIL	32.84231935	-93.96679022
19	248264 BLACKSTONE MINERALS		MEMCO EXPLORATION & PRODUCTION, LLC		32.84040008	-93.94798
20	39246 CARTER OIL CO FEE		WHITTAKER & WILLIS	UNABLE TO LOCATE WELL-NO PLUGGED AND ABANDON	32.83893743	-93.94118166
21	76406 CARTER OIL CO FEE		BILL GARY	DRY AND PLUGGED NO PRODUCT SPECIFIED	32.83993897	-93.95618379
22	113147 HUMBLE		NATHAN HALE OIL CO.	ACTIVE - PRODUCING OIL	32.83403846	-93.94568185
23	106448 HUMBLE C		SALVAGE OIL COMPANY	PLUGGED AND ABANDONED GAS	32.83123833	-93.9453837
24	146710 EXXON CORPORATION		EXCHANGE OIL & GAS CORPORATION	DRY AND PLUGGED NO PRODUCT SPECIFIED	32.83143824	-93.94618119
25	187082 PARKER A		PARKER OIL COMPANY	ACTIVE - PRODUCING OIL	32.83728567	-93.95530161
26	197661 CADDO OIL CO		INACTIVE OPERATOR	DRY AND PLUGGED NO PRODUCT SPECIFIED	32.8405805	-93.97007026
27	197541 CADDO OIL CO		INACTIVE OPERATOR	DRY AND PLUGGED NO PRODUCT SPECIFIED	32.84271073	-93.9736534
28	347 HARREL		INACTIVE OPERATOR	PLUGGED AND ABANDONED NO PRODUCT SPECIFIED	32.840792	-93.974453
29	185907 EXXON	001	FRANK HALE	DRY AND PLUGGED OIL	32.83091213	-93.94774527
30	183984 HALE A		INACTIVE OPERATOR	PERMIT EXPIRED	32.84796553	-93.97080755
31	188217 EXXON		FRANK HALE	PERMIT EXPIRED	32.83153504	-93.94612738
32	201412 EXXON		NATHAN HALE OIL CO.	SHUT-IN PRODUCTIVE -FUTURE UTILITY OIL	32.83490267	-93.94240084
33	206358 EXXON		NATHAN HALE OIL CO.	SHUT-IN PRODUCTIVE -FUTURE UTILITY OIL	32.83376365	-93.94127925
34	24230 KNIGHT LAW OIL & DEV CO		INACTIVE OPERATOR	PERMIT EXPIRED	32.836492	-93.975308
35	100068 HUMBLE		R.E. MCDOWELL & DAVE GAMMILL	PLUGGED AND ABANDONED OIL	32.8312265	-93.94765257
36	93072 HUMBLE OIL & REFINING CO.		D. W. CHUMLEY, JR.	PLUGGED AND ABANDONED OIL	32.83449832	-93.94120617
37	94672 HUMBLE OIL & REFINING CO.		D. W. CHUMLEY, JR.	PLUGGED AND ABANDONED OIL	32.83427753	-93.94299978
38	99191 HUMBLE		R.E. MCDOWELL & DAVE GAMMILL	PLUGGED AND ABANDONED NO PRODUCT SPECIFIED	32.83087138	-93.94550812
39	172160 H G W		H G W OIL CO.	PERMIT EXPIRED	32.84398526	-93.97396044
40	6364 H H PARDUE		INACTIVE OPERATOR	PLUGGED AND ABANDONED NO PRODUCT SPECIFIED	32.84749115	-93.96951052
41	312 A N G CO FEE		INACTIVE OPERATOR	PLUGGED AND ABANDONED GAS	32.83542423	-93.95947828
42	249721 EXXON		NATHAN HALE OIL CO.	PERMIT EXPIRED	32.83388559	-93.94143418
43	237354 JAMES C STEELE	002	ADDIE, JAMES & JOHN THORNTON	DRY AND PLUGGED NO PRODUCT SPECIFIED	32.83645686	-93.97254344
44	196828 CADDO OIL CO	001	INACTIVE OPERATOR	DRY AND PLUGGED NO PRODUCT SPECIFIED	32.83671874	-93.97127794
45	191700 DAWES		PARKER OIL COMPANY	SHUT-IN PRODUCTIVE -FUTURE UTILITY OIL	32.84582443	-93.96816834
46	974422 EXXON SWD		NATHAN HALE OIL CO.	ACTIVE- INJECTION PRODUCED SALT WATER	32.83393408	-93.94054292
47	102274 JSU 122;HUMBLE A		INACTIVE OPERATOR	DRY AND PLUGGED NO PRODUCT SPECIFIED	32.83833764	-93.94148151
48	194510 THIGPEN-HEROLD	009	MONROE WELL SERVICE-RVS	PERMIT EXPIRED	32.84495921	-93.96691719
49	196812 THIGPEN-HEROLD	006	INACTIVE OPERATOR	PERMIT EXPIRED	32.841184	-93.968296



Geog. #: 211505-000-0025-00

Caddo Parish Report

Tax Year 2021 (Uncertified)

Property Owner

Property Information

ID: 205881

Name: CADDO WARD II INDUSTRIAL

DEVELOPMENT CORPORATION

Mailing Address: 120 WEST ARKANSAS

VIVIAN, LA 71082

Type: (RI) Res. Improv.

Tax Dist: (001) Outside

Special Assessment

Freeze: No

City: Outside

Physical Address: 0 Hwy 170

Subdivision: T. 21 N., R. 15 W.

Block / Lot: N/A / N/A

S-T-R: 05-21-15

Size (Acres): 152.453

Restoration Tax Abatement: No

Extended Legal: 152.453 ACS. M/L-SW/4 OF SEC. 5 (21-15) LESS RD. AND LESS A 0.027 AC. M/L DESC. AS

FOLLOWS; FROM THE SE. CORNER OF SW/4 OF SW/4 OF SEC. 5 (21-15) RUN S. 88 DEG. 52 MIN. 33 SEC. E. 685.37 FT. TO THE S'LY R/W LINE OF LA. HWY. 170, THENCE ALONG SAID S'LY R/W, RUN N. 28 DEG. 52 MIN. 06 SEC. W. 510.92 FT., THENCE CONT. ALONG SAID S'LY R/W A CURVE TO THE LEFT HAVING A CHORD BEARING N. 37 DEG. 46 MIN. 47 SEC. W., A CHORD DISTANCE OF 491.79 FT., A RADIUS OF 1587 FT. & A CURVE LENGTH OF 493.78 FT., THENCE CONT. ALONG SAID R/W N. 46 DEG. 41 MIN. 42 SEC. W. 315 FT. TO THE P.O.B., THENCE LEAVING SAID S'LY R/W RUN S. 09 DEG. 55 MIN. 54 SEC. W. 30 FT., THENCE N. 80 DEG. 04 MIN. 06 SEC. W. 30 FT., THENCE N. 09 DEG. 55 MIN. 54 SEC . E. 49.76 FT. TO S'LY R/W LINE OF SAID HWY., THENCE ALONG SAID R/W RUN S. 45 DEG. 41 MIN. 42 SEC. E. 35.92 FT. TO P.O.B.

201505-0-25

Assessment Summary:

Description	Land Value	Bldg Value	Total Value	Land Assessed	Bldg Assessed	Total Assessed	Percent
RESIDENTIAL AC MARKET VALUE >=3AC	\$230,585.0	\$0.00	\$230,585.00	\$23,059.00	\$0.00	\$23,059.00	10%
Totals:	\$230,585.0	\$0.00	\$230,585.00	\$23,059.00	\$0.00	\$23,059.00	<u>-</u>

Caddo Parish Report

ID: 205881

Tax Year 2021 (Uncertified)

Мар:



Caddo Parish Report

Tax Year 2021 (Uncertified)

Property Owner

Property Information

ID: 184826

Name: CADDO PARISH COMMISSION Physical Address: 31760 NONE

Mailing Address: CADDO PARISH COURTHOUSE

SHREVEPORT, LA 71101

Type: (RV) Res. Vacant

Tax Dist: (001) Outside

Special Assessment

Freeze: No

City: Outside

Subdivision: T. 21 N., R. 15 W.

Block / Lot: N/A / N/A

S-T-R: 06-21-15

Size (Acres): 160.000

Restoration Tax Abatement: No

Homestead Code: N

Extended Legal: 160 ACS - S/2 OF NW/4 & N/2 OF SW/4 OF SEC 6-21-15. 211506-0-7

Assessment Summary:

Description	Land Value	Bldg Value	Total Value	Land Assessed	Bldg Assessed	Total Assessed	Percent
RESIDENTIAL AC MARKET VALUE >=3AC	\$193,600.0	\$0.00	\$193,600.00	\$19,360.00	\$0.00	\$19,360.00	10%
Totals:	\$193,600.0	\$0.00	\$193,600.00	\$19,360.00	\$0.00	\$19,360.00	

Map:



Geog. #: 211506-000-0018-00

Caddo Parish Report

Tax Year 2021 (Uncertified)

Property Owner

Property Information

ID: 184837

Name: CADDO WARD II INDUSTRIAL

DEVELOPMENT CORPORATION

Mailing Address: 120 W ARKANSAS AVE

VIVIAN, LA 71082-2852

Type: (RV) Res. Vacant

Tax Dist: (001) Outside

Special Assessment

Freeze: No

City: Outside

Subdivision: T. 21 N., R. 15 W.

Block / Lot: N/A / N/A

S-T-R: 06-21-15

Size (Acres): 29.090

Physical Address: 10604 NONE

Restoration Tax Abatement: No

Homestead Code: N

Extended Legal: 29.091 ACS. - M/L-SW/4 OF NE/4 SEC. 6 (21-15) AT THE NW. COR. OF THE SW/4 OF NE/4

BEING THE P.O.B., THENCE S. 89 DEG. 59 MIN. 08 SEC. E. 228.66 FT. ON THE W'LY R/W LINE OF LA. HWY. 170 (VIVIAN-GILLIAM HWY), THENCE S. 51 DEG. 26 MIN. 07 SEC. E. OF SAID W'LY R/W LINE 1356.73, THENCE S. 00 DEG. 09 MIN. 25 SEC. E. 484 FT., THENCE S. 89 DEG. 56 MIN. 58 SEC. W. 1290.83 FT., THENCE N. ALONG W. LINE 1330.99 FT. TO P.O.B. 211506-0-

Assessment Summary:

Description	Land Value	Bldg Value	Total Value	Land Assessed	Bldg Assessed	Total Assessed F	Percent
RESIDENTIAL AC MARKET VALUE >=3AC	\$35,199.00	\$0.00	\$35,199.00	\$3,520.00	\$0.00	\$3,520.00	10%
Totals:	\$35,199,00	\$0.00	\$35,199,00	\$3.520.00	\$0.00	\$3,520,00	<u> </u>

Map:



Geog. #: 211506-000-0019-00

Caddo Parish Report

Tax Year 2021 (Uncertified)

Property Owner

Property Information

ID: 184838

Name: CADDO WARD II INDUSTRIAL

DEVELOPMENT CORPORATION

Mailing Address: 120 W ARKANSAS AVE

VIVIAN, LA 71082-2852

Type: (RV) Res. Vacant

Tax Dist: (001) Outside

Special Assessment

Freeze: No

City: Outside

Physical Address: 10604 NONE

Subdivision: T. 21 N., R. 15 W.

Block / Lot: N/A / N/A

S-T-R: 06-21-15

Size (Acres): 7.900

Restoration Tax Abatement: No

Homestead Code: N

Extended Legal: 7.909 ACS. M/L - ALL THAT PART OF THE SW/4 OF THE NE/4 OF SEC. 6 (21-15) LYING N. OF

VIVIAN- GILLIAM ROAD 211506-0-19

Assessment Summary:

Description	Land Value I	Bldg Value	Total Value	Land Assessed	Bldg Assessed	Total Assessed I	Percent
RESIDENTIAL AC MARKET VALUE >=3AC	\$9,559.00	\$0.00	\$9,559.00	\$956.00	\$0.00	\$956.00	10%
Totals:	\$9,559.00	\$0.00	\$9,559.00	\$956.00	\$0.00	\$956.00	



Geog. #: 211506-000-0022-00

Caddo Parish Report

Tax Year 2021 (Uncertified)

Property Owner

Property Information

ID: 205323

Name: CADDO WARD II INDUSTRIAL

DEVELOPMENT CORPORATION

Mailing Address: 120 W ARKANSAS AV

VIVIAN, LA 71082-2852

Type: (RI) Res. Improv.

Tax Dist: (001) Outside

Special Assessment

Freeze: No

City: Outside

Physical Address: 10604 NONE

Subdivision: T. 21 N., R. 15 W.

Block / Lot: N/A / N/A

S-T-R: 06-21-15

Size (Acres): 238.030

Restoration Tax Abatement: No

Extended Legal: 238.03 ACS. M/L-THE SE/4 & S/2 OF SW/4 OF SEC. 6 (21-15), LESS A 0.02 AC. TR. DESC. AS

FOLLOWS; FROM THE W. R/W OF ROY HOPPY HOPKINS DR. AND THE S. R/W OF LA. HWY. 170, RUN NE'LY A DISTANCE OF 100 FT. PERPENDICULR TO THE N. R/W OF LA. HWY. 170 TO THE P.O.B., THENCE NW'LY ALONG SAID R/W 30 FT., THENCE AT A RIGHT ANGLE RUN NE'LY 30 FT., THENCE AT A RIGHT ANGLE RUN SE'LY 30 FT., THENCE AT A RIGHT ANGLE RUN SW'L

30 FT. TO THE P.O.B., LESS RD. 211506-0-22

Assessment Summary:

Description	Land Value Bld	y Value	Total Value	Land Assessed	Bldg Assessed	Total Assessed	Percent
RESIDENTIAL AC MARKET VALUE >=3AC	\$288,016.0	\$0.00	\$288,016.00	\$28,802.00	\$0.00	\$28,802.00	10%
Totals:	\$288,016.0	\$0.00	\$288,016.00	\$28,802.00	\$0.00	\$28,802.00	



Geog. #: 211508-000-0012-00

Caddo Parish Report

Tax Year 2021 (Uncertified)

Property Owner

Property Information

ID: 184855

Name: CADDO WARD II INDUSTRIAL

DEVELOPMENT CORPORATION

Mailing Address: 120 W ARKANSAS AVE

VIVIAN, LA 71082-2852

Type: (RV) Res. Vacant

Tax Dist: (001) Outside

Special Assessment

Freeze: No

Physical Address: 31774 NONE

City: Outside

Subdivision: T. 21 N., R. 15 W.

Block / Lot: N/A / N/A

S-T-R: 08-21-15

Size (Acres): 40.000

Restoration Tax Abatement: No

Homestead Code: N

Extended Legal: 40 ACS - NW/4 OF NW/4 OF SEC 8-21-15. 211508-0-12

Assessment Summary:

Description	Land Value Bldg	g Value	Total Value	Land Assessed	Bldg Assessed	Total Assessed F	Percent
RESIDENTIAL AC MARKET VALUE >=3AC	\$72,600.00	\$0.00	\$72,600.00	\$7,260.00	\$0.00	\$7,260.00	10%
Totals	\$72,600.00	\$0.00	\$72,600.00	\$7,260.00	\$0.00	\$7,260.00	



Geog. #: 211601-000-0001-00

Caddo Parish Report

Tax Year 2021 (Uncertified)

Property Owner

Property Information

ID: 186810

Name: CADDO PARISH COMMISSION Physical Address: 32451 NONE

Mailing Address: CADDO PARISH COURTHOUSE

SHREVEPORT, LA 71101

Type: (RV) Res. Vacant

Tax Dist: (001) Outside

Special Assessment

Freeze: No

City: Outside

Subdivision: T. 21 N., R. 16 W.

Block / Lot: N/A / N/A

S-T-R: 01-21-16

Size (Acres): 69.000

Restoration Tax Abatement: No

Homestead Code: N

Extended Legal: 69 ACS - ALL NE/4 OF SEC 1-21-16 LYING NE OF OLD VIVIAN & MOORINGSPORT ROAD, PER

ASSRS COUNTRY PLAT 211601-0-1

Assessment Summary:

Description	Land Value E	Bldg Value	Total Value	Land Assessed	Bldg Assessed	Total Assessed	Percent
RESIDENTIAL AC MARKET VALUE >=3AC	\$208,725.0	\$0.00	\$208,725.00	\$20,873.00	\$0.00	\$20,873.00	10%
Totals:	\$208,725.0	\$0.00	\$208,725,00	\$20.873.00	\$0.00	\$20.873.00	



Geog. #: 211601-000-0030-00

Caddo Parish Report

Tax Year 2021 (Uncertified)

Property Owner

Property Information

ID: 209838

Name: CADDO WARD II INDUSTRIAL

DEVELOPMENT CORPORATION

Mailing Address: PO BOX 1043

VIVIAN, LA 71082

Type: (AV) Agri Use/Vacant

Tax Dist: (003) Vivian

Special Assessment

Freeze: No

City: Vivian

Subdivision: T. 21 N., R. 16 W.

Block / Lot: N/A / N/A

S-T-R: 01-21-16

Size (Acres): 9.480

Restoration Tax Abatement: No

Physical Address: 0 NONE

Extended Legal: 9.48 ACS M/L-FROM NW COR. OF NE/4 OF SW/4 OF SEC. 1 (21-16), RUN E ALONG N LINE OF

SAID NE/4 OF SW/4 1319.98 FT. TO C/L OF SAID SEC. 1, THENCE N ALONG SAID C/L 561 FT., THENCE N 89 DEG. 57 MIN. 7 SEC. E 419.44 FT., THENCE S 00 DEG. 49 MIN. 33 SEC. W 659.07 FT., THENCE N 89 DEG. 55 MIN. 4 SEC. W 412.5 FT., THENCE N 89 DEG. 54 MIN. 49 SEC. W 391.90 FT., THENCE S 89 DEG. 49 MIN. 53 SEC. W 930.39 FT. TO W LINE OF SAID NE/4 OF

SW/4, THENCE N ALONG SAID W LINE 100 FT. TO P.O.B.

Assessment Summary:

Description	Land Value Bldg	g Value	Total Value	Land Assessed	Bldg Assessed	Total Assessed	Percent
RESIDENTIAL AC MARKET VALUE >=3AC	\$28,677.00	\$0.00	\$28,677.00	\$2,868.00	\$0.00	\$2,868.00	10%
Totals:	\$28,677.00	\$0.00	\$28,677.00	\$2,868.00	\$0.00	\$2,868.00	



Geog. #: 211601-000-0022-00

Caddo Parish Report

Tax Year 2021 (Uncertified)

Property Owner

Property Information

ID: 186826

Name: CADDO WARD II INDUSTRIAL

DEVELOPMENT CORPORATION

Mailing Address: 120 W ARKANSAS AVE

VIVIAN, LA 71082-2852

Type: (RV) Res. Vacant

Tax Dist: (001) Outside

Special Assessment

Freeze: No

City: Outside

Subdivision: T. 21 N., R. 16 W.

Block / Lot: N/A / N/A

Physical Address: 41801 NONE

S-T-R: 01-21-16

Size (Acres): 192.480

Restoration Tax Abatement: No

Homestead Code: N

Extended Legal: 192.482 ACS. M/L - SE/4 & SW/4 OF NE/4 & NE/4 OF SW/4 OF SEC. 1 (21-16) LESS THE

FOLLOWING DESC. TRACT: FROM THE S. 1/4 COR. OF SAID SEC. RUN N. 0 DEG. 45 MIN. 52 SEC. E. 1326.86 FT., THENCE S. 89 DEG. 55 MIN. 14 SEC. W. 1322.36 FT., THENCE N. 0 DEG. 44 MIN. 24 SEC. E. 40 FT. TO N. R/W LINE OF WARD 2 INDUSTRIAL PARK ROAD & P.O.B., THENCE N. 0 DEG. 44 MIN. 24 SEC. E. 1284.15 FT., THENCE N. 89 DEG. 49 MIN. 53 SEC. E. 1319.98 FT., THENCE N. 0 DEG. 49 MIN. 33 SEC. E. 561 FT., THENCE N. 89 DEG. 57 MIN. 7 SEC. E. 419.44 FT., THENCE S. 0 DEG. 49 MIN. 33 SEC. W. 1192.11 FT. TO N. R/W LINE OF SAID

ROAD, THENCE W'LY ALONG SAME TO P.O.B. 211601-0-22

Assessment Summary:

Description	Land Value	Bldg Value	Total Value	Land Assessed	Bldg Assessed	Total Assessed	Percent
RESIDENTIAL AC MARKET VALUE >=3AC	\$582,252.0	\$0.00	\$582,252.00	\$58,225.00	\$0.00	\$58,225.00	10%
Totals:	\$582,252.0	\$0.00	\$582,252.00	\$58,225.00	\$0.00	\$58,225.00	<u> </u>

Caddo Parish Report

ID: 186826

Tax Year 2021 (Uncertified)



Geog. #: 211601-000-0019-00

Caddo Parish Report

Tax Year 2021 (Uncertified)

Property Owner

Property Information

ID: 186823

Name: MOORE, DOYLENE Physical Address: 22883 NONE

Mailing Address: 819 WILLOW OAK DR City: Outside

ATLANTA, TX 75551 **Subdivision:** T. 21 N., R. 16 W.

Type: (AV) Agri Use/Vacant Block / Lot: N/A / N/A

Tax Dist: (001) Outside S-T-R: 01-21-16

Special Assessment Size (Acres): 25.500
Freeze: No Postoration Tax

reeze: NO Restoration Tax
Abatement: No

Homestead Code: N

Extended Legal: 25.5 ACS. M/L-S/2 OF THAT PART OF N/2 OF NE/4 & SE/4 OF NE/4 OF SEC. 1 (21-16), LYING

SOUTH & WEST OF OLD VIVIAN-MOORINGSPORT RD. 211601-0-19

Assessment Summary:

Description	Land Value	Bldg Value	Total Value	Land Assessed	Bldg Assessed	Total Assessed F	Percent
TIMBER CLASS III	\$1,310.00	\$0.00	\$1,310.00	\$131.00	\$0.00	\$131.00	10%
TIMBER CLASS II	\$4,290.00	\$0.00	\$4,290.00	\$429.00	\$0.00	\$429.00	10%
Totals:	\$5,600.00	\$0.00	\$5,600.00	\$560.00	\$0.00	\$560.00	



Geog. #: 211601-000-0014-00

Caddo Parish Report

Tax Year 2021 (Uncertified)

Property Owner Name: HUBBARD, JAMES S. **Property Information**

ID: 186818

Physical Address: 32456 NONE

Mailing Address: 612 HILLYER HIGH RD

ANNISTON, AL 36207-6249

Type: (AV) Agri Use/Vacant

Tax Dist: (001) Outside

Special Assessment

Freeze: No

City: Outside

Subdivision: T. 21 N., R. 16 W.

Block / Lot: N/A / N/A

S-T-R: 01-21-16

Size (Acres):

Restoration Tax Abatement: No

Homestead Code: N

Extended Legal: 21.54 ACS. M/L - THAT PART OF SW/4 OF SW/4 OF SEC. 1(21-16), LYING E. OF KCS RY., LESS

W. 466.6 FT. OF N. 467 FT. THEREOF & LESS R/W, 211601-0-14.

Assessment Summary:

Description	Land Value	Bldg Value	Total Value	Land Assessed	Bldg Assessed	Total Assessed	Percent
TIMBER CLASS III	\$570.00	\$0.00	\$570.00	\$57.00	\$0.00	\$57.00	10%
TIMBER CLASS II	\$4,860.00	\$0.00	\$4,860.00	\$486.00	\$0.00	\$486.00	10%
Totals:	\$5,430.00	\$0.00	\$5,430.00	\$543.00	\$0.00	\$543.00	



Geog. #: 211601-000-0010-00

Caddo Parish Report

Tax Year 2021 (Uncertified)

Property Owner

Name: KNIGHT LAND & OIL

DEVELOPMENT COMPANY, LLC

Mailing Address: 1915 STATE ST

NEW ORLEANS, LA 70118

Type: (AV) Agri Use/Vacant

Tax Dist: (001) Outside

Special Assessment

Freeze: No

Property Information

ID: 186816

Physical Address: 0 Roy Hoppy Hopkins

City: Outside

Subdivision: T. 21 N., R. 16 W.

Block / Lot: N/A / N/A

S-T-R: 01-21-16

Size (Acres):

Restoration Tax Abatement: No

Homestead Code: N

Extended Legal: 39.85 ACS. M/L - SE/4 OF SW/4 OF SEC. 1(21-16), LESS R/W, 211601-0-10.

Assessment Summary:

Description	Land Value Blo	lg Value	Total Value	Land Assessed	Bldg Assessed	Total Assessed I	Percent
TIMBER CLASS III	\$3,340.00	\$0.00	\$3,340.00	\$334.00	\$0.00	\$334.00	10%
TIMBER CLASS II	\$3,720.00	\$0.00	\$3,720.00	\$372.00	\$0.00	\$372.00	10%
Totals:	\$7,060.00	\$0.00	\$7,060.00	\$706.00	\$0.00	\$706.00	





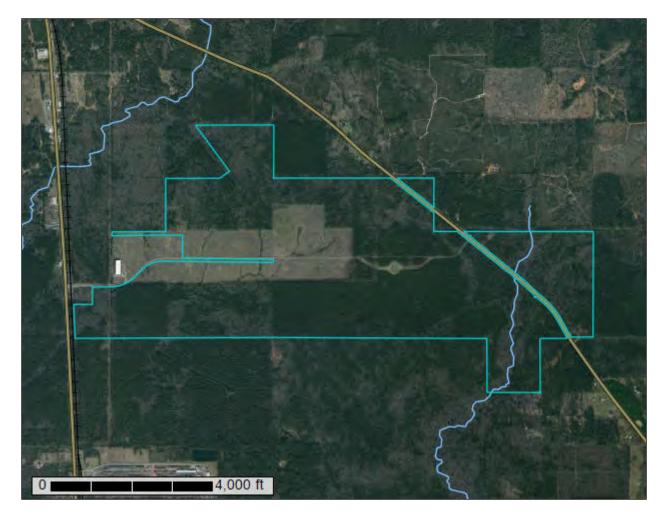
Natural Resources Conservation

Service

A product of the National Cooperative Soil Survey, a joint effort of the United States Department of Agriculture and other Federal agencies, State agencies including the Agricultural Experiment Stations, and local participants

Custom Soil Resource Report for Caddo Parish, Louisiana

North Louisiana Economic Partnership Ward II Industrial Park



Preface

Soil surveys contain information that affects land use planning in survey areas. They highlight soil limitations that affect various land uses and provide information about the properties of the soils in the survey areas. Soil surveys are designed for many different users, including farmers, ranchers, foresters, agronomists, urban planners, community officials, engineers, developers, builders, and home buyers. Also, conservationists, teachers, students, and specialists in recreation, waste disposal, and pollution control can use the surveys to help them understand, protect, or enhance the environment.

Various land use regulations of Federal, State, and local governments may impose special restrictions on land use or land treatment. Soil surveys identify soil properties that are used in making various land use or land treatment decisions. The information is intended to help the land users identify and reduce the effects of soil limitations on various land uses. The landowner or user is responsible for identifying and complying with existing laws and regulations.

Although soil survey information can be used for general farm, local, and wider area planning, onsite investigation is needed to supplement this information in some cases. Examples include soil quality assessments (http://www.nrcs.usda.gov/wps/portal/nrcs/main/soils/health/) and certain conservation and engineering applications. For more detailed information, contact your local USDA Service Center (https://offices.sc.egov.usda.gov/locator/app?agency=nrcs) or your NRCS State Soil Scientist (http://www.nrcs.usda.gov/wps/portal/nrcs/detail/soils/contactus/?cid=nrcs142p2 053951).

Great differences in soil properties can occur within short distances. Some soils are seasonally wet or subject to flooding. Some are too unstable to be used as a foundation for buildings or roads. Clayey or wet soils are poorly suited to use as septic tank absorption fields. A high water table makes a soil poorly suited to basements or underground installations.

The National Cooperative Soil Survey is a joint effort of the United States Department of Agriculture and other Federal agencies, State agencies including the Agricultural Experiment Stations, and local agencies. The Natural Resources Conservation Service (NRCS) has leadership for the Federal part of the National Cooperative Soil Survey.

Information about soils is updated periodically. Updated information is available through the NRCS Web Soil Survey, the site for official soil survey information.

The U.S. Department of Agriculture (USDA) prohibits discrimination in all its programs and activities on the basis of race, color, national origin, age, disability, and where applicable, sex, marital status, familial status, parental status, religion, sexual orientation, genetic information, political beliefs, reprisal, or because all or a part of an individual's income is derived from any public assistance program. (Not all prohibited bases apply to all programs.) Persons with disabilities who require

alternative means for communication of program information (Braille, large print, audiotape, etc.) should contact USDA's TARGET Center at (202) 720-2600 (voice and TDD). To file a complaint of discrimination, write to USDA, Director, Office of Civil Rights, 1400 Independence Avenue, S.W., Washington, D.C. 20250-9410 or call (800) 795-3272 (voice) or (202) 720-6382 (TDD). USDA is an equal opportunity provider and employer.

Contents

Preface	2
How Soil Surveys Are Made	5
Soil Map	8
Soil Map	9
Legend	10
Map Unit Legend	. 11
Map Unit Descriptions	11
Caddo Parish, Louisiana	
BaB—Bernaldo fine sandy loam, 0 to 3 percent slopes	. 14
BoC—Bowie fine sandy loam, 1 to 5 percent slopes	. 15
BrC—Briley loamy fine sand, 1 to 5 percent slopes	. 17
DuC—Dubach fine sandy loam, 1 to 5 percent slopes	
EaC—Eastwood fine sandy loam, 1 to 5 percent slopes	
GYA—Guyton-Iulus complex, 0 to 1 percent slopes, frequently flooded	
KeC—Keithville very fine sandy loam, 1 to 5 percent slopes	
KiD—Kirvin fine sandy loam, 5 to 15 percent slopes	
MEA—Metcalf-Timpson complex, 0 to 2 percent slopes	
SaC—Sacul fine sandy loam, 1 to 5 percent slopes	
SeC—Sailes fine sandy loam, 1 to 5 percent slopes	
SeE—Sailes fine sandy loam, 5 to 12 percent slopes	
WTA—Wrightsville-Timpson complex, 0 to 1 percent slopes	
Soil Information for All Uses	
Suitabilities and Limitations for Use	
Land Classifications	
Hydric Rating by Map Unit	
References	40

How Soil Surveys Are Made

Soil surveys are made to provide information about the soils and miscellaneous areas in a specific area. They include a description of the soils and miscellaneous areas and their location on the landscape and tables that show soil properties and limitations affecting various uses. Soil scientists observed the steepness, length, and shape of the slopes; the general pattern of drainage; the kinds of crops and native plants; and the kinds of bedrock. They observed and described many soil profiles. A soil profile is the sequence of natural layers, or horizons, in a soil. The profile extends from the surface down into the unconsolidated material in which the soil formed or from the surface down to bedrock. The unconsolidated material is devoid of roots and other living organisms and has not been changed by other biological activity.

Currently, soils are mapped according to the boundaries of major land resource areas (MLRAs). MLRAs are geographically associated land resource units that share common characteristics related to physiography, geology, climate, water resources, soils, biological resources, and land uses (USDA, 2006). Soil survey areas typically consist of parts of one or more MLRA.

The soils and miscellaneous areas in a survey area occur in an orderly pattern that is related to the geology, landforms, relief, climate, and natural vegetation of the area. Each kind of soil and miscellaneous area is associated with a particular kind of landform or with a segment of the landform. By observing the soils and miscellaneous areas in the survey area and relating their position to specific segments of the landform, a soil scientist develops a concept, or model, of how they were formed. Thus, during mapping, this model enables the soil scientist to predict with a considerable degree of accuracy the kind of soil or miscellaneous area at a specific location on the landscape.

Commonly, individual soils on the landscape merge into one another as their characteristics gradually change. To construct an accurate soil map, however, soil scientists must determine the boundaries between the soils. They can observe only a limited number of soil profiles. Nevertheless, these observations, supplemented by an understanding of the soil-vegetation-landscape relationship, are sufficient to verify predictions of the kinds of soil in an area and to determine the boundaries.

Soil scientists recorded the characteristics of the soil profiles that they studied. They noted soil color, texture, size and shape of soil aggregates, kind and amount of rock fragments, distribution of plant roots, reaction, and other features that enable them to identify soils. After describing the soils in the survey area and determining their properties, the soil scientists assigned the soils to taxonomic classes (units). Taxonomic classes are concepts. Each taxonomic class has a set of soil characteristics with precisely defined limits. The classes are used as a basis for comparison to classify soils systematically. Soil taxonomy, the system of taxonomic classification used in the United States, is based mainly on the kind and character of soil properties and the arrangement of horizons within the profile. After the soil

scientists classified and named the soils in the survey area, they compared the individual soils with similar soils in the same taxonomic class in other areas so that they could confirm data and assemble additional data based on experience and research.

The objective of soil mapping is not to delineate pure map unit components; the objective is to separate the landscape into landforms or landform segments that have similar use and management requirements. Each map unit is defined by a unique combination of soil components and/or miscellaneous areas in predictable proportions. Some components may be highly contrasting to the other components of the map unit. The presence of minor components in a map unit in no way diminishes the usefulness or accuracy of the data. The delineation of such landforms and landform segments on the map provides sufficient information for the development of resource plans. If intensive use of small areas is planned, onsite investigation is needed to define and locate the soils and miscellaneous areas.

Soil scientists make many field observations in the process of producing a soil map. The frequency of observation is dependent upon several factors, including scale of mapping, intensity of mapping, design of map units, complexity of the landscape, and experience of the soil scientist. Observations are made to test and refine the soil-landscape model and predictions and to verify the classification of the soils at specific locations. Once the soil-landscape model is refined, a significantly smaller number of measurements of individual soil properties are made and recorded. These measurements may include field measurements, such as those for color, depth to bedrock, and texture, and laboratory measurements, such as those for content of sand, silt, clay, salt, and other components. Properties of each soil typically vary from one point to another across the landscape.

Observations for map unit components are aggregated to develop ranges of characteristics for the components. The aggregated values are presented. Direct measurements do not exist for every property presented for every map unit component. Values for some properties are estimated from combinations of other properties.

While a soil survey is in progress, samples of some of the soils in the area generally are collected for laboratory analyses and for engineering tests. Soil scientists interpret the data from these analyses and tests as well as the field-observed characteristics and the soil properties to determine the expected behavior of the soils under different uses. Interpretations for all of the soils are field tested through observation of the soils in different uses and under different levels of management. Some interpretations are modified to fit local conditions, and some new interpretations are developed to meet local needs. Data are assembled from other sources, such as research information, production records, and field experience of specialists. For example, data on crop yields under defined levels of management are assembled from farm records and from field or plot experiments on the same kinds of soil.

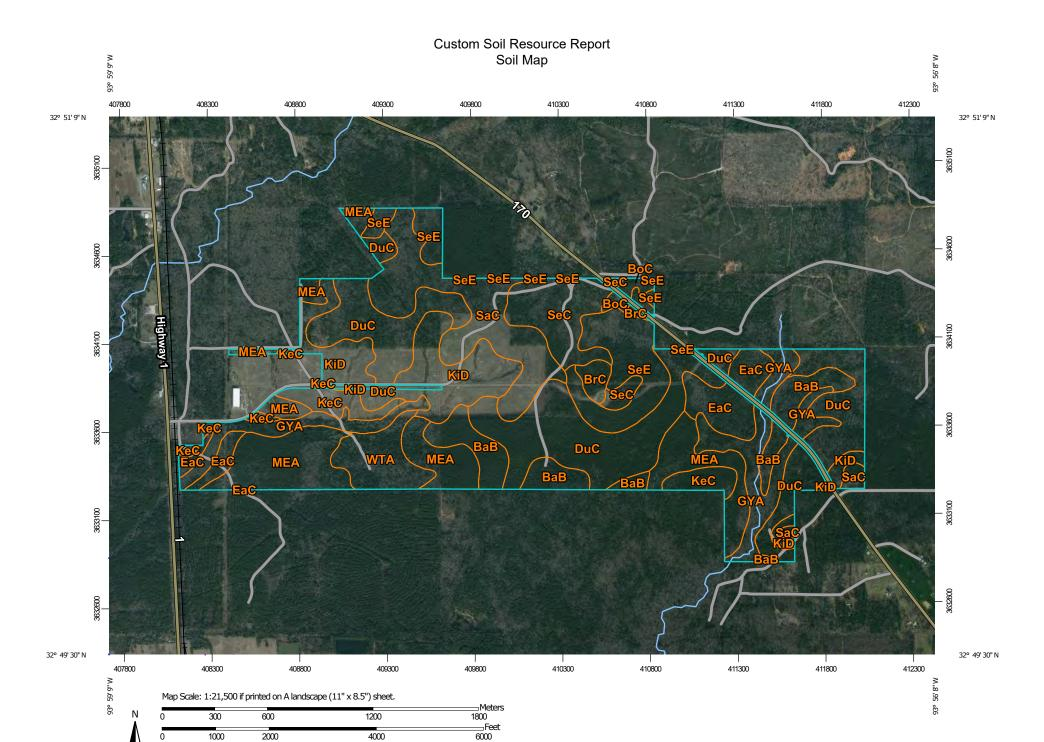
Predictions about soil behavior are based not only on soil properties but also on such variables as climate and biological activity. Soil conditions are predictable over long periods of time, but they are not predictable from year to year. For example, soil scientists can predict with a fairly high degree of accuracy that a given soil will have a high water table within certain depths in most years, but they cannot predict that a high water table will always be at a specific level in the soil on a specific date.

After soil scientists located and identified the significant natural bodies of soil in the survey area, they drew the boundaries of these bodies on aerial photographs and

identified each as a specific map unit. Aerial photographs show trees, buildings, fields, roads, and rivers, all of which help in locating boundaries accurately.

Soil Map

The soil map section includes the soil map for the defined area of interest, a list of soil map units on the map and extent of each map unit, and cartographic symbols displayed on the map. Also presented are various metadata about data used to produce the map, and a description of each soil map unit.



0 1000 2000 4000 6000 Map projection: Web Mercator Corner coordinates: WGS84 Edge tics: UTM Zone 15N WGS84

MAP LEGEND

Area of Interest (AOI)

Area of Interest (AOI)

Soil Map Unit Points

Soils

Soil Map Unit Polygons

Soil Map Unit Lines

Special Point Features

Blowout \odot

Borrow Pit

Clay Spot

Closed Depression

Gravel Pit

Gravelly Spot

Landfill

Lava Flow

Marsh or swamp

Mine or Quarry

Miscellaneous Water

Perennial Water

Rock Outcrop

Saline Spot

Sandy Spot

Severely Eroded Spot

Sinkhole

Slide or Slip

Sodic Spot

Spoil Area

å Stony Spot

Very Stony Spot

Ŷ Wet Spot

Other Δ

Special Line Features

Water Features

Streams and Canals

Transportation

Rails ---

Interstate Highways

US Routes

Major Roads

Local Roads \sim

Background

Aerial Photography

MAP INFORMATION

The soil surveys that comprise your AOI were mapped at 1:24.000.

Please rely on the bar scale on each map sheet for map measurements.

Source of Map: Natural Resources Conservation Service

Web Soil Survey URL:

Coordinate System: Web Mercator (EPSG:3857)

Maps from the Web Soil Survey are based on the Web Mercator projection, which preserves direction and shape but distorts distance and area. A projection that preserves area, such as the Albers equal-area conic projection, should be used if more accurate calculations of distance or area are required.

This product is generated from the USDA-NRCS certified data as of the version date(s) listed below.

Soil Survey Area: Caddo Parish, Louisiana Survey Area Data: Version 13, Jun 4, 2020

Soil map units are labeled (as space allows) for map scales 1:50,000 or larger.

Date(s) aerial images were photographed: Dec 4, 2019—Dec 12, 2019

The orthophoto or other base map on which the soil lines were compiled and digitized probably differs from the background imagery displayed on these maps. As a result, some minor shifting of map unit boundaries may be evident.

Map Unit Legend

Map Unit Symbol	Map Unit Name	Acres in AOI	Percent of AOI
ВаВ	Bernaldo fine sandy loam, 0 to 3 percent slopes	65.3	6.7%
ВоС	Bowie fine sandy loam, 1 to 5 percent slopes	6.5	0.7%
BrC	Briley loamy fine sand, 1 to 5 percent slopes	11.2	1.2%
DuC	Dubach fine sandy loam, 1 to 5 percent slopes	235.5	24.1%
EaC	Eastwood fine sandy loam, 1 to 5 percent slopes	47.3	4.9%
GYA	Guyton-Iulus complex, 0 to 1 percent slopes , frequently flooded	82.3	8.4%
KeC	Keithville very fine sandy loam, 1 to 5 percent slopes	34.1	3.5%
KiD	Kirvin fine sandy loam, 5 to 15 percent slopes	95.5	9.8%
MEA	Metcalf-Timpson complex, 0 to 2 percent slopes	132.4	13.6%
SaC	Sacul fine sandy loam, 1 to 5 percent slopes	101.0	10.3%
SeC	Sailes fine sandy loam, 1 to 5 percent slopes	54.9	5.6%
SeE	Sailes fine sandy loam, 5 to 12 percent slopes	73.8	7.6%
WTA	Wrightsville-Timpson complex, 0 to 1 percent slopes	35.9	3.7%
Totals for Area of Interest		975.7	100.0%

Map Unit Descriptions

The map units delineated on the detailed soil maps in a soil survey represent the soils or miscellaneous areas in the survey area. The map unit descriptions, along with the maps, can be used to determine the composition and properties of a unit.

A map unit delineation on a soil map represents an area dominated by one or more major kinds of soil or miscellaneous areas. A map unit is identified and named according to the taxonomic classification of the dominant soils. Within a taxonomic class there are precisely defined limits for the properties of the soils. On the landscape, however, the soils are natural phenomena, and they have the characteristic variability of all natural phenomena. Thus, the range of some observed properties may extend beyond the limits defined for a taxonomic class. Areas of soils of a single taxonomic class rarely, if ever, can be mapped without including areas of other taxonomic classes. Consequently, every map unit is made

up of the soils or miscellaneous areas for which it is named and some minor components that belong to taxonomic classes other than those of the major soils.

Most minor soils have properties similar to those of the dominant soil or soils in the map unit, and thus they do not affect use and management. These are called noncontrasting, or similar, components. They may or may not be mentioned in a particular map unit description. Other minor components, however, have properties and behavioral characteristics divergent enough to affect use or to require different management. These are called contrasting, or dissimilar, components. They generally are in small areas and could not be mapped separately because of the scale used. Some small areas of strongly contrasting soils or miscellaneous areas are identified by a special symbol on the maps. If included in the database for a given area, the contrasting minor components are identified in the map unit descriptions along with some characteristics of each. A few areas of minor components may not have been observed, and consequently they are not mentioned in the descriptions, especially where the pattern was so complex that it was impractical to make enough observations to identify all the soils and miscellaneous areas on the landscape.

The presence of minor components in a map unit in no way diminishes the usefulness or accuracy of the data. The objective of mapping is not to delineate pure taxonomic classes but rather to separate the landscape into landforms or landform segments that have similar use and management requirements. The delineation of such segments on the map provides sufficient information for the development of resource plans. If intensive use of small areas is planned, however, onsite investigation is needed to define and locate the soils and miscellaneous areas.

An identifying symbol precedes the map unit name in the map unit descriptions. Each description includes general facts about the unit and gives important soil properties and qualities.

Soils that have profiles that are almost alike make up a *soil series*. Except for differences in texture of the surface layer, all the soils of a series have major horizons that are similar in composition, thickness, and arrangement.

Soils of one series can differ in texture of the surface layer, slope, stoniness, salinity, degree of erosion, and other characteristics that affect their use. On the basis of such differences, a soil series is divided into *soil phases*. Most of the areas shown on the detailed soil maps are phases of soil series. The name of a soil phase commonly indicates a feature that affects use or management. For example, Alpha silt loam, 0 to 2 percent slopes, is a phase of the Alpha series.

Some map units are made up of two or more major soils or miscellaneous areas. These map units are complexes, associations, or undifferentiated groups.

A *complex* consists of two or more soils or miscellaneous areas in such an intricate pattern or in such small areas that they cannot be shown separately on the maps. The pattern and proportion of the soils or miscellaneous areas are somewhat similar in all areas. Alpha-Beta complex, 0 to 6 percent slopes, is an example.

An association is made up of two or more geographically associated soils or miscellaneous areas that are shown as one unit on the maps. Because of present or anticipated uses of the map units in the survey area, it was not considered practical or necessary to map the soils or miscellaneous areas separately. The pattern and relative proportion of the soils or miscellaneous areas are somewhat similar. Alpha-Beta association, 0 to 2 percent slopes, is an example.

An *undifferentiated group* is made up of two or more soils or miscellaneous areas that could be mapped individually but are mapped as one unit because similar interpretations can be made for use and management. The pattern and proportion of the soils or miscellaneous areas in a mapped area are not uniform. An area can be made up of only one of the major soils or miscellaneous areas, or it can be made up of all of them. Alpha and Beta soils, 0 to 2 percent slopes, is an example.

Some surveys include *miscellaneous areas*. Such areas have little or no soil material and support little or no vegetation. Rock outcrop is an example.

Caddo Parish, Louisiana

BaB—Bernaldo fine sandy loam, 0 to 3 percent slopes

Map Unit Setting

National map unit symbol: 2tf43 Elevation: 200 to 550 feet

Mean annual precipitation: 40 to 50 inches Mean annual air temperature: 63 to 68 degrees F

Frost-free period: 240 to 260 days

Farmland classification: All areas are prime farmland

Map Unit Composition

Bernaldo and similar soils: 90 percent Minor components: 10 percent

Estimates are based on observations, descriptions, and transects of the mapunit.

Description of Bernaldo

Setting

Landform: Stream terraces

Landform position (two-dimensional): Shoulder Landform position (three-dimensional): Tread

Down-slope shape: Linear Across-slope shape: Linear Parent material: Loamy alluvium

Typical profile

A - 0 to 5 inches: fine sandy loam
E - 5 to 15 inches: fine sandy loam
Bt - 15 to 49 inches: sandy clay loam
Bt/E - 49 to 80 inches: sandy clay loam

Properties and qualities

Slope: 0 to 3 percent

Depth to restrictive feature: More than 80 inches

Drainage class: Well drained

Runoff class: Low

Capacity of the most limiting layer to transmit water (Ksat): Moderately high to high

(0.57 to 1.98 in/hr)

Depth to water table: About 48 to 57 inches

Frequency of flooding: None Frequency of ponding: None

Maximum salinity: Nonsaline to very slightly saline (0.0 to 2.0 mmhos/cm)

Available water supply, 0 to 60 inches: High (about 10.1 inches)

Interpretive groups

Land capability classification (irrigated): 2e Land capability classification (nonirrigated): 2e

Hydrologic Soil Group: B

Ecological site: F133BY013TX - Terrace

Hydric soil rating: No

Minor Components

Mollville

Percent of map unit: 10 percent

Landform: Depressions

Landform position (two-dimensional): Toeslope Landform position (three-dimensional): Tread

Down-slope shape: Concave Across-slope shape: Concave

Ecological site: F133BY001TX - Depression

Hydric soil rating: Yes

BoC—Bowie fine sandy loam, 1 to 5 percent slopes

Map Unit Setting

National map unit symbol: 2y11v

Elevation: 150 to 600 feet

Mean annual precipitation: 40 to 58 inches Mean annual air temperature: 61 to 70 degrees F

Frost-free period: 220 to 250 days

Farmland classification: All areas are prime farmland

Map Unit Composition

Bowie and similar soils: 90 percent *Minor components*: 10 percent

Estimates are based on observations, descriptions, and transects of the mapunit.

Description of Bowie

Setting

Landform: Interfluves

Landform position (two-dimensional): Summit Landform position (three-dimensional): Interfluve

Down-slope shape: Convex Across-slope shape: Linear

Parent material: Loamy marine deposits

Typical profile

A - 0 to 5 inches: fine sandy loam
E - 5 to 10 inches: fine sandy loam
Bt - 10 to 27 inches: sandy clay loam
Btv - 27 to 45 inches: sandy clay loam
Btv/E - 45 to 73 inches: sandy clay loam
B't - 73 to 80 inches: sandy clay loam

Properties and qualities

Slope: 1 to 5 percent

Depth to restrictive feature: More than 80 inches

Drainage class: Well drained

Runoff class: Low

Capacity of the most limiting layer to transmit water (Ksat): Moderately high to high

(0.57 to 1.98 in/hr)

Depth to water table: About 40 to 46 inches

Frequency of flooding: None Frequency of ponding: None

Maximum salinity: Nonsaline (0.1 to 0.3 mmhos/cm)

Available water supply, 0 to 60 inches: High (about 9.6 inches)

Interpretive groups

Land capability classification (irrigated): 3e Land capability classification (nonirrigated): 3e

Hydrologic Soil Group: C

Ecological site: F133BY005TX - Loamy Upland

Hydric soil rating: No

Minor Components

Lilbert

Percent of map unit: 3 percent

Landform: Interfluves

Landform position (two-dimensional): Summit Landform position (three-dimensional): Interfluve

Down-slope shape: Linear Across-slope shape: Linear

Ecological site: F133BY006TX - Northern Sandy Loam Upland

Hydric soil rating: No

Sacul

Percent of map unit: 3 percent

Landform: Interfluves

Landform position (two-dimensional): Summit Landform position (three-dimensional): Head slope

Down-slope shape: Concave Across-slope shape: Linear

Ecological site: F133BY003TX - Loamy Over Clayey Upland

Hydric soil rating: No

Kirvin

Percent of map unit: 2 percent

Landform: Interfluves

Landform position (two-dimensional): Summit Landform position (three-dimensional): Interfluve

Down-slope shape: Convex Across-slope shape: Linear

Ecological site: F133BY003TX - Loamy Over Clayey Upland

Hydric soil rating: No

Kullit

Percent of map unit: 2 percent

Landform: Interfluves

Landform position (two-dimensional): Summit Landform position (three-dimensional): Interfluve

Down-slope shape: Linear Across-slope shape: Linear

Ecological site: F133BY005TX - Loamy Upland

Hydric soil rating: No

BrC—Briley loamy fine sand, 1 to 5 percent slopes

Map Unit Setting

National map unit symbol: 2tcnt Elevation: 200 to 600 feet

Mean annual precipitation: 43 to 60 inches Mean annual air temperature: 57 to 68 degrees F

Frost-free period: 200 to 275 days

Farmland classification: Not prime farmland

Map Unit Composition

Briley and similar soils: 85 percent Minor components: 15 percent

Estimates are based on observations, descriptions, and transects of the mapunit.

Description of Briley

Setting

Landform: Interfluves

Landform position (two-dimensional): Summit Landform position (three-dimensional): Crest

Down-slope shape: Convex Across-slope shape: Linear

Parent material: Sandy marine deposits

Typical profile

A - 0 to 10 inches: loamy fine sand E - 10 to 22 inches: loamy fine sand Bt - 22 to 80 inches: sandy clay loam

Properties and qualities

Slope: 1 to 5 percent

Depth to restrictive feature: More than 80 inches

Drainage class: Well drained Runoff class: Very low

Capacity of the most limiting layer to transmit water (Ksat): Moderately high to high

(0.57 to 1.98 in/hr)

Depth to water table: More than 80 inches

Frequency of flooding: None Frequency of ponding: None

Maximum salinity: Nonsaline (0.1 to 0.3 mmhos/cm)

Available water supply, 0 to 60 inches: Moderate (about 8.7 inches)

Interpretive groups

Land capability classification (irrigated): 3e Land capability classification (nonirrigated): 3e

Hydrologic Soil Group: B

Ecological site: F133BY006TX - Northern Sandy Loam Upland

Hydric soil rating: No

Minor Components

Bowie

Percent of map unit: 5 percent

Landform: Interfluves

Landform position (two-dimensional): Summit Landform position (three-dimensional): Crest

Down-slope shape: Convex Across-slope shape: Linear

Ecological site: F133BY005TX - Loamy Upland

Hydric soil rating: No

Betis

Percent of map unit: 5 percent

Landform: Interfluves

Landform position (two-dimensional): Summit Landform position (three-dimensional): Crest

Down-slope shape: Convex Across-slope shape: Convex

Ecological site: F133BY008TX - Northern Deep Sandy Upland

Hydric soil rating: No

Kirvin

Percent of map unit: 5 percent

Landform: Interfluves

Landform position (two-dimensional): Summit Landform position (three-dimensional): Crest

Down-slope shape: Convex Across-slope shape: Convex

Ecological site: F133BY003TX - Loamy Over Clayey Upland

Hydric soil rating: No

DuC—Dubach fine sandy loam, 1 to 5 percent slopes

Map Unit Setting

National map unit symbol: 2ssx1

Elevation: 160 to 300 feet

Mean annual precipitation: 40 to 62 inches
Mean annual air temperature: 51 to 75 degrees F

Frost-free period: 200 to 250 days

Farmland classification: All areas are prime farmland

Map Unit Composition

Dubach and similar soils: 90 percent Minor components: 10 percent

Estimates are based on observations, descriptions, and transects of the mapunit.

Description of Dubach

Setting

Landform: Stream terraces

Landform position (three-dimensional): Tread

Down-slope shape: Convex Across-slope shape: Convex Parent material: Loamy alluvium

Typical profile

A/E - 0 to 16 inches: fine sandy loam
Bt - 16 to 59 inches: sandy clay loam
Btv - 59 to 80 inches: sandy clay loam

Properties and qualities

Slope: 1 to 5 percent

Depth to restrictive feature: More than 80 inches

Drainage class: Well drained

Runoff class: Low

Capacity of the most limiting layer to transmit water (Ksat): Moderately high to high

(0.60 to 2.00 in/hr)

Depth to water table: About 42 to 60 inches

Frequency of flooding: None Frequency of ponding: None

Available water supply, 0 to 60 inches: High (about 9.1 inches)

Interpretive groups

Land capability classification (irrigated): None specified

Land capability classification (nonirrigated): 3e

Hydrologic Soil Group: B

Ecological site: F133BY012TX - Wet Terrace

Hydric soil rating: No

Minor Components

Bowie

Percent of map unit: 10 percent

Landform: Interfluves

Landform position (two-dimensional): Shoulder, backslope

Landform position (three-dimensional): Side slope

Down-slope shape: Convex Across-slope shape: Linear

Ecological site: F133BY005TX - Loamy Upland

Hydric soil rating: No

EaC—Eastwood fine sandy loam, 1 to 5 percent slopes

Map Unit Setting

National map unit symbol: 2ssx2 Elevation: 150 to 390 feet

Mean annual precipitation: 40 to 62 inches Mean annual air temperature: 52 to 77 degrees F

Frost-free period: 200 to 270 days

Farmland classification: All areas are prime farmland

Map Unit Composition

Eastwood and similar soils: 75 percent

Minor components: 25 percent

Estimates are based on observations, descriptions, and transects of the mapunit.

Description of Eastwood

Setting

Landform: Interfluves

Landform position (two-dimensional): Backslope Landform position (three-dimensional): Side slope

Down-slope shape: Linear Across-slope shape: Linear

Parent material: Clayey marine deposits

Typical profile

A/E - 0 to 9 inches: fine sandy loam

Bt1 - 9 to 22 inches: clay Bt2 - 22 to 64 inches: clay loam BCg - 64 to 80 inches: clay

Properties and qualities

Slope: 1 to 5 percent

Depth to restrictive feature: More than 80 inches

Drainage class: Well drained

Runoff class: Low

Capacity of the most limiting layer to transmit water (Ksat): Moderately low (0.02 to

0.06 in/hr)

Depth to water table: More than 80 inches

Frequency of flooding: None Frequency of ponding: None

Available water supply, 0 to 60 inches: Moderate (about 8.8 inches)

Interpretive groups

Land capability classification (irrigated): None specified

Land capability classification (nonirrigated): 3e

Hydrologic Soil Group: D

Ecological site: F133BY003TX - Loamy Over Clayey Upland

Hydric soil rating: No

Minor Components

Keithville

Percent of map unit: 14 percent Landform: Marine terraces

Landform position (three-dimensional): Tread

Down-slope shape: Convex Across-slope shape: Linear

Ecological site: F133BY005TX - Loamy Upland

Hydric soil rating: No

Timpson

Percent of map unit: 11 percent

Landform: Terraces

Landform position (three-dimensional): Talf Microfeatures of landform position: Mounds

Down-slope shape: Convex Across-slope shape: Linear

Ecological site: F133BY013TX - Terrace

Hydric soil rating: No

GYA—Guyton-lulus complex, 0 to 1 percent slopes, frequently flooded

Map Unit Setting

National map unit symbol: 2ssx9

Elevation: 140 to 360 feet

Mean annual precipitation: 40 to 62 inches
Mean annual air temperature: 52 to 77 degrees F

Frost-free period: 200 to 350 days

Farmland classification: Not prime farmland

Map Unit Composition

Guyton and similar soils: 45 percent lulus and similar soils: 35 percent Minor components: 20 percent

Estimates are based on observations, descriptions, and transects of the mapunit.

Description of Guyton

Setting

Landform: Drainageways

Landform position (three-dimensional): Dip

Down-slope shape: Linear Across-slope shape: Concave Parent material: Loamy alluvium

Typical profile

A/Eg - 0 to 28 inches: silt loam
B/Etg - 28 to 64 inches: silty clay loam
Btg - 64 to 80 inches: silty clay loam

Properties and qualities

Slope: 0 to 1 percent

Depth to restrictive feature: More than 80 inches

Drainage class: Poorly drained

Runoff class: High

Capacity of the most limiting layer to transmit water (Ksat): Moderately low to

moderately high (0.06 to 0.20 in/hr)

Depth to water table: About 0 to 18 inches

Frequency of flooding: Frequent Frequency of ponding: None

Gypsum, maximum content: 5 percent

Maximum salinity: Nonsaline (0.0 to 1.0 mmhos/cm)

Sodium adsorption ratio, maximum: 10.0

Available water supply, 0 to 60 inches: Very high (about 12.2 inches)

Interpretive groups

Land capability classification (irrigated): None specified

Land capability classification (nonirrigated): 5w

Hydrologic Soil Group: C/D

Ecological site: F133BY017TX - Loamy Bottomland

Hydric soil rating: Yes

Description of Iulus

Setting

Landform: Drainageways

Landform position (three-dimensional): Dip

Down-slope shape: Linear Across-slope shape: Concave Parent material: Loamy alluvium

Typical profile

A - 0 to 6 inches: loam

Bw - 6 to 27 inches: fine sandy loam Bg - 27 to 80 inches: fine sandy loam

Properties and qualities

Slope: 0 to 1 percent

Depth to restrictive feature: More than 80 inches

Drainage class: Moderately well drained

Runoff class: Negligible

Capacity of the most limiting layer to transmit water (Ksat): Moderately high to high

(0.57 to 1.98 in/hr)

Depth to water table: About 18 to 48 inches Frequency of flooding: FrequentNone

Frequency of ponding: None

Maximum salinity: Nonsaline to very slightly saline (0.0 to 2.0 mmhos/cm) Available water supply, 0 to 60 inches: Moderate (about 9.0 inches)

Interpretive groups

Land capability classification (irrigated): None specified

Land capability classification (nonirrigated): 5w

Hvdrologic Soil Group: C

Ecological site: F133BY014TX - Creek Bottomland

Hydric soil rating: No

Minor Components

Keithville

Percent of map unit: 10 percent Landform: Marine terraces

Landform position (three-dimensional): Tread

Down-slope shape: Convex Across-slope shape: Linear

Ecological site: F133BY005TX - Loamy Upland

Hydric soil rating: No

Eastwood

Percent of map unit: 10 percent

Landform: Interfluves

Landform position (two-dimensional): Backslope Landform position (three-dimensional): Side slope

Down-slope shape: Linear Across-slope shape: Linear

Ecological site: F133BY003TX - Loamy Over Clayey Upland

Hydric soil rating: No

KeC—Keithville very fine sandy loam, 1 to 5 percent slopes

Map Unit Setting

National map unit symbol: 2r7r9

Elevation: 160 to 560 feet

Mean annual precipitation: 48 to 55 inches Mean annual air temperature: 63 to 64 degrees F

Frost-free period: 215 to 230 days

Farmland classification: All areas are prime farmland

Map Unit Composition

Keithville and similar soils: 90 percent Minor components: 10 percent

Estimates are based on observations, descriptions, and transects of the mapunit.

Description of Keithville

Setting

Landform: Interfluves

Landform position (two-dimensional): Summit

Landform position (three-dimensional): Interfluve, tread

Down-slope shape: Convex Across-slope shape: Linear

Parent material: Loamy alluvium over clayey fluviomarine deposits

Typical profile

A - 0 to 3 inches: very fine sandy loam E - 3 to 11 inches: very fine sandy loam

Bt - 11 to 22 inches: clay loam Bt/E - 22 to 28 inches: clay loam 2Bt/E - 28 to 51 inches: silty clay 2Bt - 51 to 81 inches: silty clay

Properties and qualities

Slope: 1 to 5 percent

Depth to restrictive feature: More than 80 inches

Drainage class: Moderately well drained

Runoff class: High

Capacity of the most limiting layer to transmit water (Ksat): Moderately low (0.02 to

0.06 in/hr)

Depth to water table: About 24 to 36 inches

Frequency of flooding: None Frequency of ponding: None

Maximum salinity: Nonsaline (0.1 to 1.0 mmhos/cm)

Available water supply, 0 to 60 inches: High (about 10.5 inches)

Interpretive groups

Land capability classification (irrigated): 3e Land capability classification (nonirrigated): 3e

Hydrologic Soil Group: C

Ecological site: F133BY005TX - Loamy Upland

Hydric soil rating: No

Minor Components

Eastwood

Percent of map unit: 5 percent

Landform: Interfluves

Landform position (two-dimensional): Summit Landform position (three-dimensional): Interfluve

Down-slope shape: Convex Across-slope shape: Linear

Ecological site: F133BY003TX - Loamy Over Clayey Upland

Hydric soil rating: No

Metcalf

Percent of map unit: 5 percent

Landform: Interfluves

Landform position (two-dimensional): Summit Landform position (three-dimensional): Interfluve

Down-slope shape: Convex Across-slope shape: Linear

Ecological site: F133BY002TX - Seasonally Wet Upland

Hydric soil rating: No

KiD—Kirvin fine sandy loam, 5 to 15 percent slopes

Map Unit Setting

National map unit symbol: 2ssxc

Elevation: 160 to 380 feet

Mean annual precipitation: 40 to 65 inches Mean annual air temperature: 61 to 70 degrees F

Frost-free period: 200 to 320 days

Farmland classification: Not prime farmland

Map Unit Composition

Kirvin and similar soils: 85 percent Minor components: 15 percent

Estimates are based on observations, descriptions, and transects of the mapunit.

Description of Kirvin

Setting

Landform: Interfluves

Landform position (two-dimensional): Backslope Landform position (three-dimensional): Side slope

Down-slope shape: Convex Across-slope shape: Linear

Parent material: Clayey residuum weathered from sandstone and shale

Typical profile

A - 0 to 13 inches: fine sandy loam

Bt1 - 13 to 33 inches: clay Bt2 - 33 to 80 inches: sandy clay

Properties and qualities

Slope: 5 to 15 percent

Depth to restrictive feature: More than 80 inches

Drainage class: Well drained

Runoff class: Low

Capacity of the most limiting layer to transmit water (Ksat): Moderately high (0.20

to 0.57 in/hr)

Depth to water table: More than 80 inches

Frequency of flooding: None Frequency of ponding: None

Available water supply, 0 to 60 inches: Moderate (about 7.5 inches)

Interpretive groups

Land capability classification (irrigated): None specified

Land capability classification (nonirrigated): 3e

Hydrologic Soil Group: C

Ecological site: F133BY003TX - Loamy Over Clayey Upland

Hydric soil rating: No

Minor Components

Bowie

Percent of map unit: 10 percent

Landform: Interfluves

Landform position (two-dimensional): Backslope Landform position (three-dimensional): Side slope

Down-slope shape: Convex Across-slope shape: Linear

Ecological site: F133BY005TX - Loamy Upland

Hydric soil rating: No

Sailes

Percent of map unit: 5 percent

Landform: Interfluves

Landform position (two-dimensional): Backslope Landform position (three-dimensional): Side slope

Down-slope shape: Convex Across-slope shape: Linear

Ecological site: F133BY005TX - Loamy Upland

Hydric soil rating: No

MEA—Metcalf-Timpson complex, 0 to 2 percent slopes

Map Unit Setting

National map unit symbol: 2ssxh Elevation: 150 to 350 feet

Mean annual precipitation: 40 to 62 inches
Mean annual air temperature: 51 to 75 degrees F

Frost-free period: 200 to 270 days

Farmland classification: All areas are prime farmland

Map Unit Composition

Metcalf and similar soils: 55 percent Timpson and similar soils: 35 percent Minor components: 10 percent

Estimates are based on observations, descriptions, and transects of the mapunit.

Description of Metcalf

Setting

Landform: Terraces

Landform position (three-dimensional): Talf

Down-slope shape: Convex Across-slope shape: Linear

Parent material: Loamy alluvium over clayey residuum weathered from sandstone

and shale

Typical profile

A/E - 0 to 10 inches: silt loam

B/Et - 10 to 46 inches: silty clay loam 2Btg - 46 to 80 inches: clay loam

Properties and qualities

Slope: 0 to 2 percent

Depth to restrictive feature: More than 80 inches Drainage class: Somewhat poorly drained

Runoff class: Low

Capacity of the most limiting layer to transmit water (Ksat): Very low to moderately

low (0.00 to 0.06 in/hr)

Depth to water table: About 18 to 30 inches

Frequency of flooding: None Frequency of ponding: None

Available water supply, 0 to 60 inches: High (about 10.3 inches)

Interpretive groups

Land capability classification (irrigated): None specified

Land capability classification (nonirrigated): 2w

Hydrologic Soil Group: C

Ecological site: F133BY002TX - Seasonally Wet Upland

Hydric soil rating: No

Description of Timpson

Setting

Landform: Terraces

Landform position (three-dimensional): Talf Microfeatures of landform position: Mounds

Down-slope shape: Convex Across-slope shape: Linear

Parent material: Loamy alluvium over clayey residuum weathered from sandstone

and shale

Typical profile

A/E - 0 to 21 inches: silt loam Bt - 21 to 56 inches: loam

2Btg - 56 to 80 inches: sandy clay loam

Properties and qualities

Slope: 0 to 2 percent

Depth to restrictive feature: More than 80 inches

Drainage class: Moderately well drained

Runoff class: Very low

Capacity of the most limiting layer to transmit water (Ksat): Moderately high (0.20

to 0.57 in/hr)

Depth to water table: About 30 to 42 inches

Frequency of flooding: None Frequency of ponding: None

Available water supply, 0 to 60 inches: High (about 10.8 inches)

Interpretive groups

Land capability classification (irrigated): None specified

Land capability classification (nonirrigated): 2w

Hydrologic Soil Group: B

Ecological site: F133BY013TX - Terrace

Hydric soil rating: No

Minor Components

Eastwood

Percent of map unit: 10 percent

Landform: Interfluves

Landform position (two-dimensional): Backslope Landform position (three-dimensional): Side slope

Down-slope shape: Linear Across-slope shape: Linear

Ecological site: F133BY003TX - Loamy Over Clayey Upland

Hydric soil rating: No

SaC—Sacul fine sandy loam, 1 to 5 percent slopes

Map Unit Setting

National map unit symbol: 2tnhx

Elevation: 150 to 450 feet

Mean annual precipitation: 42 to 63 inches Mean annual air temperature: 59 to 72 degrees F

Frost-free period: 190 to 259 days

Farmland classification: All areas are prime farmland

Map Unit Composition

Sacul and similar soils: 90 percent Minor components: 10 percent

Estimates are based on observations, descriptions, and transects of the mapunit.

Description of Sacul

Setting

Landform: Interfluves

Landform position (two-dimensional): Summit Landform position (three-dimensional): Head slope

Down-slope shape: Concave Across-slope shape: Linear

Parent material: Clayey fluviomarine deposits

Typical profile

A - 0 to 4 inches: fine sandy loam E - 4 to 12 inches: fine sandy loam

Bt - 12 to 39 inches: clay

Btg - 39 to 53 inches: sandy clay BCg - 53 to 62 inches: clay loam C - 62 to 80 inches: clay loam

Properties and qualities

Slope: 1 to 5 percent

Depth to restrictive feature: More than 80 inches

Drainage class: Moderately well drained

Runoff class: High

Capacity of the most limiting layer to transmit water (Ksat): Moderately low to

moderately high (0.06 to 0.20 in/hr) Depth to water table: About 24 to 39 inches

Frequency of flooding: None Frequency of ponding: None

Maximum salinity: Nonsaline (0.1 to 0.3 mmhos/cm)

Available water supply, 0 to 60 inches: Low (about 5.7 inches)

Interpretive groups

Land capability classification (irrigated): 4e Land capability classification (nonirrigated): 4e

Hydrologic Soil Group: D

Ecological site: F133BY003TX - Loamy Over Clayey Upland

Hydric soil rating: No

Minor Components

Bowie

Percent of map unit: 10 percent

Landform: Interfluves

Landform position (two-dimensional): Summit Landform position (three-dimensional): Interfluve

Down-slope shape: Linear Across-slope shape: Concave

Ecological site: F133BY005TX - Loamy Upland

Hydric soil rating: No

SeC—Sailes fine sandy loam, 1 to 5 percent slopes

Map Unit Setting

National map unit symbol: 2ssxv

Elevation: 190 to 380 feet

Mean annual precipitation: 45 to 65 inches Mean annual air temperature: 61 to 70 degrees F

Frost-free period: 190 to 320 days

Farmland classification: All areas are prime farmland

Map Unit Composition

Sailes and similar soils: 90 percent Minor components: 10 percent

Estimates are based on observations, descriptions, and transects of the mapunit.

Description of Sailes

Setting

Landform: Interfluves

Landform position (two-dimensional): Summit, shoulder

Landform position (three-dimensional): Crest

Down-slope shape: Convex Across-slope shape: Convex

Parent material: Loamy alluvium and/or marine deposits

Typical profile

A - 0 to 7 inches: fine sandy loam
E - 7 to 15 inches: fine sandy loam
Bt - 15 to 80 inches: sandy clay loam

Properties and qualities

Slope: 1 to 5 percent

Depth to restrictive feature: More than 80 inches

Drainage class: Well drained

Runoff class: Low

Capacity of the most limiting layer to transmit water (Ksat): Moderately high to high

(0.60 to 2.00 in/hr)

Depth to water table: More than 80 inches

Frequency of flooding: None Frequency of ponding: None

Available water supply, 0 to 60 inches: Moderate (about 8.7 inches)

Interpretive groups

Land capability classification (irrigated): None specified

Land capability classification (nonirrigated): 3e

Hydrologic Soil Group: B

Ecological site: F133BY005TX - Loamy Upland

Hydric soil rating: No

Minor Components

Sacul

Percent of map unit: 10 percent

Landform: Interfluves

Landform position (two-dimensional): Shoulder, summit

Landform position (three-dimensional): Crest

Down-slope shape: Convex Across-slope shape: Linear

Ecological site: F133BY003TX - Loamy Over Clayey Upland

Hydric soil rating: No

SeE—Sailes fine sandy loam, 5 to 12 percent slopes

Map Unit Setting

National map unit symbol: 2ssxw

Elevation: 180 to 360 feet

Mean annual precipitation: 40 to 65 inches
Mean annual air temperature: 61 to 70 degrees F

Frost-free period: 200 to 320 days

Farmland classification: Not prime farmland

Map Unit Composition

Sailes and similar soils: 81 percent *Minor components*: 19 percent

Estimates are based on observations, descriptions, and transects of the mapunit.

Description of Sailes

Setting

Landform: Interfluves

Landform position (two-dimensional): Backslope Landform position (three-dimensional): Side slope

Down-slope shape: Convex Across-slope shape: Linear

Parent material: Loamy alluvium and/or marine deposits

Typical profile

A - 0 to 4 inches: fine sandy loam
E - 4 to 20 inches: fine sandy loam
Bt - 20 to 80 inches: sandy clay loam

Properties and qualities

Slope: 5 to 12 percent

Depth to restrictive feature: More than 80 inches

Drainage class: Well drained Runoff class: Medium

Capacity of the most limiting layer to transmit water (Ksat): Moderately high to high

(0.60 to 2.00 in/hr)

Depth to water table: More than 80 inches

Frequency of flooding: None Frequency of ponding: None

Available water supply, 0 to 60 inches: Moderate (about 8.6 inches)

Interpretive groups

Land capability classification (irrigated): None specified

Land capability classification (nonirrigated): 6e

Hydrologic Soil Group: B

Ecological site: F133BY005TX - Loamy Upland

Hydric soil rating: No

Minor Components

Betis

Percent of map unit: 12 percent

Landform: Interfluves

Landform position (two-dimensional): Shoulder, summit

Landform position (three-dimensional): Crest

Down-slope shape: Convex Across-slope shape: Convex

Ecological site: F133BY008TX - Northern Deep Sandy Upland

Hydric soil rating: No

Eastwood

Percent of map unit: 7 percent

Landform: Interfluves

Landform position (two-dimensional): Backslope Landform position (three-dimensional): Side slope

Down-slope shape: Linear Across-slope shape: Linear

Ecological site: F133BY003TX - Loamy Over Clayey Upland

Hydric soil rating: No

WTA—Wrightsville-Timpson complex, 0 to 1 percent slopes

Map Unit Setting

National map unit symbol: 2ssyj

Elevation: 150 to 360 feet

Mean annual precipitation: 42 to 60 inches Mean annual air temperature: 61 to 70 degrees F

Frost-free period: 200 to 300 days

Farmland classification: All areas are prime farmland

Map Unit Composition

Wrightsville and similar soils: 55 percent Timpson and similar soils: 35 percent

Minor components: 10 percent

Estimates are based on observations, descriptions, and transects of the mapunit.

Description of Wrightsville

Setting

Landform: Terraces

Landform position (three-dimensional): Tread

Down-slope shape: Concave Across-slope shape: Linear

Parent material: Silty over clayey alluvium

Typical profile

A - 0 to 3 inches: silt loam Eg - 3 to 20 inches: silt loam

2Btg - 20 to 83 inches: silty clay loam

Properties and qualities

Slope: 0 to 1 percent

Depth to restrictive feature: More than 80 inches

Drainage class: Poorly drained

Runoff class: High

Capacity of the most limiting layer to transmit water (Ksat): Moderately low (0.02 to

0.06 in/hr)

Depth to water table: About 5 to 12 inches

Frequency of flooding: None Frequency of ponding: None

Available water supply, 0 to 60 inches: High (about 11.2 inches)

Interpretive groups

Land capability classification (irrigated): None specified

Land capability classification (nonirrigated): 3w

Hydrologic Soil Group: D

Ecological site: F133BY012TX - Wet Terrace

Hydric soil rating: Yes

Description of Timpson

Setting

Landform: Terraces

Landform position (three-dimensional): Tread Microfeatures of landform position: Mounds

Down-slope shape: Convex Across-slope shape: Linear

Parent material: Loamy alluvium over clayey residuum weathered from sandstone

and shale

Typical profile

A/E - 0 to 21 inches: silt loam Bt - 21 to 56 inches: loam

2Btg - 56 to 80 inches: sandy clay loam

Properties and qualities

Slope: 0 to 1 percent

Depth to restrictive feature: More than 80 inches

Drainage class: Moderately well drained

Runoff class: Negligible

Capacity of the most limiting layer to transmit water (Ksat): Moderately high (0.20

to 0.57 in/hr)

Depth to water table: About 30 to 42 inches

Frequency of flooding: None Frequency of ponding: None

Available water supply, 0 to 60 inches: High (about 10.8 inches)

Interpretive groups

Land capability classification (irrigated): None specified

Land capability classification (nonirrigated): 2w

Hydrologic Soil Group: B

Ecological site: F133BY013TX - Terrace

Hydric soil rating: No

Minor Components

Gore

Percent of map unit: 6 percent

Landform: Terraces

Landform position (three-dimensional): Tread

Down-slope shape: Convex Across-slope shape: Linear

Ecological site: F133BY003TX - Loamy Over Clayey Upland

Hydric soil rating: No

Ashford

Percent of map unit: 4 percent

Landform: Terraces

Landform position (three-dimensional): Tread

Down-slope shape: Linear Across-slope shape: Linear

Ecological site: F133BY001TX - Depression

Hydric soil rating: Yes

Soil Information for All Uses

Suitabilities and Limitations for Use

The Suitabilities and Limitations for Use section includes various soil interpretations displayed as thematic maps with a summary table for the soil map units in the selected area of interest. A single value or rating for each map unit is generated by aggregating the interpretive ratings of individual map unit components. This aggregation process is defined for each interpretation.

Land Classifications

Land Classifications are specified land use and management groupings that are assigned to soil areas because combinations of soil have similar behavior for specified practices. Most are based on soil properties and other factors that directly influence the specific use of the soil. Example classifications include ecological site classification, farmland classification, irrigated and nonirrigated land capability classification, and hydric rating.

Hydric Rating by Map Unit

This rating indicates the percentage of map units that meets the criteria for hydric soils. Map units are composed of one or more map unit components or soil types, each of which is rated as hydric soil or not hydric. Map units that are made up dominantly of hydric soils may have small areas of minor nonhydric components in the higher positions on the landform, and map units that are made up dominantly of nonhydric soils may have small areas of minor hydric components in the lower positions on the landform. Each map unit is rated based on its respective components and the percentage of each component within the map unit.

The thematic map is color coded based on the composition of hydric components. The five color classes are separated as 100 percent hydric components, 66 to 99 percent hydric components, 33 to 65 percent hydric components, 1 to 32 percent hydric components, and less than one percent hydric components.

In Web Soil Survey, the Summary by Map Unit table that is displayed below the map pane contains a column named 'Rating'. In this column the percentage of each map unit that is classified as hydric is displayed.

Hydric soils are defined by the National Technical Committee for Hydric Soils (NTCHS) as soils that formed under conditions of saturation, flooding, or ponding long enough during the growing season to develop anaerobic conditions in the upper part (Federal Register, 1994). Under natural conditions, these soils are either saturated or inundated long enough during the growing season to support the growth and reproduction of hydrophytic vegetation.

The NTCHS definition identifies general soil properties that are associated with wetness. In order to determine whether a specific soil is a hydric soil or nonhydric soil, however, more specific information, such as information about the depth and duration of the water table, is needed. Thus, criteria that identify those estimated soil properties unique to hydric soils have been established (Federal Register, 2002). These criteria are used to identify map unit components that normally are associated with wetlands. The criteria used are selected estimated soil properties that are described in "Soil Taxonomy" (Soil Survey Staff, 1999) and "Keys to Soil Taxonomy" (Soil Survey Staff, 2006) and in the "Soil Survey Manual" (Soil Survey Division Staff, 1993).

If soils are wet enough for a long enough period of time to be considered hydric, they should exhibit certain properties that can be easily observed in the field. These visible properties are indicators of hydric soils. The indicators used to make onsite determinations of hydric soils are specified in "Field Indicators of Hydric Soils in the United States" (Hurt and Vasilas, 2006).

References:

Federal Register. July 13, 1994. Changes in hydric soils of the United States.

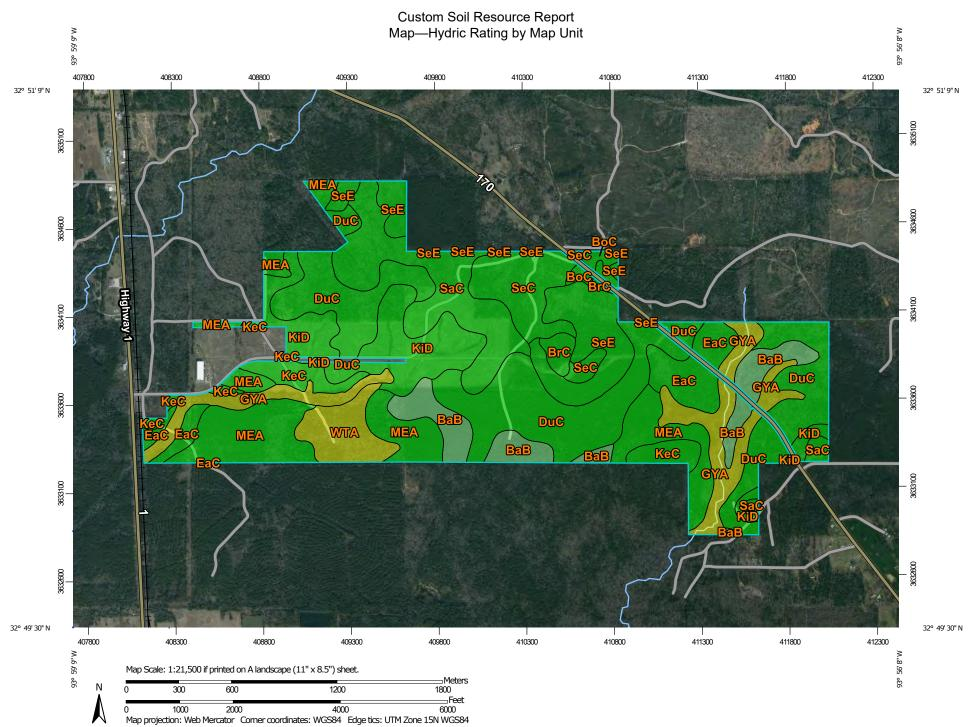
Federal Register. September 18, 2002. Hydric soils of the United States.

Hurt, G.W., and L.M. Vasilas, editors. Version 6.0, 2006. Field indicators of hydric soils in the United States.

Soil Survey Division Staff. 1993. Soil survey manual. Soil Conservation Service. U.S. Department of Agriculture Handbook 18.

Soil Survey Staff. 1999. Soil taxonomy: A basic system of soil classification for making and interpreting soil surveys. 2nd edition. Natural Resources Conservation Service. U.S. Department of Agriculture Handbook 436.

Soil Survey Staff. 2006. Keys to soil taxonomy. 10th edition. U.S. Department of Agriculture, Natural Resources Conservation Service.



MAP LEGEND MAP INFORMATION Area of Interest (AOI) The soil surveys that comprise your AOI were mapped at Transportation 1:24.000. Area of Interest (AOI) Rails Soils Interstate Highways Please rely on the bar scale on each map sheet for map Soil Rating Polygons measurements. **US Routes** Hydric (100%) Major Roads Source of Map: Natural Resources Conservation Service Hydric (66 to 99%) Web Soil Survey URL: Local Roads \sim Hydric (33 to 65%) Coordinate System: Web Mercator (EPSG:3857) Background Hydric (1 to 32%) Aerial Photography Maps from the Web Soil Survey are based on the Web Mercator Not Hydric (0%) projection, which preserves direction and shape but distorts distance and area. A projection that preserves area, such as the Not rated or not available Albers equal-area conic projection, should be used if more accurate calculations of distance or area are required. Soil Rating Lines Hydric (100%) This product is generated from the USDA-NRCS certified data as Hydric (66 to 99%) of the version date(s) listed below. Hydric (33 to 65%) Soil Survey Area: Caddo Parish, Louisiana Hydric (1 to 32%) Survey Area Data: Version 13, Jun 4, 2020 Not Hydric (0%) Soil map units are labeled (as space allows) for map scales Not rated or not available 1:50,000 or larger. **Soil Rating Points** Date(s) aerial images were photographed: Dec 4, 2019—Dec Hydric (100%) 12, 2019 Hydric (66 to 99%) Hydric (33 to 65%) The orthophoto or other base map on which the soil lines were compiled and digitized probably differs from the background Hydric (1 to 32%) imagery displayed on these maps. As a result, some minor shifting of map unit boundaries may be evident. Not Hydric (0%) Not rated or not available **Water Features** Streams and Canals

Table—Hydric Rating by Map Unit

Map unit symbol	Map unit name	Rating	Acres in AOI	Percent of AOI
ВаВ	Bernaldo fine sandy loam, 0 to 3 percent slopes	10	65.3	6.7%
ВоС	Bowie fine sandy loam, 1 to 5 percent slopes	0	6.5	0.7%
BrC	Briley loamy fine sand, 1 to 5 percent slopes	0	11.2	1.2%
DuC	Dubach fine sandy loam, 1 to 5 percent slopes	0	235.5	24.1%
EaC	Eastwood fine sandy loam, 1 to 5 percent slopes	0	47.3	4.9%
GYA	Guyton-Iulus complex, 0 to 1 percent slopes , frequently flooded	45	82.3	8.4%
KeC	Keithville very fine sandy loam, 1 to 5 percent slopes	0	34.1	3.5%
KiD	Kirvin fine sandy loam, 5 to 15 percent slopes	0	95.5	9.8%
MEA	Metcalf-Timpson complex, 0 to 2 percent slopes	0	132.4	13.6%
SaC	Sacul fine sandy loam, 1 to 5 percent slopes	0	101.0	10.3%
SeC	Sailes fine sandy loam, 1 to 5 percent slopes	0	54.9	5.6%
SeE	Sailes fine sandy loam, 5 to 12 percent slopes	0	73.8	7.6%
WTA	Wrightsville-Timpson complex, 0 to 1 percent slopes	59	35.9	3.7%
Totals for Area of Interest			975.7	100.0%

Rating Options—Hydric Rating by Map Unit

Aggregation Method: Percent Present

Aggregation is the process by which a set of component attribute values is reduced to a single value that represents the map unit as a whole.

A map unit is typically composed of one or more "components". A component is either some type of soil or some nonsoil entity, e.g., rock outcrop. For the attribute being aggregated, the first step of the aggregation process is to derive one attribute value for each of a map unit's components. From this set of component attributes, the next step of the aggregation process derives a single value that represents the

map unit as a whole. Once a single value for each map unit is derived, a thematic map for soil map units can be rendered. Aggregation must be done because, on any soil map, map units are delineated but components are not.

For each of a map unit's components, a corresponding percent composition is recorded. A percent composition of 60 indicates that the corresponding component typically makes up approximately 60% of the map unit. Percent composition is a critical factor in some, but not all, aggregation methods.

The aggregation method "Percent Present" returns the cumulative percent composition of all components of a map unit for which a certain condition is true. For example, attribute "Hydric Rating by Map Unit" returns the cumulative percent composition of all components of a map unit where the corresponding hydric rating is "Yes". Conditions may be simple or complex. At runtime, the user may be able to specify all, some or none of the conditions in question.

Component Percent Cutoff: None Specified

Components whose percent composition is below the cutoff value will not be considered. If no cutoff value is specified, all components in the database will be considered. The data for some contrasting soils of minor extent may not be in the database, and therefore are not considered.

Tie-break Rule: Lower

The tie-break rule indicates which value should be selected from a set of multiple candidate values, or which value should be selected in the event of a percent composition tie.

References

American Association of State Highway and Transportation Officials (AASHTO). 2004. Standard specifications for transportation materials and methods of sampling and testing. 24th edition.

American Society for Testing and Materials (ASTM). 2005. Standard classification of soils for engineering purposes. ASTM Standard D2487-00.

Cowardin, L.M., V. Carter, F.C. Golet, and E.T. LaRoe. 1979. Classification of wetlands and deep-water habitats of the United States. U.S. Fish and Wildlife Service FWS/OBS-79/31.

Federal Register. July 13, 1994. Changes in hydric soils of the United States.

Federal Register. September 18, 2002. Hydric soils of the United States.

Hurt, G.W., and L.M. Vasilas, editors. Version 6.0, 2006. Field indicators of hydric soils in the United States.

National Research Council. 1995. Wetlands: Characteristics and boundaries.

Soil Survey Division Staff. 1993. Soil survey manual. Soil Conservation Service. U.S. Department of Agriculture Handbook 18. http://www.nrcs.usda.gov/wps/portal/nrcs/detail/national/soils/?cid=nrcs142p2 054262

Soil Survey Staff. 1999. Soil taxonomy: A basic system of soil classification for making and interpreting soil surveys. 2nd edition. Natural Resources Conservation Service, U.S. Department of Agriculture Handbook 436. http://www.nrcs.usda.gov/wps/portal/nrcs/detail/national/soils/?cid=nrcs142p2 053577

Soil Survey Staff. 2010. Keys to soil taxonomy. 11th edition. U.S. Department of Agriculture, Natural Resources Conservation Service. http://www.nrcs.usda.gov/wps/portal/nrcs/detail/national/soils/?cid=nrcs142p2 053580

Tiner, R.W., Jr. 1985. Wetlands of Delaware. U.S. Fish and Wildlife Service and Delaware Department of Natural Resources and Environmental Control, Wetlands Section.

United States Army Corps of Engineers, Environmental Laboratory. 1987. Corps of Engineers wetlands delineation manual. Waterways Experiment Station Technical Report Y-87-1.

United States Department of Agriculture, Natural Resources Conservation Service. National forestry manual. http://www.nrcs.usda.gov/wps/portal/nrcs/detail/soils/home/?cid=nrcs142p2 053374

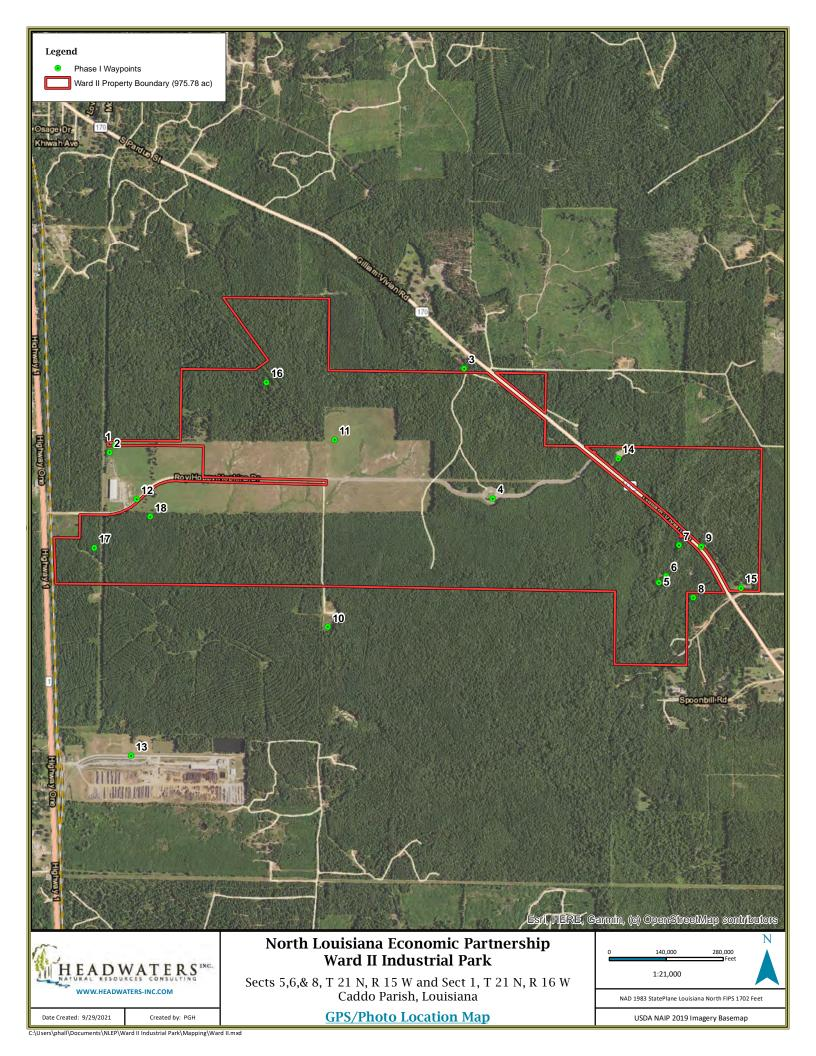
United States Department of Agriculture, Natural Resources Conservation Service. National range and pasture handbook. http://www.nrcs.usda.gov/wps/portal/nrcs/detail/national/landuse/rangepasture/?cid=stelprdb1043084

United States Department of Agriculture, Natural Resources Conservation Service. National soil survey handbook, title 430-VI. http://www.nrcs.usda.gov/wps/portal/nrcs/detail/soils/scientists/?cid=nrcs142p2_054242

United States Department of Agriculture, Natural Resources Conservation Service. 2006. Land resource regions and major land resource areas of the United States, the Caribbean, and the Pacific Basin. U.S. Department of Agriculture Handbook 296. http://www.nrcs.usda.gov/wps/portal/nrcs/detail/national/soils/?cid=nrcs142p2_053624

United States Department of Agriculture, Soil Conservation Service. 1961. Land capability classification. U.S. Department of Agriculture Handbook 210. http://www.nrcs.usda.gov/Internet/FSE_DOCUMENTS/nrcs142p2_052290.pdf

SITE PHOTOGRAPHS





North Louisiana Economic Partnership Ward II Industrial Park Caddo Parish, Louisiana

GPS Point/Photo Locations

Waypoint #	Latitude N(decimal degrees)	Longitude W(decimal degrees)	Photo #
1	32.840544	-93.978225	1-6
2	32.840205	-93.978540	7-8
3	32.844650	-93.957564	9-11
4	32.838161	-93.955764	12-14
5	32.834044	-93.945839	15-17
6	32.834381	-93.945403	18
7	32.835931	-93.944678	19
8	32.833314	-93.943778	20
9	32.835881	-93.943347	21
10	32.831606	-93.965444	22-25
11	32.840986	-93.965192	26-28
12	32.837881	-93.976894	29-30
13	32.825017	-93.977014	31-34
14	32.840247	-93.948361	35-36
15	32.833836	-93.940967	37-38
16	32.843821	-93.969280	39
17	32.835413	-93.979365	40
18	32.837002	-93.976071	41

WAYPOINT #1

PHOTOGRAPH #1



Pile of debris on the far west side of the site, just north of the electrical business. It appears to be sheet metal siding/roofing left over from when they built the adjacent building (Allen's Electric Motor Services, Inc.).

WAYPOINT #1

PHOTOGRAPH #2



Additional photo of sheet metal siding.

WAYPOINT #1

PHOTOGRAPH #3



Photo of metal panels located on the far west side of the site.

WAYPOINT #1

PHOTOGRAPH #4



Additional view of sheet metal siding/roofing.

WAYPOINT #1

PHOTOGRAPH #5



Close up view of sheet metal.

WAYPOINT #1

PHOTOGRAPH #6



Additional photo of sheet metal panels.

WAYPOINT #2

PHOTOGRAPH #7



Large aboveground storage tank, presumably to hold water, located on its side.

WAYPOINT #2

PHOTOGRAPH #8



Additional view of aboveground storage tank.

WAYPOINT #3

PHOTOGRAPH #9



Old shop and boats located on an adjoining property to the north along LA Highway 170. None appeared to have any motors on them.

WAYPOINT #3

PHOTOGRAPH #10



Additional view of old boats.

WAYPOINT #3

PHOTOGRAPH #11



Another view of old boats located on adjoining property to the north.

WAYPOINT #4

PHOTOGRAPH #12



Cemetery located in the central portion of the subject property.

WAYPOINT #4

PHOTOGRAPH #13



Additional view of cemetery located along Roy "Hoppy" Hopkins Drive.

WAYPOINT #4

PHOTOGRAPH #14



Cemetery denoted as Hancock Cemetery on USGS quadrangle map.

WAYPOINT #5

PHOTOGRAPH #15



Oil derrick pump located in the southeastern portion of the site.

WAYPOINT #5

PHOTOGRAPH #16



Additional view of oil derrick pump located in the southeastern portion of the site.

WAYPOINT #5

PHOTOGRAPH #17



Oil well owned by Nathan Hale Oil Company. Humble D 1 Serial # 113147 located in Section 5, Township 21 North, Range 15 West.

WAYPOINT #6

PHOTOGRAPH #18



Stained soil associated with oil well in southeastern portion of subject property.

WAYPOINT #7

PHOTOGRAPH #19



Oil well owned by Nathan Hale Oil Company. Humble D 2 Serial # 114873 located in Section 5, Township 21 North, Range 15 West.

WAYPOINT #8

PHOTOGRAPH #20



Oil well owned by Nathan Hale Oil Company. Caldwell # 4 Serial No. 106804 located in Section 8, Township 21 North, Range 15 West, Caddo Pine Island Field.

WAYPOINT #9

PHOTOGRAPH #21



Oil well owned by Nathan Hale Oil Company. Exxon 3 Serial # 202480 located in Section 5, Township 21 North, Range 15 West.

WAYPOINT #10

PHOTOGRAPH #22



Well pad associated with a dry and plugged well Chevron USA Inc 7 Well # 1, located just south of the subject property on an adjoining property.

WAYPOINT #10

PHOTOGRAPH #23



Additional view of well pad associated with a dry and plugged well.

WAYPOINT #10

PHOTOGRAPH #24



Another view of dry and plugged well pad.

WAYPOINT #10

PHOTOGRAPH #25



Well pad located just south of the subject property on adjoining property.

WAYPOINT #11

PHOTOGRAPH #26



General habitat within the western portion of the subject property. This area has been cleared for future industrial development.

WAYPOINT #11

PHOTOGRAPH #27



Another view of cleared habitat in western portion of subject property.

WAYPOINT #11

PHOTOGRAPH #28



Additional photo of western portion of subject property which has been cleared.

WAYPOINT #12

PHOTOGRAPH #29



Adjacent business to the west (Allen's Electric Motor Services, Inc.)

WAYPOINT #12

PHOTOGRAPH #30



Front view of Allen's Electric Motor Services, Inc.

WAYPOINT #13

PHOTOGRAPH #31



Superior Tie & Timber located 0.572 miles south of the subject property.

WAYPOINT #13

PHOTOGRAPH #32



Additional view of Superior Tie & Timber, an archived Superfund site.

WAYPOINT #13

PHOTOGRAPH #33



Another view of Superior Tie & Timber along the Kansas City Southern railroad.

WAYPOINT #13

PHOTOGRAPH #34



Tank Battery at Superior Tie & Timber.

WAYPOINT #14

PHOTOGRAPH #35



Photo of an old well pad (Blackstone Minerals Well #1) located on the subject property.

WAYPOINT #14

PHOTOGRAPH #36



Another photo of old well pad along north property boundary.

Ward II Industrial Park Caddo Parish, Louisiana

WAYPOINT #15

PHOTOGRAPH #37



Nathan Hale Oil Company Exxon Lease Tank Battery located in the southeast corner of the site.

WAYPOINT #15

PHOTOGRAPH #38



Oil well owned by Nathan Hale Oil Company. Exxon # 1 Serial No. 206358.

Ward II Industrial Park Caddo Parish, Louisiana

WAYPOINT #16

PHOTOGRAPH #39



View to the southwest depicting the forested upland habitat observed within the north portion of this parcel.

WAYPOINT #17

PHOTOGRAPH #40



View to the north depicting the upland habitat observed within the existing transmission line right-of-way that transects the southwest parcel.

Ward II Industrial Park Caddo Parish, Louisiana

WAYPOINT #18

PHOTOGRAPH #41



View to the west depicting the forested upland habitat observed within this parcel.

HISTORICAL RESEARCH DOCUMENTATION

Ward II Industrial Park Roy Hoppy Hopkins Drive Vivian, LA 71082

Inquiry Number: 6590116.3

July 23, 2021

Certified Sanborn® Map Report



Certified Sanborn® Map Report

07/23/21

Site Name: Client Name:

Ward II Industrial Park Headwaters Inc.
Roy Hoppy Hopkins Drive PO Box 2836

Vivian, LA 71082 Ridgeland, MS 39158-0000

EDR Inquiry # 6590116.3 Contact: Pamela Hall



The Sanborn Library has been searched by EDR and maps covering the target property location as provided by Headwaters Inc. were identified for the years listed below. The Sanborn Library is the largest, most complete collection of fire insurance maps. The collection includes maps from Sanborn, Bromley, Perris & Browne, Hopkins, Barlow, and others. Only Environmental Data Resources Inc. (EDR) is authorized to grant rights for commercial reproduction of maps by the Sanborn Library LLC, the copyright holder for the collection. Results can be authenticated by visiting www.edrnet.com/sanborn.

The Sanborn Library is continually enhanced with newly identified map archives. This report accesses all maps in the collection as of the day this report was generated.

Certified Sanborn Results:

Certification # CD5D-489B-B6D9

PO # North Louisiana Economic Part

Project Ward II Industrial Park

UNMAPPED PROPERTY

This report certifies that the complete holdings of the Sanborn Library, LLC collection have been searched based on client supplied target property information, and fire insurance maps covering the target property were not found.



Sanborn® Library search results

Certification #: CD5D-489B-B6D9

The Sanborn Library includes more than 1.2 million fire insurance maps from Sanborn, Bromley, Perris & Browne, Hopkins, Barlow and others which track historical property usage in approximately 12,000 American cities and towns. Collections searched:

✓ Library of Congress

University Publications of America

EDR Private Collection

The Sanborn Library LLC Since 1866™

Limited Permission To Make Copies

Headwaters Inc. (the client) is permitted to make up to FIVE photocopies of this Sanborn Map transmittal and each fire insurance map accompanying this report solely for the limited use of its customer. No one other than the client is authorized to make copies. Upon request made directly to an EDR Account Executive, the client may be permitted to make a limited number of additional photocopies. This permission is conditioned upon compliance by the client, its customer and their agents with EDR's copyright policy; a copy of which is available upon request.

Disclaimer - Copyright and Trademark Notice

This Report contains certain information obtained from a variety of public and other sources reasonably available to Environmental Data Resources, Inc. It cannot be concluded from this Report that coverage information for the target and surrounding properties does not exist from other sources. NO WARRANTY EXPRESSED OR IMPLIED, IS MADE WHATSOEVER IN CONNECTION WITH THIS REPORT. ENVIRONMENTAL DATA RESOURCES, INC. SPECIFICALLY DISCLAIMS THE MAKING OF ANY SUCH WARRANTIES, INCLUDING WITHOUT LIMITATION, MERCHANTABILITY OR FITNESS FOR A PARTICULAR USE OR PURPOSE. ALL RISK IS ASSUMED BY THE USER. IN NO EVENT SHALL ENVIRONMENTAL DATA RESOURCES, INC. BE LIABLE TO ANYONE, WHETHER ARISING OUT OF ERRORS OR OMISSIONS, NEGLIGENCE, ACCIDENT OR ANY OTHER CAUSE, FOR ANY LOSS OF DAMAGE, INCLUDING, WITHOUT LIMITATION, SPECIAL, INCIDENTAL, CONSEQUENTIAL, OR EXEMPLARY DAMAGES. ANY LIABILITY ON THE PART OF ENVIRONMENTAL DATA RESOURCES, INC. IS STRICTLY LIMITED TO A REFUND OF THE AMOUNT PAID FOR THIS REPORT. Purchaser accepts this Report "AS IS". Any analyses, estimates, ratings, environmental risk levels or risk codes provided in this Report are provided for illustrative purposes only, and are not intended to provide, nor should they be interpreted as providing any facts regarding, or prediction or forecast of, any environmental risk for any property. Only a Phase I Environmental Site Assessment performed by an environmental professional can provide information regarding the environmental risk for any property. Additionally, the information provided in this Report is not to be construed as legal advice.

Copyright 2021 by Environmental Data Resources, Inc. All rights reserved. Reproduction in any media or format, in whole or in part, of any report or map of Environmental Data Resources, Inc., or its affiliates, is prohibited without prior written permission.

EDR and its logos (including Sanborn and Sanborn Map) are trademarks of Environmental Data Resources, Inc. or its affiliates. All other trademarks used herein are the property of their respective owners.

Ward II Industrial Park

Roy Hoppy Hopkins Drive Vivian, LA 71082

Inquiry Number: 6590116.5

July 23, 2021

The EDR Aerial Photo Decade Package



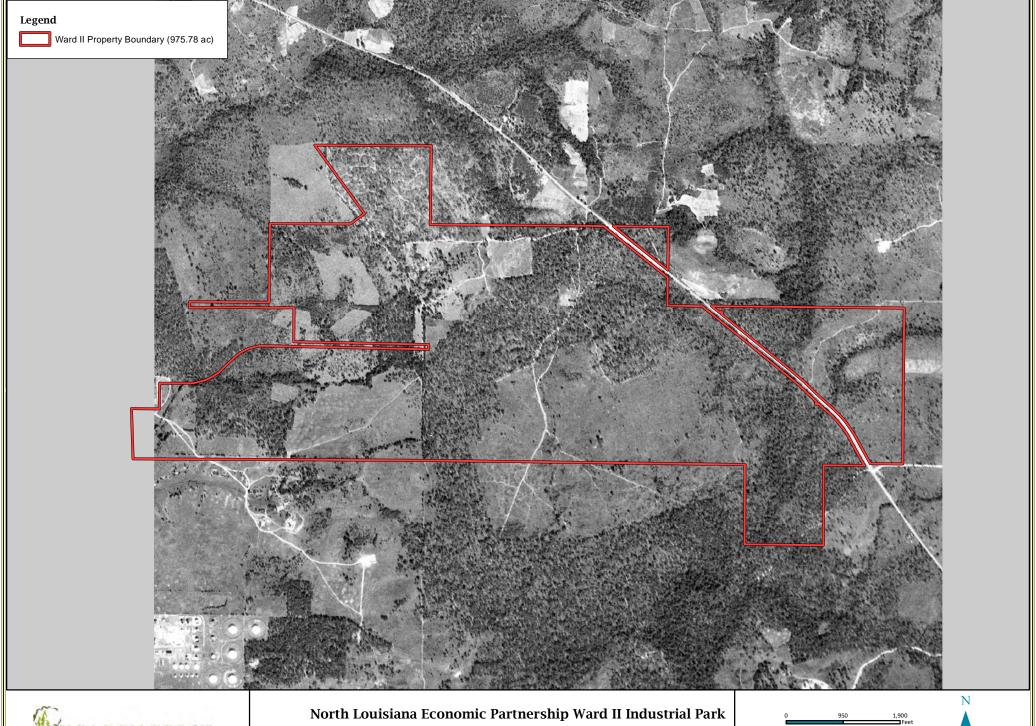
Date EDR Searched Historical Sources:

Aerial Photography July 23, 2021

Target Property:

Roy Hoppy Hopkins Drive Vivian, LA 71082

<u>Year</u> 1949	Scale Aerial Photograph. Scale: 1"=1600'	<i>Details</i> Flight Year: 1949	<u>Source</u> USGS
1957	Aerial Photograph. Scale: 1"=1600'	Flight Year: 1957	USGS
1970	Aerial Photograph. Scale: 1"=1600'	Flight Year: 1970	USGS
1975	Aerial Photograph. Scale: 1"=1600'	Flight Year: 1975	USGS
1985	Aerial Photograph. Scale: 1"=1600'	Flight Year: 1985	USGS
1989	Aerial Photograph. Scale: 1"=1600'	Flight Year: 1989	USGS/DOQQ
1998	Aerial Photograph. Scale: 1"=1600'	Flight Year: 1998	USGS/DOQQ
2004	Aerial Photograph. Scale: 1"=1600'	Flight Year: 2004	USGS/DOQQ
2007	Aerial Photograph. Scale: 1"=1600'	Flight Year: 2007	USGS/NAIP
2010	Aerial Photograph. Scale: 1"=1600'	Flight Year: 2010	USGS/NAIP
2013	Aerial Photograph. Scale: 1"=1600'	Flight Year: 2013	USGS/NAIP
2017	Aerial Photograph. Scale: 1"=1600'	Flight Year: 2017	USGS/NAIP



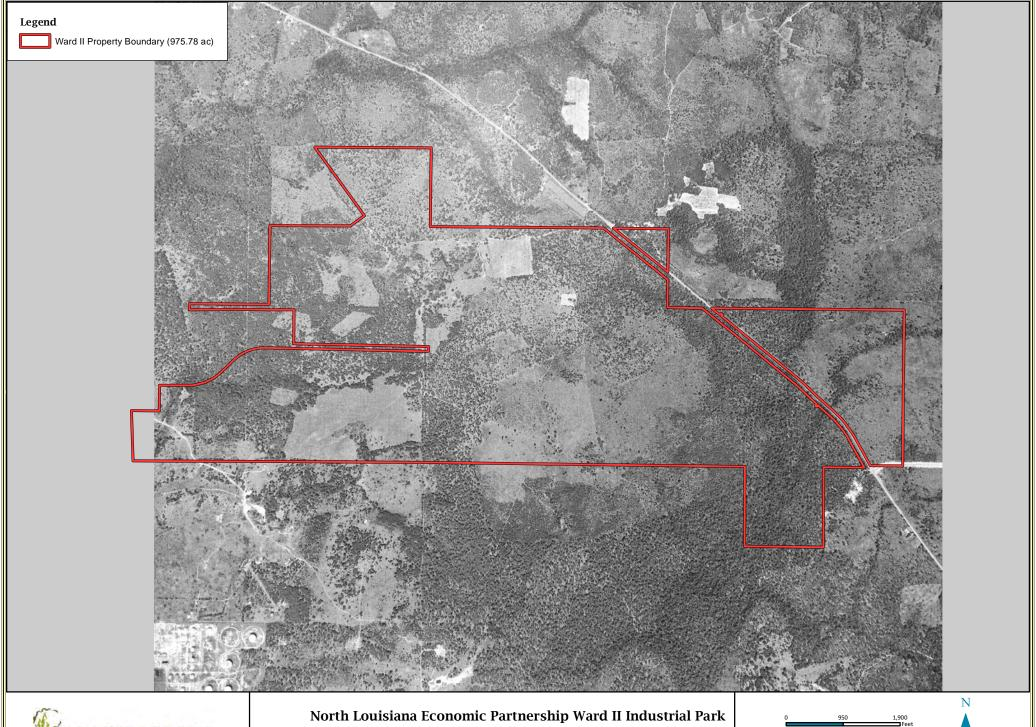


Historical Aerial Photo: Year 1949




NAD 1983 StatePlane Louisiana North FIPS 1702 Feet

USGS 1949 Imagery





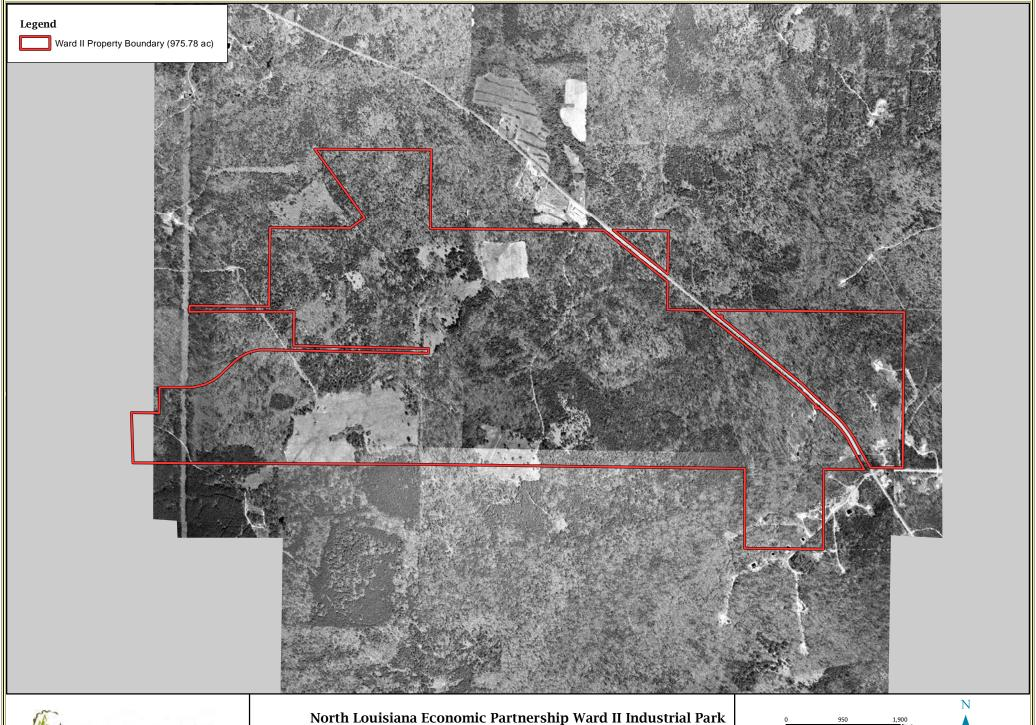
Historical Aerial Photo: Year 1957






NAD 1983 StatePlane Louisiana North FIPS 1702 Feet

USGS 1957 Imagery



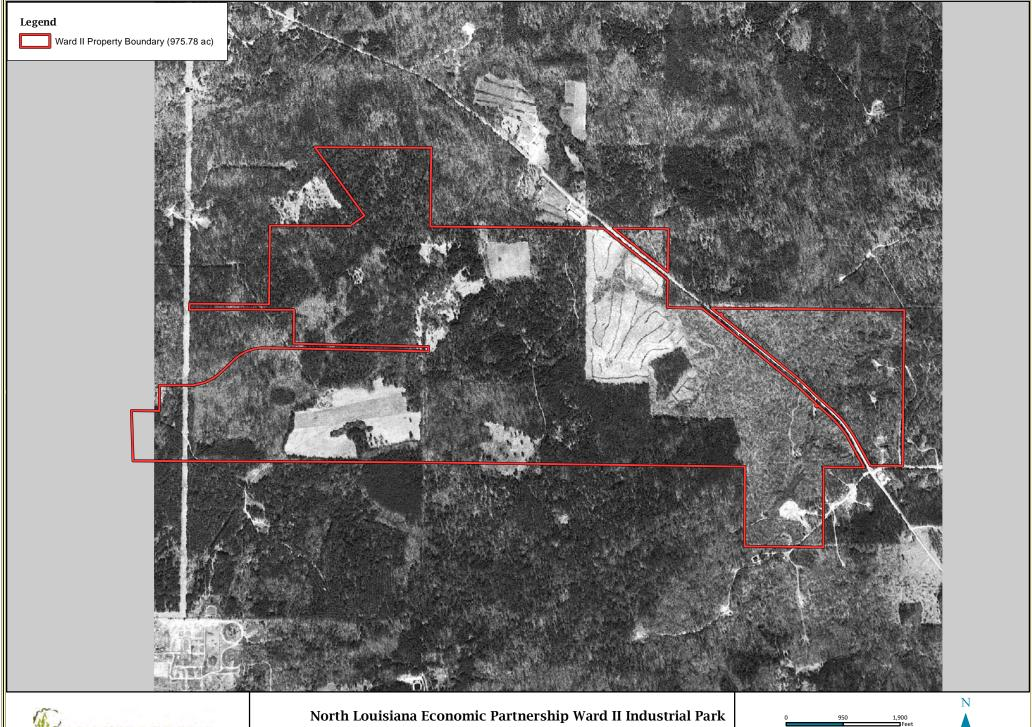


Historical Aerial Photo: Year 1970




NAD 1983 StatePlane Louisiana North FIPS 1702 Feet

USGS 1970 Imagery





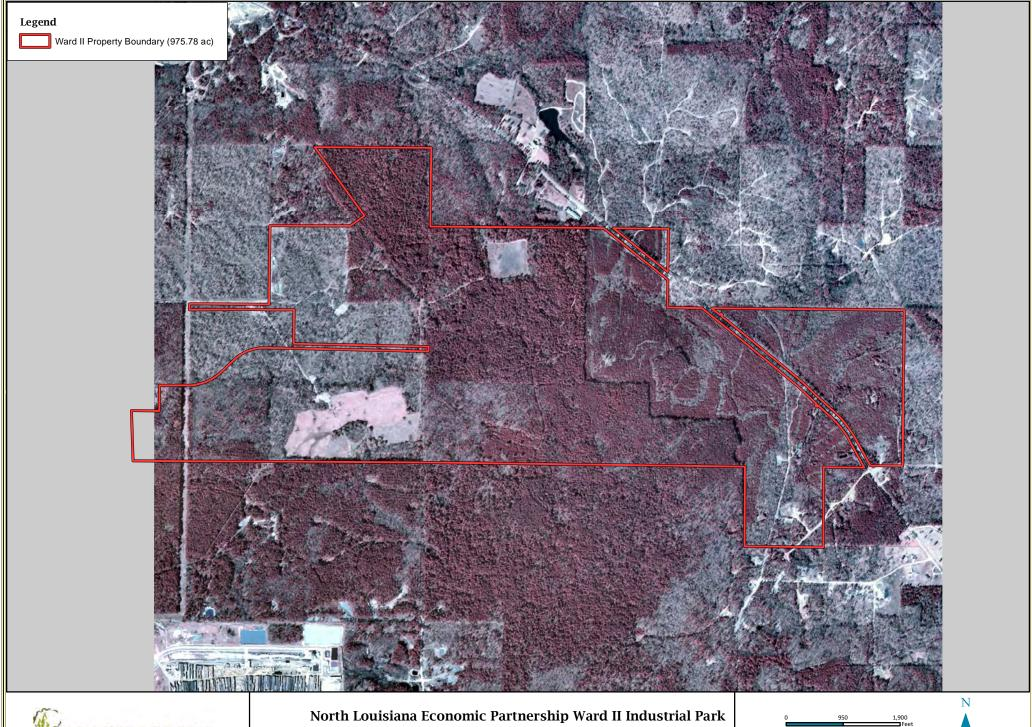
Historical Aerial Photo: Year 1975






NAD 1983 StatePlane Louisiana North FIPS 1702 Feet

USGS 1975 Imagery



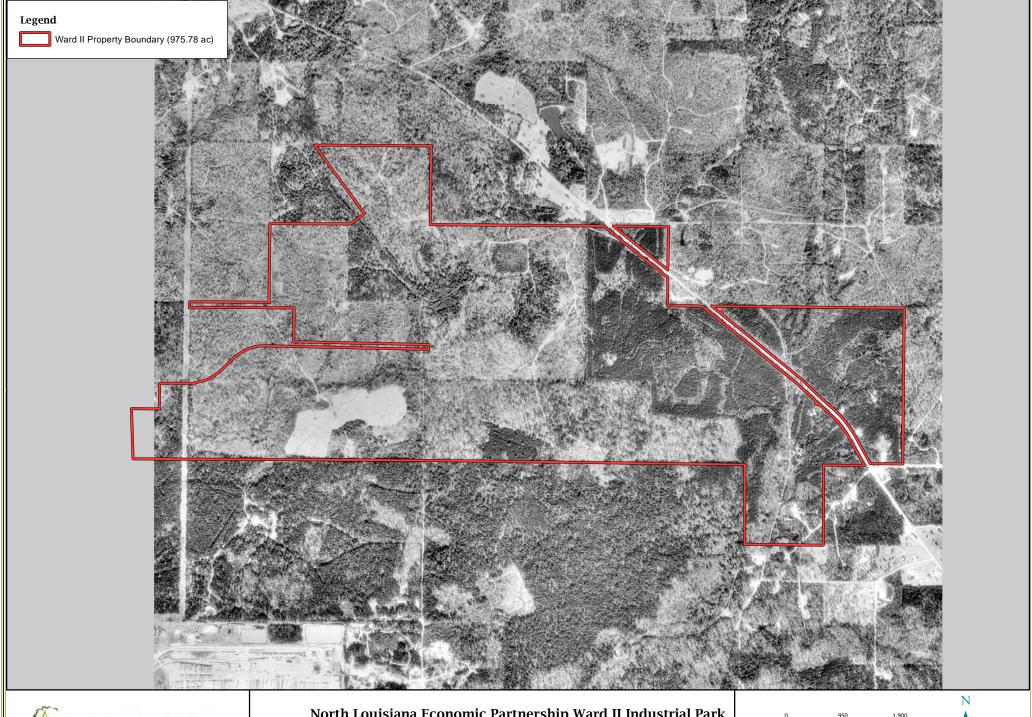


Historical Aerial Photo: Year 1985



NAD 1983 StatePlane Louisiana North FIPS 1702 Feet

USGS 1985 Imagery






North Louisiana Economic Partnership Ward II Industrial Park

Sects 5,6 & 8, T 21 N, R 15 W and Sect 1, T 21 N, R 16 W Caddo Parish, Louisiana

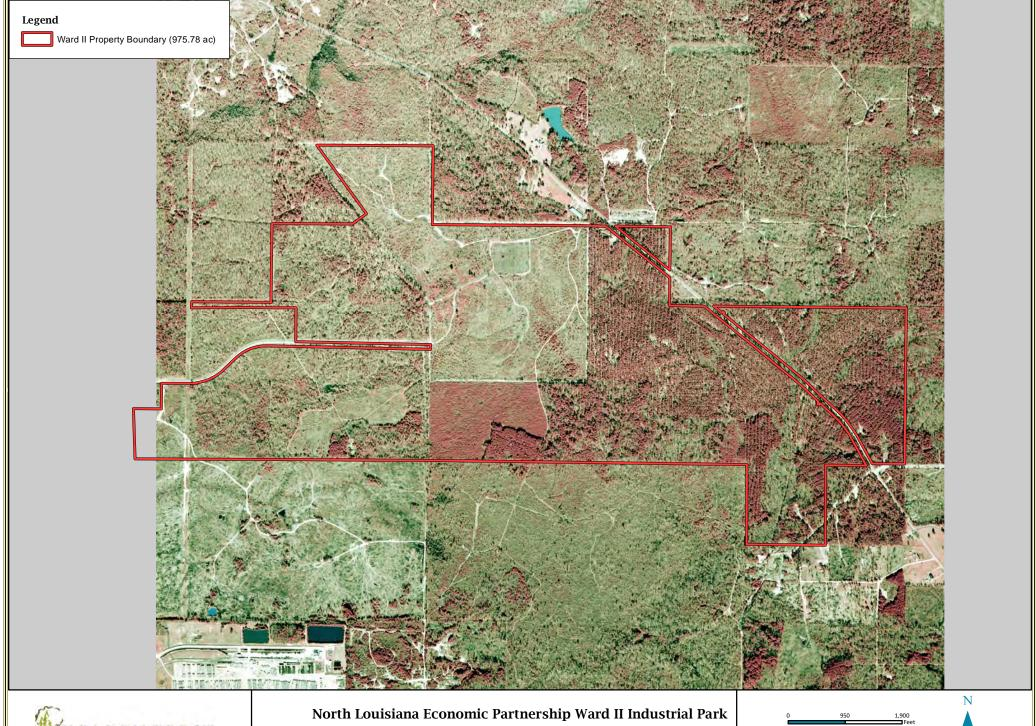
Historical Aerial Photo: Year 1989





NAD 1983 StatePlane Louisiana North FIPS 1702 Feet

USGS/DOQQ 1989 Imagery



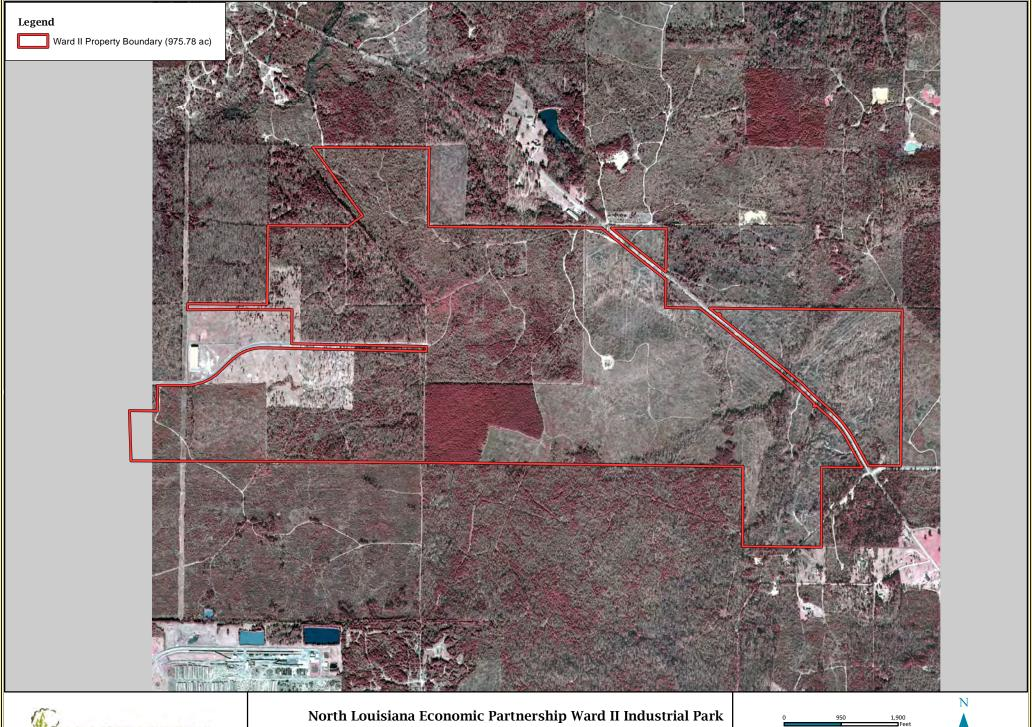


Historical Aerial Photo: Year 1998




NAD 1983 StatePlane Louisiana North FIPS 1702 Feet

USGS/DOQQ 1998 Imagery



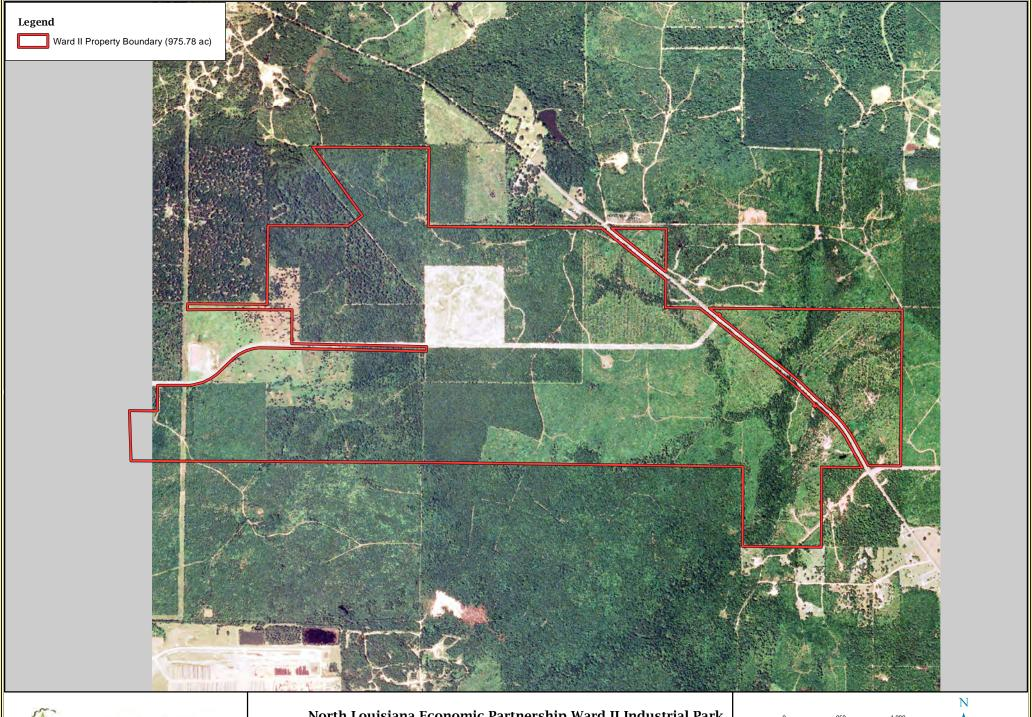


Historical Aerial Photo: Year 2004



NAD 1983 StatePlane Louisiana North FIPS 1702 Feet

USGS/DOQQ 2004 Imagery





North Louisiana Economic Partnership Ward II Industrial Park

Sects 5,6 & 8, T 21 N, R 15 W and Sect 1, T 21 N, R 16 W Caddo Parish, Louisiana

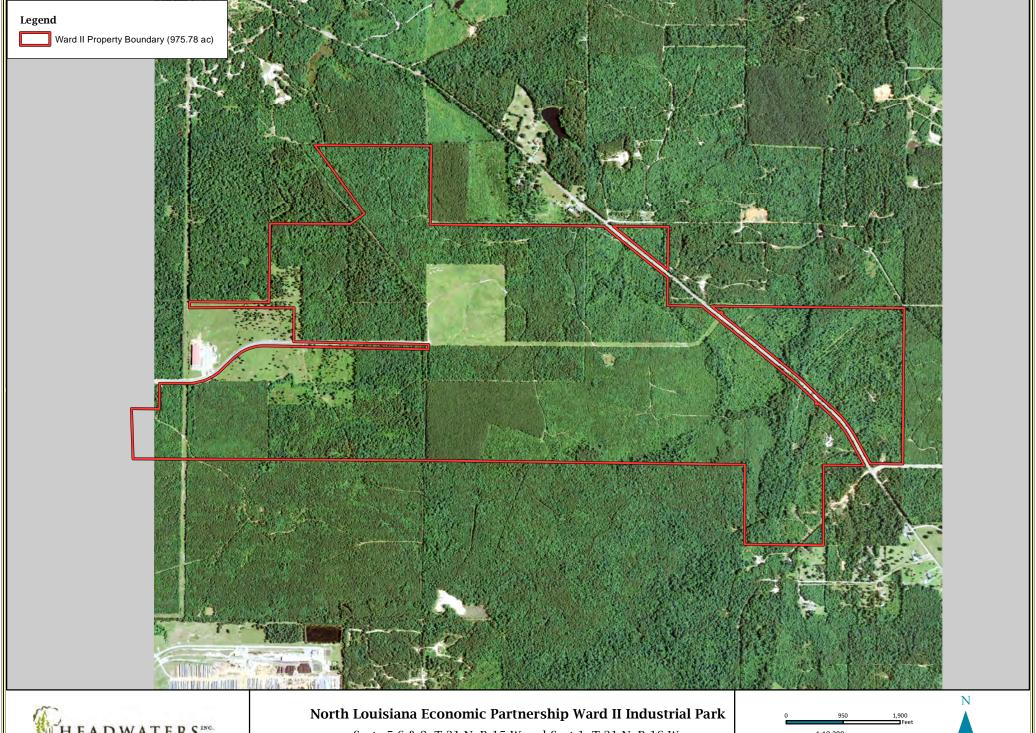
Historical Aerial Photo: Year 2007





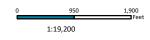
NAD 1983 StatePlane Louisiana North FIPS 1702 Feet

USGS/NAIP 2007 Imagery





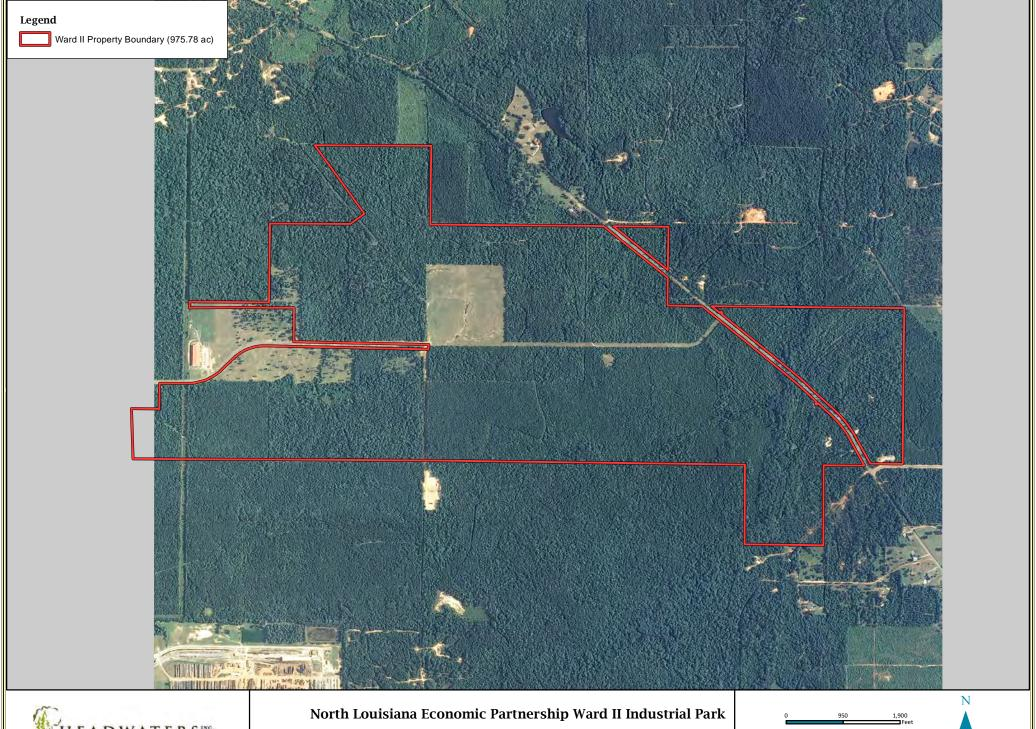
Historical Aerial Photo: Year 2010






NAD 1983 StatePlane Louisiana North FIPS 1702 Feet

USGS/NAIP 2010 Imagery



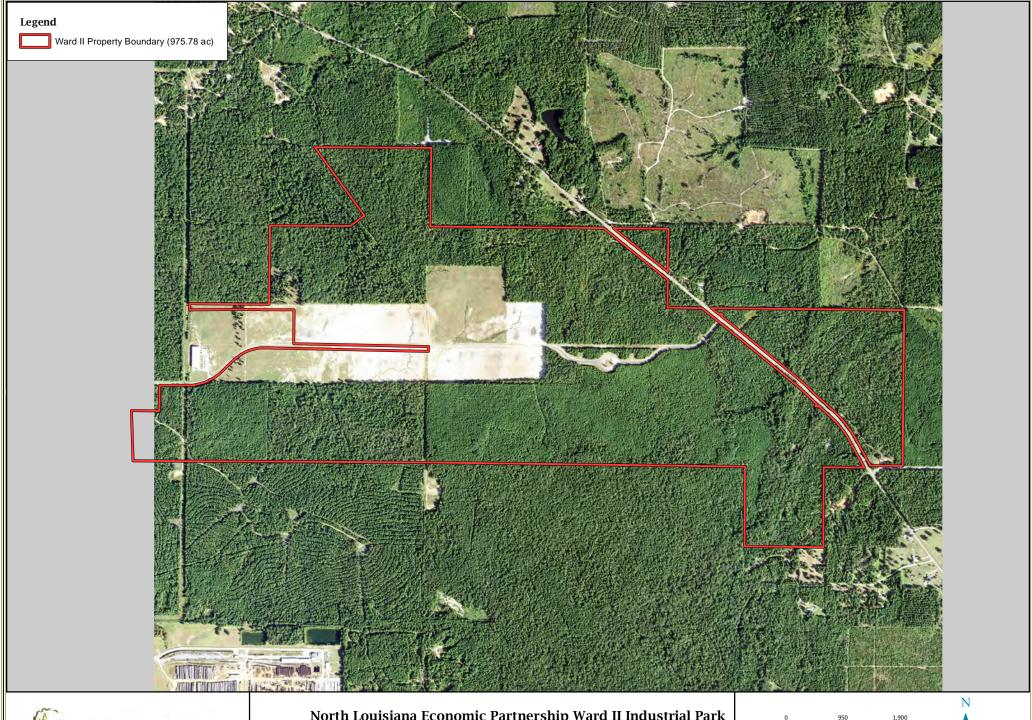


Historical Aerial Photo: Year 2013



NAD 1983 StatePlane Louisiana North FIPS 1702 Feet

USGS/NAIP 2013 Imagery






North Louisiana Economic Partnership Ward II Industrial Park

Sects 5,6 & 8, T 21 N, R 15 W and Sect 1, T 21 N, R 16 W Caddo Parish, Louisiana

Historical Aerial Photo: Year 2017





NAD 1983 StatePlane Louisiana North FIPS 1702 Feet

USGS/NAIP 2017 Imagery

01074102

STATE OF LOUISIANA

TEXACO INC.

TO CADDO PARISH COMMISSION

PARISH OF CADDO

CASH SALE

BE IT KNOWN BY THESE PRESENTS: That Texaco corporation domiciled in the State of Delaware, authorized to do and doing business in the State of Louisiana, herein represented by its undersigned Vice President, duly authorized by resolution of its Board of Directors, a certified copy of which is annexed hereto and is made a part hereof, and whose mailing address P. O. Box 52332, Houston, Texas 77052 (hereinafter referred to as "Vendor"), does by these presents grant, bargain, sell, convey, transfer, assign, set over, abandon, and deliver, with warranty of title limited to claims of persons claiming by, through, or under Vendor and not otherwise, but with full substitution and subrogation in and to all rights and actions of warranty which the said Vendor has or may have against all preceding owners and vendors, except as set forth herein, unto Caddo Parish Commission of the Parish of Caddo, State of Louisiana, and whose mailing address is Caddo Parish Courthouse, Shreveport, LA 7:101 (hereinafter referred to individually and collectively as "Purchaser"), said Purchaser here present, accepting and purchasing for themselves, their successors, heirs and assigns, and acknowledging due delivery and possession thereof, all and incular the following described leads leasted in Cadda Parish singular, the following described land located in Caddo Parish,

The S/2 of the NW/4 and N/2 of the SW/4 of Section 6, (21-15), containing 160 acres more or less and all that part of the N/2 of the NE/4 and SE/4 of the NE/4 of Section 1, (21-16), south and west of State Poad 170 containing 69 acres, more or less; said property being in Caddo Parish, Louisiana and containing a total of 229 acres, more or less.

21401-000-0001

LESS AND EXCEPT: Vendor expressly saves, retains, reserves and excepts from this conveyance, and reserves unto itself and its successors and assigns, all oil, gas and other minerals (including, but not limited to, helium, lignite, sulphur and other solid, liquid and gaseous substances), regardless of the nature thereof and whether similar or dissimilar, and all mineral and royalty rights whatsoever in, on and under the hereinabove described lands, as well as the right to grant any and all oil, gas and mineral leases, including, but not by way of limitation, the free right of ingress and egress upon, over and across said lands, and the right to explore for, mine, drill, lay pipe lines, roadways and produce, extract, treat, store and dispose of said minerals and Vendor shall have all the other privileges usually and customarily included in oil, gas and mineral leases. Vendor is to receive all bonuses, rentals and royalties payable under any such lease or leases, or otherwise; and

TO HAVE AND TO HOLD the above described land (less and except oil, gas and other minerals located in, on and under said lands), together with all facilities, appurtenances, tenements and hereditaments thereunto belonging or in any wise appertaining, and not otherwise excepted and excluded from this conveyance, unto the said Purchaser, Purchaser's successors and assigns, forever, said Purchaser, Purchaser's successors and assigns, forever, pursuant to and subject to all of the terms and conditions set forth in this Cash Sale.

This sale is made and accepted for and in consideration of the price and sum of One Hundred Fifteen Thousand and No/100 Dollars (\$115,000.00), cash, which the said Purchaser has well and truly paid, in ready and current money, to the said Vendor, who hereby acknowledges the receipt thereof and grants full acquittance and discharge therefor.

This sale, assignment, conveyance and transfer of land and properties hereunder is made and accepted subject to the following stipulations, conditions, encumbrances and reservations:

- (1) All restrictions, servitudes, easements, rights-of-way, leases, agreements of every nature and kind of record, governmental laws, ordinances, restrictive covenants affecting the use of and/or encumbering the land and properties and other matters (including, not by way of limitation, encroachments and protrusions) that would be revealed by a current on the ground survey and inspection of the property or otherwise.
- (2) Any lien for ad valorem taxes for the current year, and any liens for special assessments which are not yet due and payable.

Ιt expressly understood that Vendor makes representations or warranties, express or implied, with respect to the condition of the above described land, or present condition or state of repair or merchantability of any abandoned equipment, appurtenances, facilities, buildings, structures, improvements and other abandoned properties situated thereon and conveyed hereby, nor their suitability for Purchaser's intended use or for any use whatsoever. It is further understood that Vendor makes no representations or warranties, express or implied, that said above described land and abandoned properties or other tenements not otherwise excluded from this conveyance have been rendered free from any defects or hazards or as to the suitability of said land, abandoned properties, and other tenements for use as storage for volatile petroleum products or other types of liquids or gases, or for any particular use.

Without limiting the generality of the foregoing, but in furtherance of same, Purchaser acknowledges that said land and abandoned properties have been or may have been used in connection with oil, gas and other mineral exploration, development and operations, and, as such, equipment, appurtenances, processing and other facilities, plants, buildings, structures, improvements, abandoned and other tanks and piping (including above ground and underground tanks and piping), storage facilities, gathering and distribution lines, wells and other petroleum production facilities and appurtenances which have not been excepted and excluded from this conveyance may be located thereon, all of which are herein sometimes referred to individually and collectively as "abandoned properties". Purchaser further acknowledges that it has carefully inspected the above described land and abandoned properties being purchased by it and certifies that Purchaser is familiar with the present condition and state of repair of said above described land, abandoned properties and Producing/Operating Properties. Purchaser further certifies that said above described land and abandoned properties being purchased by it hereunder, SHALL BE ACCEPTED, AS IS, IN THEIR PRESENT CONDITION AND STATE OF REPAIR, WITHOUT ANY GUARANTIES OR WARRANTIES, EXPRESS OR IMPLIED, AS TO THEIR QUALITY, MERCHANTABILITY OR THEIR FITNESS FOR PURCHASER'S INTENDED USE OR FOR ANY USE WHATSOEVER and that the said above described land and abandoned properties shall be accepted with no representations or warranties, express or implied, that said above described land and abandoned properties have been rendered free from any dangerous condition or as to the suitability of said above described land and abandoned properties

for use as storage for volatile petroleum products or other types of liquid or gaseous substances, or for any other purposes, whether similar or dissimilar.

Purchaser further agrees, as part of the consideration for the conveyance of the above described land and abandoned properties, to assume all risks involved in connection with the condition thereof, and, to fully defend, protect, indemnify, hold harmless, and render whole Vendor, its affiliates, subsidiaries or designees, from and against each and every claim, demand or cause of action, and any liability, cost, expense (including, but not limited to, reasonable attorneys' fees), damage or loss in connection therewith, which may be made or asserted by Purchaser, its agents, or successors, or by any third party or parties (including, but not limited to, governmental agencies) on account of personal injury or death, or property or environmental damage, caused by, arising out of, or incidental to, or growing out or on account of the present or future condition or state of repair of said above described land and/or abandoned properties, or the ownership, operation, condition or any use made thereof, or in connection with this conveyance, or performance of the terms, conditions and reservations imposed hereunder, whether such injury or death to persons, or damage to or destruction of property, or environmental damage was caused by Purchaser's sole negligence or contributory negligence, and whether liability for such personal injury or death, or property damage, with or without fault, is imposed on Vendor or others under any theory of strict liability by operation of law, or any other theory of law, and whether or not the event giving rise to such claim, demand or cause of action occurred prior to, at the time of, or after the date of this conveyance.

It is further understood and agreed by the parties hereto that the covenants set forth in this conveyance shall be covenants running with the land, and shall be binding upon the Purchaser and Purchaser's executors, administrators, legal representatives, heirs, successors and assigns.

It is further understood and agreed that there is hereby expressly saved, retained, excepted, excluded, and reserved by Vendor, for itself, its successors and assigns, all lying and standing timber and timber rights of every kind and character located in, under or upon, or pertaining to the hereinabove described land, with the right to enter in and upon the same for the purpose of growing, extracting, cutting, and removing said timber or otherwise exercising said timber rights, together with all ancillary rights associated therewith, including, not by way of limitation, all rights necessary and incident to the growing, preservation, cutting, removal, and marketing of any timber in, on or under said land, with the right to lay, construct or install water, power or other utility lines, and construct roadways or other facilities and improvements for such purposes.

The foregoing reservation of lying and standing timber and timber rights and servitude for such purposes shall be for a period of five year (5) from the date of purchase. In the event Purchaser has a sale or wishes to develop a designated portion of the property prior to this five year (5) period for purposes which prohibit Vendor's exercise of said timber rights or interest in timber, Purchaser shall notify Vendor in writing of its intended uses of said surface of the land allowing at least one hundred eighty (180) days for Vendor to remove all timber from the designated area, or, Purchaser may, if said one hundred eighty (180) days are not acceptable to Vendor or of sufficient time for Vendor's purposes, pay Vendor the value of the lying and standing timber located in the designated area at a price to be determined and fixed by a qualified forester; provided, however, that said price shall not be less than Ten Dollars (\$10.00) per cord for pulpwood and One Hundred Twenty Dollars (\$120.00) per thousand

board feet for saw log timber. Further, Vendor shall leave at least three trees of 12" diameter on each acre of land covered by this conveyance. This clause and aforementioned timber reservation shall survive the closing and be a covenant running with the land.

All notices concerning the aforementioned timber reservation and timber rights shall be given to Vendor at P. O. Box 60252, New Orleans, LA 70160.

All state and city taxes up to and including the taxes due and exigible in 1984 are paid. Ad valorem taxes for 1985 will be prorated between Purchaser and Vendor.

The production of mortgage, conveyance and other certificates is waived and dispensed with by the parties.

By their execution hereof, Purchaser expressly agrees to all of the terms, conditions and provisions set out above.

IN WITNESS WHEREOF, this Cash Sale is executed in triplicate originals, after a reading of the whole, on the dates indicated below and in the presence of the undersigned competent witnesses, but effective as of the ball day of former, 1987.6

1 01 grandy , 130 P.
TEXACO INC.
By
REDUCEMENT Vice President
Dated: 12-26-85
ATTEST:
By: Sauline & Coward
Assistant Secretary
Dated:
CADDO PARISH COMMISSION
BY: <u>**</u>
FRANCIS P. BICKHAM
Dated:

tlr:C2.a

STATE OF TEXAS

COUNTY OF HARRIS

BEFORE ME, a Notary Public, duly commissioned and qualified in and for said County and State, on this 27th day of Drivember, 1985, personally came and appeared to me, Notary, and the undersigned competent witnesses that he is a Vice President of Texaco Inc., that as such duly authorized officer, by and with the authority of the Board of Directors of said Corporation he signed and executed the foregoing instrument, as the free and voluntary act and deed of said corporation, for and on behalf of said corporation and for the objects and purposes therein set forth.

WITNESS $\boldsymbol{m}\boldsymbol{y}$ hand and official seal the day and year last above written.

WITNESSES:

Eng Buchaman

at my file dispose

My Commission Expires: 5-18-87

STATE OF LOUISIANA

PARISH OF CADDO

BE IT KNOWN, that on this ____ day of ______, 198..., before me, the undersigned authority, duly commissioned, qualified and sworn within and for the State and Parish aforesaid, personally came and appeared Francis P. Bickham, Administrator of the Caddo Parish Commission, to me known to be the identical person who executed the above and foregoing instrument, who declared and acknowledged to me, Notary, in the presence of the undersigned competent witnesses, that he is duly authorized by Ordinance No. 2253 of 1985, to execute this document on behalf of Caddo Parish and that he executed the above and foregoing instrument as the free and voluntary act and deed of Caddo Parish, for and on behalf of Caddo Parish, and for the objects and purposes therein set forth.

WITNESSES:

NOTARY PUBLIC

RESOLUTION ADOPTED BY THE BOARD OF DIRECTORS OF TEXACO INC. SEPTEMBER 23, 1983

£ .

RESOLVED, subject to the approval of the Chairman of the Board, that the Vice Chairman of the Board, the President, all of the Executive Vice Presidents, Senior Vice Presidents, Vice Presidents, Division Presidents and Department Heads of the Company, and the General Manager, Corporate Real Estate Department are hereby severally authorized from time to time to approve the terms and conditions of the sale, exchange, donation, or other transfer of any real property or other fixed (capital) assets of the Company having a sale value not in excess of \$5,000,000.00, and the Vice Chairman of the Board, the President, all of the Executive Vice Presidents, Senior Vice Presidents, Vice Presidents, Division Presidents and Department Heads of the Company, and the General Manager, Corporate Real Estate Department are hereby severally authorized to sign, and the Secretary and the Assistant Secretaries are hereby severally authorized to attest and affix the Company's seal to, such deeds, bills of sale, and other instruments, and to do such other acts, as may be necessary or proper to carry out the purpose of this resolution; and the delivery of any such deed, bill of sale, or other instrument so signed, attested and sealed shall be conclusive evidence that the transaction has the approval of the Chairman of the Board of the Company and has been executed within the authority of this resolution.

A true copy, I certify.

PAULINE S. COWART Assistant Secretary

LEGAL1/s

STATE OF LOUISIANA:

CASH SALE DEED

PARISH OF CADDO:

BE IT KNOWN, that this day, before me, the undersigned authority, a Notary Public, duly commissioned and qualified in and for the aforesaid state and parish, personally came and appeared:

LAKEWAY DEVELOPMENT, INC. (TIN 72-1072698), a Louisiana Corporation, domiciled in Quachita Parish, Louisiana, with a mailing address of 3601 Cuba Blvd., P. O. Box 4108, Monroe, Louisiana 71211; herein represented by ROBERT J. MCCORMICK, its President, duly authorized to act on its behalf, pursuant to a resolution of the Board of Directors of LAKEWAY DEVELOPMENT, INC., a certified copy of said resolution is attached hereto and made a part hereof; herein selling it's one-half (1/2) interest in and to said property;

LOUISIANA LAND & MINERALS, INC. (TIN 72-1185659), a Louisiana Corporation, domiciled in Quachita Parish, Louisiana, with a mailing address of 2105 Justice Street, Suite C, P. O. Box 7137, Monroe, Louisiana 71211; herein represented by JAMES C. STEELE, III, its President, duly authorized to act on its behalf, pursuant to a resolution of the Board of Directors of LOUISIANA LAND & MINERALS, INC., a certified copy of said resolution is attached hereto and made a part hereof; herein selling it's one-fourth (1/4) interest in and to said property;

ROBERT J. MCCORMICK (SS# 434-13-2797) and MONYA ROCHELLE HUMBLE MCCORMICK (SS# 435-06-2320), husband and wife, residents of Ouachita Parish, Louisiana, with a mailing address of P. O Box 4108, Monroe, Louisiana 71211-4108; herein selling their one-fourth (1/4) interest in and to said property;

sometimes herein referred to as "Seller":


who declared that they do by these presents, GRANT, BARGAIN, SELL, CONVEY and DELIVER, with full guarantee of title, and with complete transfer and subrogation of all rights and actions against all former proprietors of the property herein conveyed unto:

CADDO WARD II INDUSTRIAL DEVELOPMENT CORPORATION (TIN 72-1302659), a non-profit Corporation organized under the Laws of the State of Louisiana, domiciled in Caddo Parish, Louisiana, with a mailing address of 120 West Arkansas. Vivian, Louisiana 71082; herein represented by JAMES M. FRANCIS, its President, duly authorized to act on its behalf, pursuant to a resolution of the Board of Directors of CADDO WARD II INDUSTRIAL DEVELOPMENT CORPORATION, a certified copy of said resolution is attached hereto and made a part hereof:

the following described property, to-wit:

The Southeast Quarter and the Southwest Quarter of the Northeast Quarter and Northeast Quarter of Southwest Quarter in Section 1, Township 21 North, Range 16 West, Caddo Parish, Louisiana, less right-of-way, together with all buildings and improvements thereon, containing 233.842 acres, more or less, a copy of the plat, describing the said property, prepared by Reginald D. Lewis, a registered professional land surveyor, is attached hereto and made a part hereof as Exhibit "A". (Geo 211601-000-0020)

Vendors reserve unto themselves all of the oil, gas and other minerals in, under and that may be produced from the property conveyed herein. In regards to any and all oil and mineral leases which are in effect and which are owned by vendor, vendor hereby agrees and acknowledges that it will not allow any wells to be drilled on the property being conveyed herein.



This sale is made subject to all recorded rights-of-way, easements, servitudes, existing oil, gas, and mineral leases and reservations and timber leases.

TO HAVE AND TO HOLD said described property unto said purchaser, their heirs and assigns forever.

This sale is made for the consideration of the sum of TWO HUNDRED THIRTY TWO THOUSAND FOUR HUNDRED EIGHTY AND NO/100'S (\$232,480.00) DOLLARS, cash in hand paid, the receipt of which is hereby acknowledged.

The certificate of mortgage is hereby waived by the parties, and evidence of the payment of taxes waived.

The vendees take cognizance of all past due and/or current year's taxes and agree to pay the same.

Taxes are to be prorated to date of sale.

DONE AND PASSED in said Ouachita Parish, Louisiana, in the presence of the undersigned competent witnesses, on this the 2144 day of 5414, 1998.

ATTEST:

LAKEWAY-DEVELOPMENT-INC.

BY: ROBERT J. MCCORMICK, President

NOTARY PUBLIC

In and for Ouachita Parish, Louisiana

My Commission Expires: 15 FOR LIFE

STATE OF LOUISIANA:

PARISH OF OUACHITA:

DONE AND PASSED in said Ouachita Parish, Louisiana, in the presence of the undersigned competent witnesses, on this the all day of Tuly, 1998.

ATTEST:

LOUISIANA LAND & MINERALS

BY: JAMES C. STEELE, III, Presider

NOTARY PUBLIC

In and for Ouachita Parish, Louisiana

My Commission Expires: 15 FOR LIPE

STATE OF LOUISIANA:				
PARISH OF OUACHITA:				
DONE AND PASSED in said Ouachita Parish, Louisiana, in the presence of the undersigned competent witnesses, on this the				
ATTEST:				
ROBERT MCCORMICK				
MONY ROCHELLE HUMBLE MCCORMICK				
NOTARY PUBLIC In and for Ouachita Parish, Louisiana My Commission Expires: 15 FOR LIFE				
STATE OF LOUISIANA:				
PARISH OF CADDO:				
DONE AND PASSED in said Caddo Parish, Louisiana, in the presence of the undersigned competent witnesses, on this the, 1998.				
ATTEST: CADDO WARD II INDUSTRIAL DEVELOPMENT CORPORATION				
BY: JAMES M. FRANCIS, President,				
NOTARY PUBLIC in and for Caddo Parish, Louisiana My Commission Expires: Not Death				

RESOLUTION OF THE BOARD OF DIRECTORS OF LOUISIANA LAND & MINERALS, INC.

BE IT RESOLVED that the President of this corporation, JAMES C. STEELE, III, is hereby authorized and empowered for and on behalf of, and in the name of this corporation, to sell to **CADDO WARD II INDUSTRIAL DEVELOPMENT CORPORATION**, its one-fourth (1/4) interest in and to the following described property:

The Southeast Quarter and the Southwest Quarter of the Northeast Quarter and Northeast Quarter of Southwest Quarter in Section 1, Township 21 North, Range 16 West, Caddo Parish, Louisiana, less right-of-way, together with all buildings and improvements thereon, containing 233.842 acres, more or less, a copy of the plat, describing the said property, prepared by Reginald D. Lewis, a registered professional land surveyor, is attached hereto and made a part hereof as Exhibit "A". (Geo 211601-000-0020)

for a total sales price of FIFTY EIGHT THOUSAND ONE HUNDRED TWENTY AND 00/100'S (\$58,120.00) DOLLARS, to be paid in cash.

BE IT FURTHER RESOLVED that said officer is further authorized to sign all papers, documents and acts necessary in order to convey the hereinabove described property, containing such terms as he in his sole judgment deems advisable, to receive and receipt for the proceeds thereof and to do any and all things as shall, in his sole discretion and judgment, be appropriate and desirable to accomplish the foregoing, containing such terms as he in his sole judgment deems advisable to accomplish the foregoing.

I certify that I am the duly acting and qualified Secretary of LOUISIANA LAND & MINERALS, INC. and that:

(a) LOUISIANA LAND & MINERALS, INC. is duly organized and existing under the laws of the State of Louisiana; that all franchise and other taxes required to maintain its corporate existence have been paid when due and that no such taxes are delinquent; that no proceedings are pending for forfeiture of its Charter or for its dissolution, voluntarily or involuntarily; that it is duly qualified to do business in the State of Louisiana and is in good standing with such State; that there is no provision in the Articles of Incorporation or Bylaws of said corporation limiting the power of the Board of Directors to pass the resolutions set out above and that the same are in conformity with the provisions of said Articles of Incorporation and Bylaws; and

(b) the above and foregoing constitutes a true and correct copy of resolutions duly adopted at a meeting of the Board of Directors of said corporation held on Tuly /y 1998, at which meeting a quorum was present and voted in favor of said resolutions, and said resolutions have never been modified or rescinded and are still in full force and effect.

Date:

Secretary

1614656

RESOLUTION OF THE BOARD OF DIRECTORS OF LAKEWAY DEVELOPMENT, INC.

BE IT RESOLVED that the President of this corporation, ROBERT J. MCCORMICK, is hereby authorized and empowered for and on behalf of, and in the name of this corporation, to sell to CADDO WARD II INDUSTRIAL DEVELOPMENT CORPORATION, its one-half (1/2) interest in and to the following described property:

The Southeast Quarter and the Southwest Quarter of the Northeast Quarter and Northeast Quarter of Southwest Quarter in Section 1, Township 21 North, Range 16 West, Caddo Parish, Louisiana, less right-of-way, together with all buildings and improvements thereon, containing 233.842 acres, more or less, a copy of the plat, describing the said property, prepared by Reginald D. Lewis, a registered professional land surveyor, is attached hereto and made a part hereof as Exhibit "A". (Geo 211601-000-0020)

for a total sales price of ONE HUNDRED SIXTEEN THOUSAND TWO HUNDRED FORTY AND 00/100'S (\$116,240.00) DOLLARS, to be paid in cash.

BE IT FURTHER RESOLVED that said officer is further authorized to sign all papers, documents and acts necessary in order to convey the hereinabove described property, containing such terms as he in his sole judgment deems advisable, to receive and receipt for the proceeds thereof and to do any and all things as shall, in his sole discretion and judgment, be appropriate and desirable to accomplish the foregoing, containing such terms as he in his sole judgment deems advisable to accomplish the foregoing.

I certify that I am the duly acting and qualified Secretary of LAKEWAY DEVELOPMENT. INC. and that:

(a) LAKEWAY DEVELOPMENT. INC. is duly organized and existing under the laws of the State of Louisiana; that all franchise and other taxes required to maintain its corporate existence have been paid when due and that no such taxes are delinquent; that no proceedings are pending for forfeiture of its Charter or for its dissolution, voluntarily or involuntarily; that it is duly qualified to do business in the State of Louisiana and is in good standing with such State; that there is no provision in the Articles of Incorporation or Bylaws of said corporation limiting the power of the Officers to pass the resolutions set out above and that the same are in conformity with the provisions of said Articles of Incorporation and Bylaws; and

Date: July 20-1998

MONYA HUMBLE MCCORMICK

Secretary

RESOLUTION OF THE BOARD OF DIRECTORS OF THE CADDO WARD II INDUSTRIAL DEVELOPMENT CORPORATION

On a motion duly made by RONNIE ALLEN and seconded by JAMES T. SIMS the following resolution was unanimously adopted at a regular meeting of the Board of Directors of the CADDO WARD II INDUSTRIAL DEVELOPMENT CORPORATION, held at the 120 West Arkansas at Citizens Bank & Trust Company, Vivian, Louisiana, on May 7, 1998, pursuant to due notice according to the law and open to the public, at which meeting the majority of the members of the Board of Directors were present:

"WHEREAS, an offer has been made to sell the following described property, to wit:

The Southeast Quarter and the Southwest Quarter of the Northeast Quarter and Northeast Quarter of Southwest Quarter in Section 1, Township 21 North, Range 16 West, Caddo Parish, Louisiana, less right-of-way, together with all buildings and improvements thereon, containing 233.842 acres, more or less, a copy of the plat, describing the said property, prepared by Reginald D. Lewis, a registered professional land surveyor, is attached hereto and made a part hereof as Exhibit "A". (Geo 211601-000-0020)

to the CADDO WARD II INDUSTRIAL DEVELOPMENT CORPORATION

"WHEREAS, the CADDO WARD II INDUSTRIAL DEVELOPMENT CORPORATION has determined that the purchase of the above described property is an intrical and necessary step in furtherance of the purposes of the Corporation as defined by the Articles of Incorporation of the CADDO WARD II INDUSTRIAL DEVELOPMENT CORPORATION; and,

"NOW, THEREFORE, BE IT RESOLVED, That JAMES M. FRANCIS, President, be and he is hereby authorized for and on behalf of the CADDO WARD II INDUSTRIAL DEVELOPMENT CORPORATION, to purchase, the following property to wit:

The Southeast Quarter and the Southwest Quarter of the Northeast Quarter and Northeast Quarter of Southwest Quarter in Section 1, Township 21 North, Range 16 West, Caddo Parish, Louisiana, less right-of-way, together with all buildings and improvements thereon, containing 233.842 acres, more or less, a copy of the plat, describing the said property, prepared by Reginald D. Lewis, a registered professional land surveyor, is attached hereto and made a part hereof as Exhibit "A". (Geo 211601-000-0020)

"BE IT FURTHER RESOLVED, That the sale of the above described property is to be purchased for a price of TWO HUNDRED THIRTY TWO THOUSAND FOUR HUNDRED EIGHTY AND NO/100'S (\$232,480.00) DOLLARS;

"BE IT FURTHER RESOLVED, That JAMES M. FRANCIS, President, is hereby authorized on behalf of the CADDO WARD II INDUSTRIAL DEVELOPMENT CORPORATION to sign and execute all deeds, and any other legal papers and documents necessary to consummate such purchase of said property of the CADDO WARD II INDUSTRIAL DEVELOPMENT CORPORATION as deemed by said President at his discretion as advisable, necessary and in the best interest of the CADDO WARD II INDUSTRIAL DEVELOPMENT CORPORATION"

(((079 1614656

The following vote was received by, JERRY N. GUIN, RONALD E. HALL, RONNIE R.

ALLEN, and JAMES T. SIMS.

AYES: 4__

NAYS: 0__

ABSENT: __1

CERTIFICATE

I, the undersigned, being the duly elected and acting Secretary of the CADDO WARD II INDUSTRIAL DEVELOPMENT CORPORATION hereby certify that the above and foregoing is a true and complete copy of the resolution duly and unanimously adopted by the Board of Directors of the CADDO WARD II INDUSTRIAL DEVELOPMENT CORPORATION on May 7, 1998.

I further certify, that according to the minute book of the CADDO WARD II INDUSTRIAL DEVELOPMENT CORPORATION which is in my possession the foregoing resolution has not been revoked, rescinded, or amended, directly or by inference to this date.

Vivian, Caddo Parish, Louisiana, on this the 7th day of May, 1998.

RONALD E. HALL

SECRETARY, CADDO WARD II INDUSTRIAL

DEVELOPMENT CORPORATION

SHOWING A 233.842 ACRE TRACT LOCATED IN SECTION 1 - TWP. 21 NORTH - RNG. 16 WEST CADDO PARISH LA.

LEGAL DESCRIPTION

A tract of and being the Saithest Distret (SE/A) and the Northest Distret of the Southest Distret (DE/A of the SWIA) and the Southest Distret of the Northest Distret (SWIA) of the NEVA) of Section 1. Tomber 21 North Rappa 16 Neva the size and excellent a principle ordered by CT ands road right-of-wav described as per Sook 3074. Page 637, Consequent Receips of Joseph System

SEMERAL SURVEY NOTES

SUBSURFACE AND EMPROWENTAL CONDITIONS WERE INC."
CHAMBED AS PART OF THE SURVEY NO STATEMEN'S MACE
CONCERNING CONDITIONS THAT MAY AFFECT THE USE OF
DEVELOPMENT OF THIS TRACT.

SERVICEMENT OF THE SEASON

SERVICE HAS HABE ON INVESTIGATIVE SEARCH FOR

POLIPHERANCES RESTRETIVE COMMUNIS OWNERSHIP
THE SPECIAL ON OTHER FACES THAT AGGINATE
AND CHRENIT THE SEARCH HAT BOSCOSE.

3. BEARINGS BASED ON REGORD BEARINGS

A. METAL "T' POSTS SET AS WITNESS POSTS MEAR ALL CORNER MOMEMENTS OF THE 233.642 ACRE TRACT



Alliance, Inc. Architecture + Engineering + Plenning
Airport Consulting + Surveying Petroleum Square, Suite 100 102.3 North Hearne Avenue Shreveport, LA 71107 Ph (3181221-750) PAX (3181221-7605

(WHENG) CONCINE DAYS NOT4776T 1317.16 GRAPHIC SCALE SURVEY ACREAGE = 241.355 ACRES LESS ROAD R\W = 7.513 ACRES TWASSIST CARAMOLET OF EARLORATION 233.842 ACRES ESST. 80 PN# (PPEVOUS,T CEDEATED) 3##ER/3) +498 : 486,8784), 8484

PETERENCE DOCUMENTS ARKANSAS LOUISIANA GAS CO. MA. DATED: AUGUST 1978 LESTER E DRACH PLS

ATOMEY + ATOMEY MAP DATED: DECEMBER 16 1985 BEN D. ATOMEY, JR. PLS

3. ALLUNCE NC ROAD DESIGN PLANS DATED: LLY 1998

I ACCESS ROAD DEDICATION PER CONVEYANCE BOOK 3074 PAGE G37 RECORDS OF CADDO PARISH LA

DPICLERKLE RECORDERY

FILED & RECORDED CADDO PARISH SHREVEPORT, LA GARY LOFTIN CLERK

C 3579

1838740

2003 JAN 23 A 10: 44

STATE OF LOUISIANA:

CASH SALE DEED

PARISH OF CADDO:

BE IT KNOWN, that this day, before me, the undersigned authority, a Notary Public, duly commissioned and qualified in and for the aforesaid state and parish, personally came and appeared:

BARROW HEATH COTTON VALLEY TIMBER, LTD, a Texas limited liability partnership, duly authorized to do business in the State of Louisiana, with an office as Post Office Box 4469, Longview, Texas 75606, represented herein by its General Partner, Barrow Heath, Inc., a Texas corporation, the General Partner being represented herein by Jim N. Heath, it's President, duly authorized to so act:

sometimes herein referred to as "Seller";

who declared that they do by these presents, GRANT, BARGAIN, SELL, CONVEY and DELIVER, without full guarantee of title, but with complete transfer and subrogation of all rights and actions against all former proprietors of the property herein conveyed unto:

CADDO WARD II INDUSTRIAL DEVELOPMENT CORPORATION (TIN 72-1302659), a non-profit Corporation organized under the Laws of the State of Louisiana, domiciled in Caddo Parish, Louisiana, with a mailing address of 120 West Arkansas. Vivian, Louisiana 71082; herein represented by JAMES M. FRANCIS, its President, duly authorized to act on its behalf, pursuant to a resolution of the Board of Directors of CADDO WARD II INDUSTRIAL DEVELOPMENT CORPORATION, a certified copy of said resolution is attached hereto and made a part hereof;

the following described property, to-wit:

TRACT 1:

A tract of land located in the Southwest Quarter of the Northeast Quarter of Section 6, Township 21 North, Range 15 West, Caddo Parish, Louisiana, and being more particularly described as follows:

From a 2 inch iron pipe at the Northwest corner of the Southwest Quarter of the Northeast Quarter of Section 6, Township 21 North, Range 15 West, Caddo Parish, Louisiana, being the Point of Beginning of the tract herein described;

Thence South 89°59'08' East, along the North line of the Southwest Quarter of the Northeast Quarter of said Section 6, a distance of 228.66 feet to a ½ inch iron pipe on the Westerly Right of Way line of Louisiana Highway No. 170 (Vivian-Gilliam Hwy):

Thence South 51°26'07' East along said Westerly Right of Way line, a distance of 1,356.73 feet to a ½ inch iron pipe on the East line of the Southwest Quarter of the Northeast Quarter of said Section 6:

Thence South 00°09'25" East along the East line of the Southwest Quarter of the Northeast Quarter of said Section 6, a distance of 484.00 feet to a 2 inch iron pipe on the South Line of the South west Quarter of the Northeast Quarter of said Section 6;

Thence South 89°56'58" West along the South line of the Southwest Quarter of the Northeast Quarter of said Section 6, a distance of 1,290.83 feet to a ½ inch iron pipe on the West line of the Southwest Quarter of the Northeast Quarter of said Section 6;

Thence North along the West line of the southwest Quarter of the Northeast Quarter of aid Section 6, a distance of 1,330.99 feet to the Point of Beginning;

Said tract herein described contains 29.091 acres.

TRACT 2:

A tract of land located in the Southwest Quarter of the Northeast Quarter of Section 6. Township 21 North, Range 15 West, Caddo Parish, Louisiana, and being more particularly described as follows:

From a 2 inch iron pipe as the Northeast corner of the Southwest Quarter of the Northeast Quarter of Section 6, Township 21 North, Range 15 West, Caddo Parish, Louisiana, Being the Point of Beginning of the tract herein described;

Thence South 00°09'25" East along the East line of the Southwest Quarter of the Northeast Quarter of said Section 6, a distance of 717.35 feet to a ½ inch iron pipe on the Easterly Right of Way line of Louisiana Highway No. 170 (Vivian -Gilliam Hwy):

Thence North 51°26'07' West along said Easterly Right of Way line, a distance of 1,151.07 feet to a ½ inch iron pipe on the North line of the Southwest Quarter of the Northeast Quarter of said Section 6:

Thence South 89°59'08' East, along the North line of the Southwest Quarter of the Northeast Quarter of said Section 6, a distance of 898.06 feet to the Point of Beginning;

Said tract herein described contains 7.395 Acres.

The above referred to property is shown on the survey prepared by Garland D. Herring, a professional land surveyor, on November 5, 2002, said survey being attached hereto and made apart hereof this Cash Sale Deed.

This sale is made subject to all recorded rights-of-way, easements, servitudes, existing oil, gas, and mineral leases and reservations and timber leases.

TO HAVE AND TO HOLD said described property unto said purchaser, their heirs and assigns forever.

This sale is made for the consideration of the sum of TWENTY ONE THOUSAND SIX HUNDRED AND NO/100'S (\$21,600.00) DOLLARS, cash in hand paid, the receipt of which is hereby acknowledged.

The certificate of mortgage is hereby waived by the parties, and evidence of the payment of taxes waived.

Vendor agrees to pay the current year taxes on the above referred to property. That vendee will pay any and all future taxes that may accrue on said property.

Vendor will provide evidence of payment of said property taxes unto vendee on or before December 31, 2002.

	the County, Texas, in the presence of the, 2002.
ATTEST:	BARROW HEATH COTTON VALLEY TIMBER, LTD, VENDOR By: BARROW HEATH, INC. IT'S GENERAL PARTNER
annotte Stanford	BY: JM N. HEATH, President
Sirdi animok Wang NO In and for My Commission E	WANDA BILLINGS Notary Public State of Texas Comm. Exp. 3-26-2003 TARY PUBLIC Legs County, Texas Expires: 3 26 03
STATE OF LOUISIANA: PARISH OF CADDO:	. ,
DONE AND PASSED in said Caddo competent witnesses, on this the	Parish, Louisiana, in the presence of the undersigned day of, 2002- 2003
ATTEST:	CADDO WARD II INDUSTRIAL DEVELOPMENT CORPORATION BY. JAMES M. FRANCIS, President
Dans Chelon Do	yla (minut
	DMINICK, NOTARY PUBLIC nmission Is For Life
iviy oon	

695

MAP OF SURVEY SHOWING TWO TRACTS OF LAND OWNED BY BARROW HEATH COTTON VALLEY TIMBER, LTD BEING THE SOUTHWEST QUARTER (SW/4) OF THE NORTHEAST QUARTER (NE/4) OF OF SECTION 6 - TOWNSHIP 21 NORTH - RANGE 15 WEST, CADDO PARISH, LOUISIANA . STARLER, III BOOK 2441, PAGE 548 BOOK 2883, PAGE 549 S89'59'08"E S89°59'08"E 898.06 228.66 POINT OF BEGINNING 29.091 AC. TRACT FOUND 2" IRON PIPE NW COR OF THE SW/4 OF THE NE/4, SECTION (POINT OF BEGINNING 7.395 AC. TRACT FOUND 2" IRON PIPE NE COR OF THE SW/4 OF THE NE/4, SECTION 6 7.395 AC. GECI. BARLOW, TRUSTEE BIOK 2521, PAGE BIS SCALE: 1"=200' DATE: 11/05/02 29.091 AC. OWNER: BARROW HEATH COTTON VALLEY TIMBER, LTD. BOOK 3521, PAGE 613 OWNER: CADDO PARISH COMMISSION BOOK 2304, PAGE 281 Ŝ <u>OWNER</u> CECIL BARLOW, TRUSTEE 484 100K 3521, PAGE 613 S00.09'25"E LEGEND: EXISTING FENCE RED PAINTED LINE S89'56'58"W 1290.83 BARROW HEATH COTTON VALLEY TIMBER, LTD. BOOK 3521, PAGE 813

Thence South 51"25"07" East along said Westerly Right of Way line, a dis Section 6;

Thence North along the West line of the Southwest Quarter of the Northeast Quarter of sold Section 6, a

tract herein described contains 29.091 acres

Thence South 00'09'25" East along the East line of the So. Way line of Louisiana Highway No. 170 (Vivian-Gilliam Hwy.);

Thence South 89'59'08' East, along the North line of the Southwest Quarter of the Northeast Quarter Said tract herein described contains 7,395 Acres.

1. AN ASSUMED BEARING OF NORTH ALONG THE WEST LINE OF THE SUBJECT TRACT WAS USED AS THE BASS OF BEARINGS FOR THIS SURVEY.

2. THIS PROPERTY IS LOCATED IN ZONE "X" (OUTSIDE THE 500 YEAR FLOOD PLAIN) PER FLOOD INSURANCE RATE MAP COMMUNITY PANEL NO. 22017C0369F, DATED APPL 6, 2000.

3. 1/2" IRON PIPES WERE SET AT ALL CORNERS UNLESS OTHERWISE SHOWN HEREON.
4. THIS SURVEY DOES NOT CONSTITUTE A RETRACEMENT SURVEY OF SECTION 6. BOUNDARY LINES SHOWN HEREON ARE BASED ON EXISTING MONUMENTATION AND EVIDENCE OF OCCUPANT HEREON ARE BASED ON EXISTING MONUMENTATION AND EVIDENCE OF OCCUPANT HEREON ARE

SURVEY CERTIFICATION
I HEREBY STATE THAT THIS SURVEY WAS PREPARED UNDER MY SUPERVISION IN ACCORDANCE WITH THE "MINIMUM STANDARDS FOR PROPERTY BOUNDARY SURVEYS" FOR A CLASS "C" SURVEY.



Garland D. Herring, P.L.S. Registered Professional Land Surveyor LA. LIC. NO. 4685

Alliance, IIIC. Alliance, Inc. Petroleum Square, Suite 100 Shreveport, LA 71107 1324 North Hearne Avenue Phone (318)221-7501

S00211-T02

RESOLUTION OF THE BOARD OF DIRECTORS OF THE CADDO WARD II INDUSTRIAL DEVELOPMENT CORPORATION

On a motion duly made by RONALD E. HALL and seconded by RONNIE ALLEN the following resolution was unanimously adopted at a regular meeting of the Board of Directors of the CADDO WARD II INDUSTRIAL DEVELOPMENT CORPORATION, held at 120 West Arkansas at Citizens Bank & Trust Company, Vivian, Louisiana, on December 5, 2002, pursuant to due notice according to the law and open to the public, at which meeting the majority of the members of the Board of Directors were present:

"WHEREAS, an offer has been made to sell the following described property, to wit:

TRACT 1:

A tract of land located in the Southwest Quarter of the Northeast Quarter of Section 6, Township 21 North, Range 15 West, Caddo Parish, Louisiana, and being more particularly described as follows:

From a 2 inch iron pipe at the Northwest corner of the Southwest Quarter of the Northeast Quarter of Section 6, Township 21 North, Range 15 West, Caddo Parish, Louisiana, being the Point of Beginning of the tract herein described;

Thence South 89°59'08' East, along the North line of the Southwest Quarter of the Northeast Quarter of said Section 6, a distance of 228.66 feet to a ½ inch iron pipe on the Westerly Right of Way line of Louisiana Highway No. 170 (Vivian-Gilliam Hwy):

Thence South 51°26'07' East along said Westerly Right of Way line, a distance of 1,356.73 feet to a ½ inch iron pipe on the East line of the Southwest Quarter of the Northeast Quarter of said Section 6;

Thence South 00°09'25" East along the East line of the Southwest Quarter of the Northeast Quarter of said Section 6, a distance of 484.00 feet to a 2 inch iron pipe on the South Line of the South west Quarter of the Northeast Quarter of said Section 6;

Thence South 89°56'58" West along the South line of the Southwest Quarter of the Northeast Quarter of said Section 6, a distance of 1,290.83 feet to a ½ inch iron pipe on the West line of the Southwest Quarter of the Northeast Quarter of said Section 6:

Thence North along the West line of the southwest Quarter of the Northeast Quarter of aid Section 6, a distance of 1,330.99 feet to the Point of Beginning;

Said tract herein described contains 29.091 acres.

TRACT 2:

A tract of land located in the Southwest Quarter of the Northeast Quarter of Section 6, Township 21 North, Range 15 West, Caddo Parish, Louisiana, and being more particularly described as follows:

From a 2 inch iron pipe as the Northeast corner of the Southwest Quarter of the Northeast Quarter of Section 6, Township 21 North, Range 15 West, Caddo Parish, Louisiana, Being the Point of Beginning of the tract herein described;

Thence South 00°09'25" East along the East line of the Southwest Quarter of the Northeast Quarter of said Section 6, a distance of 717.35 feet to a ½ inch iron pipe on the Easterly Right of Way line of Louisiana Highway No. 170 (Vivian -Gilliam Hwy):

Thence North 51°26'07' West along said Easterly Right of Way line, a distance of 1,151.07 feet to a ½ inch iron pipe on the North line of the Southwest Quarter of the Northeast Quarter of said Section 6;

Thence South 89°59'08' East, along the North line of the Southwest Quarter of the Northeast Quarter of said Section 6, a distance of 898.06 feet to the Point of Beginning;

Said tract herein described contains 7.395 Acres.

to the CADDO WARD II INDUSTRIAL DEVELOPMENT CORPORATION

"WHEREAS, the CADDO WARD II INDUSTRIAL DEVELOPMENT CORPORATION has determined that the purchase of the above described property is an integral and necessary step in furtherance of the purposes of the Corporation as defined by the Articles of Incorporation of the CADDO WARD II INDUSTRIAL DEVELOPMENT CORPORATION; and,

"NOW, THEREFORE, BE IT RESOLVED, That JAMES M. FRANCIS, President, be and he is hereby authorized for and on behalf of the CADDO WARD II INDUSTRIAL DEVELOPMENT CORPORATION, to purchase, the above referred to described property.

"BE IT FURTHER RESOLVED, That the sale of the above described property is to be purchased for a price of TWENTY ONE THOUSAND SIX HUNDRED AND NO/100'S (\$21,600.00) DOLLARS;

"BE IT FURTHER RESOLVED, That JAMES M. FRANCIS, President, is hereby authorized on behalf of the CADDO WARD II INDUSTRIAL DEVELOPMENT CORPORATION to sign and execute all deeds, and any other legal papers and documents necessary to consummate such purchase of said property of the CADDO WARD II INDUSTRIAL DEVELOPMENT CORPORATION as deemed by said President at his discretion as advisable, necessary and in the best interest of the CADDO WARD II INDUSTRIAL DEVELOPMENT CORPORATION"

The following vote was received by, RONALD E. HALL, RONNIE R. ALLEN, HAYWARD MCCORMICK, JAMES T. SIMS, and KENNETH BAIN.

AYES: 3 NAYS: 0 ABSENT: 2

CERTIFICATE

I, the undersigned, being the duly elected and acting Secretary of the CADDO WARD II INDUSTRIAL DEVELOPMENT CORPORATION hereby certify that the above and foregoing is a true and complete copy of the resolution duly and unanimously adopted by the Board of Directors of the CADDO WARD II INDUSTRIAL DEVELOPMENT CORPORATION on December 5, 2002.

I further certify, that according to the minute book of the CADDO WARD II
INDUSTRIAL DEVELOPMENT CORPORATION which is in my possession the
foregoing resolution has not been revoked, rescinded, or amended, directly or by
inference to this date.

Vivian, Caddo Parish, Louisiana, on December 5, 2002.

RONALD E. HALL SECRETARY, CADDO WARD II INDUSTRIAL DEVELOPMENT CORPORATION

C:\2002\Ward2\BarrowHeathInc\resolution.wpd

C 3616

1867702

GARY LOFTIN
CLERK OF COURT

FILED & RECORDED
CADDO PARISH
SHREVEPORT, LA.

1003 JUL - 9/A 11, 24

1014 JUL - 14

1017 JUL -

STATE OF LOUISIANA:

CASH SALE DEED

PARISH OF CADDO:

BE IT KNOWN, that this day, before me, the undersigned authority, a Notary Public, duly commissioned and qualified in and for the aforesaid state and parish, personally came and appeared:

BARROW HEATH COTTON VALLEY TIMBER, LTD, a Texas limited liability partnership, duly authorized to do business in the State of Louisiana, with an office as Post Office Box 4469, Longview, Texas 75606, represented herein by its General Partner, Barrow Heath, Inc., a Texas corporation, the General Partner being represented herein by Jim N. Heath, it's President, duly authorized to so act;

sometimes herein referred to as "Seller";

who declared that they do by these presents, **GRANT, BARGAIN, SELL, CONVEY and DELIVER,** without full guarantee of title, but with complete transfer and subrogation of all rights and actions against all former proprietors of the property herein conveyed unto:

CADDO WARD II INDUSTRIAL DEVELOPMENT CORPORATION (TIN 72-1302659), a non-profit Corporation organized under the Laws of the State of Louisiana, domiciled in Caddo Parish, Louisiana, with a mailing address of 120 West Arkansas. Vivian, Louisiana 71082; herein represented by JAMES M. FRANCIS, its President, duly authorized to act on its behalf, pursuant to a resolution of the Board of Directors of CADDO WARD II INDUSTRIAL DEVELOPMENT CORPORATION, a certified copy of said resolution is attached hereto and made a part hereof;

the following described property, to-wit:

Southwest Quarter of Section 5, Township 21 North, Range 15 West, Caddo Parish, Louisiana; Southeast Quarter of Section 6, Township 21 North, Range 15 West, Caddo Parish, Louisiana; South Half of Southwest Quarter of Section 6, Township 21 North, Range 15 West, Caddo Parish, Louisiana; and Northwest Quarter of Northwest Quarter of Section 8, Township 21 North, Range 15 West, Caddo Parish, Louisiana.

The above referred to property is being conveyed herein together with all buildings and improvements thereon and contains the following geographical numbers 211505-0-6; 211506-0-17; and 211508-0-12. The above referred to property being conveyed herein contains 437.63 acres more or less and being more fully shown on the survey prepared by Kenneth V. Hill, a professional land surveyor, on April 28, 2003, said survey being attached hereto and made a part hereof the Cash Sale Deed.

This sale is made subject to all recorded rights-of-way, easements, servitudes, existing oil, gas, and mineral leases and reservations and timber leases.

TO HAVE AND TO HOLD said described property unto said purchaser, their heirs and assigns forever.

This sale is made for the consideration of the sum of TWO HUNDRED FORTY THREE THOUSAND EIGHT HUNDRED SEVENTEEN AND NO/100'S (\$243,817.00) DOLLARS, cash in hand paid, the receipt of which is hereby acknowledged.

The certificate of mortgage is hereby waived by the parties, and evidence of the payment of taxes waived.

Taxes have been prorated as of the date of this sale, with Seller's portion thereof deducted from the purchase price. Purchaser agrees to pay to the taxing authority all past due taxes and all taxes for the current year when same become due.

DONE AND PASSED in said undersigned competent witnesses, on this t	he <u>14th</u> day of <u>May</u> , 2003.
ATTEST:	BARROW HEATH COTTON VALLEY TIMBER, LTD, VENDOR By: BARROW HEATH, INC. IT'S GENERAL PARTNER
Suren W. Cammok. Annotte Stanford	Jim n Leatr BY: Jim N. HEATH, President
Mun ottl Stauford <u>Landa</u> NOT In and for <u>Sheat</u> My Commission E	BLOUD ARY PUBLIC County, Texas xpires: 3 26 2007
STATE OF LOUISIANA:	
PARISH OF CADDO:	
DONE AND PASSED in said Caddo competent witnesses, on this the	Parish, Louisiana, in the presence of the undersigned day of, 2003.
ATTEST:	CADDO WARD II INDUSTRIAL DEVELOPMENT
Thereni Couron ey	BY: JAMES M. FRANCIS, President
	MINICK, NOTARY PUBLIC mission Is For Life

RESOLUTION OF THE BOARD OF DIRECTORS OF THE CADDO WARD II INDUSTRIAL DEVELOPMENT CORPORATION

On a motion duly made by **ERNEST AVRA** and seconded by **KENNY BAIN** the following resolution was unanimously adopted at a regular meeting of the Board of Directors of the **CADDO WARD II INDUSTRIAL DEVELOPMENT CORPORATION**, held at the 120 West Arkansas at Citizens Bank & Trust Company, Vivian, Louisiana, on May 1, 2003, pursuant to due notice according to the law and open to the public, at which meeting the majority of the members of the Board of Directors were present:

"WHEREAS, an offer has been made to sell the following described property, to wit:

Southwest Quarter of Section 5, Township 21 North, Range 15 West, Caddo Parish, Louisiana; Southeast Quarter of Section 6, Township 21 North, Range 15 West, Caddo Parish, Louisiana; South Half of Southwest Quarter of Section 6, Township 21 North, Range 15 West, Caddo Parish, Louisiana; and Northwest Quarter of Northwest Quarter of Section 8, Township 21 North, Range 15 West, Caddo Parish, Louisiana.

to the CADDO WARD II INDUSTRIAL DEVELOPMENT CORPORATION

"WHEREAS, the CADDO WARD II INDUSTRIAL DEVELOPMENT CORPORATION has determined that the purchase of the above described property is an integral and necessary step in furtherance of the purposes of the Corporation as defined by the Articles of Incorporation of the CADDO WARD II INDUSTRIAL DEVELOPMENT CORPORATION; and,

"NOW, THEREFORE, BE IT RESOLVED, That JAMES M. FRANCIS, President, be and he is hereby authorized for and on behalf of the CADDO WARD II INDUSTRIAL DEVELOPMENT CORPORATION, to purchase, the following property to wit:

Southwest Quarter of Section 5, Township 21 North, Range 15 West, Caddo Parish, Louisiana; Southeast Quarter of Section 6, Township 21 North, Range 15 West, Caddo Parish, Louisiana; South Half of Southwest Quarter of Section 6, Township 21 North, Range 15 West, Caddo Parish, Louisiana; and Northwest Quarter of Northwest Quarter of Section 8, Township 21 North, Range 15 West, Caddo Parish, Louisiana.

"BE IT FURTHER RESOLVED, That the sale of the above described property is to be purchased for a price of \$243,817.00.

"BE IT FURTHER RESOLVED, That JAMES M. FRANCIS, President, is hereby authorized on behalf of the CADDO WARD II INDUSTRIAL DEVELOPMENT CORPORATION to sign and execute all deeds, and any other legal papers and documents necessary to consummate such purchase of said property of the CADDO WARD II INDUSTRIAL DEVELOPMENT CORPORATION as deemed by said President at his discretion as advisable, necessary and in the best interest of the CADDO WARD II INDUSTRIAL DEVELOPMENT CORPORATION"

The following vote was received by, RONALD E. HALL, RONNIE R. ALLEN, JAMES

T. SIMS, KENNETH BAIN, HAYWARD MCCORMICK and ERNEST AVRA.

AYES: 5

NAYS: 0__

ABSENT: 1

CERTIFICATE

I, the undersigned, being the duly elected and acting Secretary of the CADDO WARD II INDUSTRIAL DEVELOPMENT CORPORATION hereby certify that the above and foregoing is a true and complete copy of the resolution duly and unanimously adopted by the Board of Directors of the CADDO WARD II INDUSTRIAL DEVELOPMENT CORPORATION on May 1, 2003.

I further certify, that according to the minute book of the CADDO WARD II INDUSTRIAL DEVELOPMENT CORPORATION which is in my possession the foregoing resolution has not been revoked, rescinded, or amended, directly or by inference to this date.


Vivian, Caddo Parish, Louisiana, on May 29, 2003.

RONALD E. HALL

SECRETARY, CADDO WARD II INDUSTRIAL

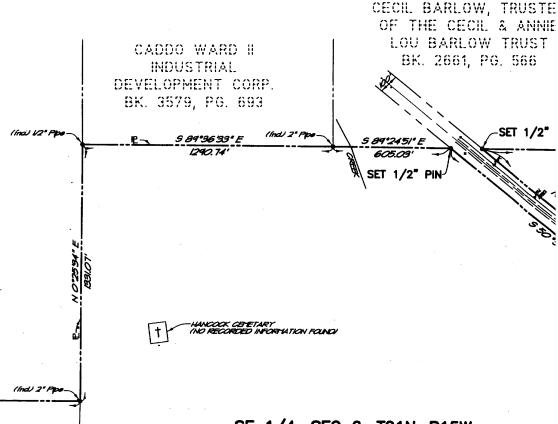
DEVELOPMENT CORPORATION

P:\2002\Ward2\BarrowHeathInc\440acres\resolutiontopurchase.wpd



BOUNDARY SURVEY

Of two tracts of land containing a total of 437.634 Southwest 1/4, and the Southeast 1/4 of Section Northwest 1/4, Northwest 1/4 of Section 8, Townsh Louisiana.



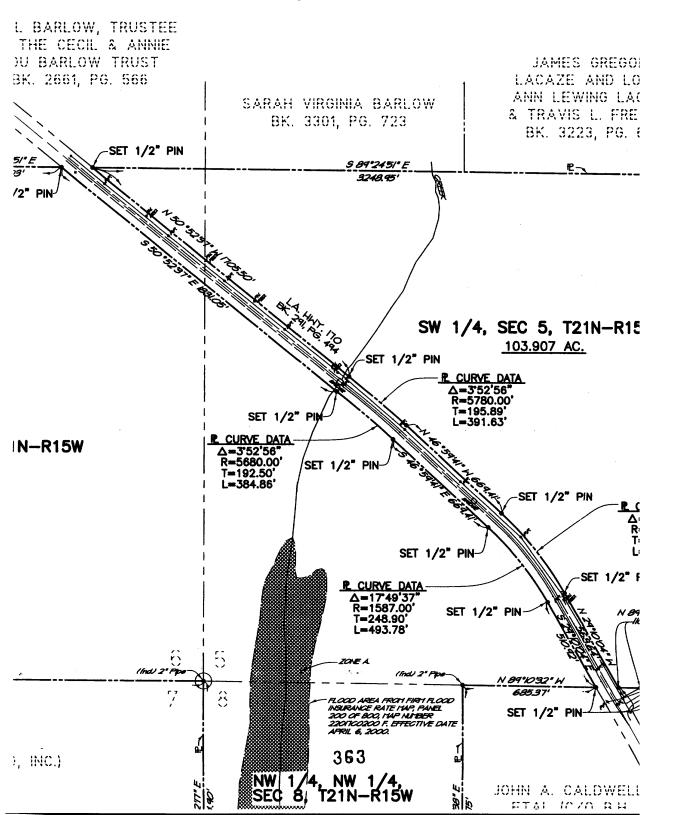
SE 1/4, SEC 6, T21N-R15W 333.727 AC.

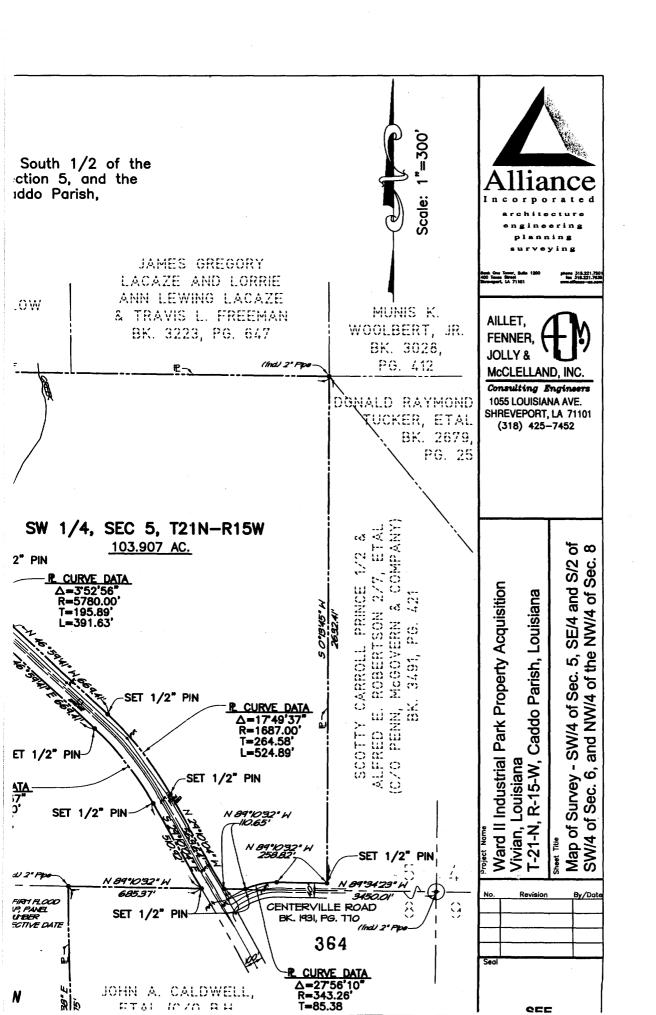
N-R15W

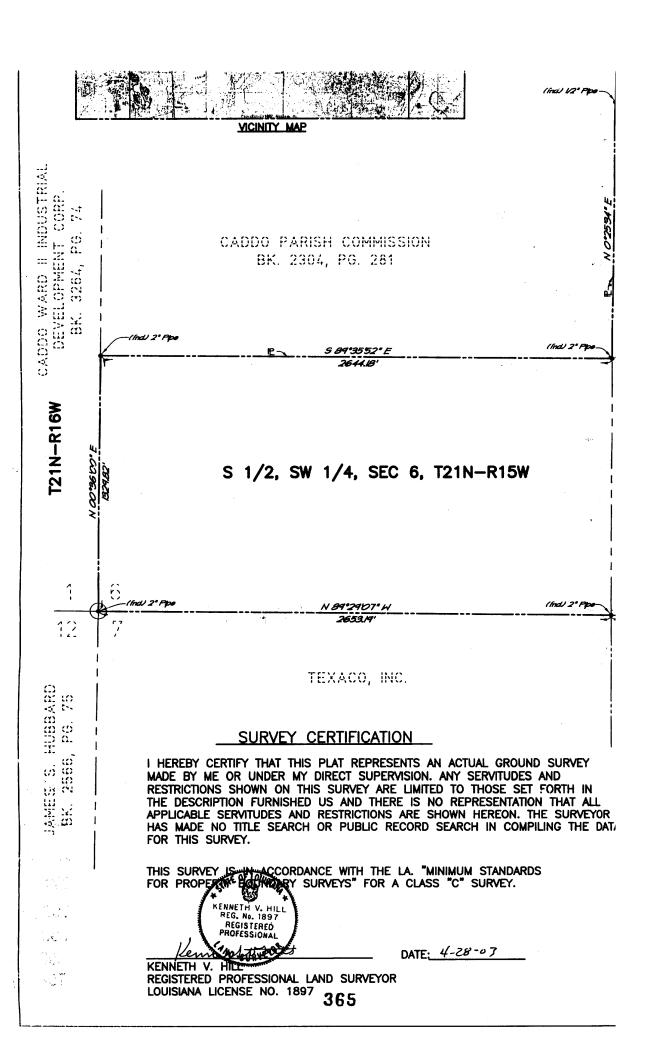
(Ind) 2° Ppo P N 39°3, 3° W > (Ind) 2

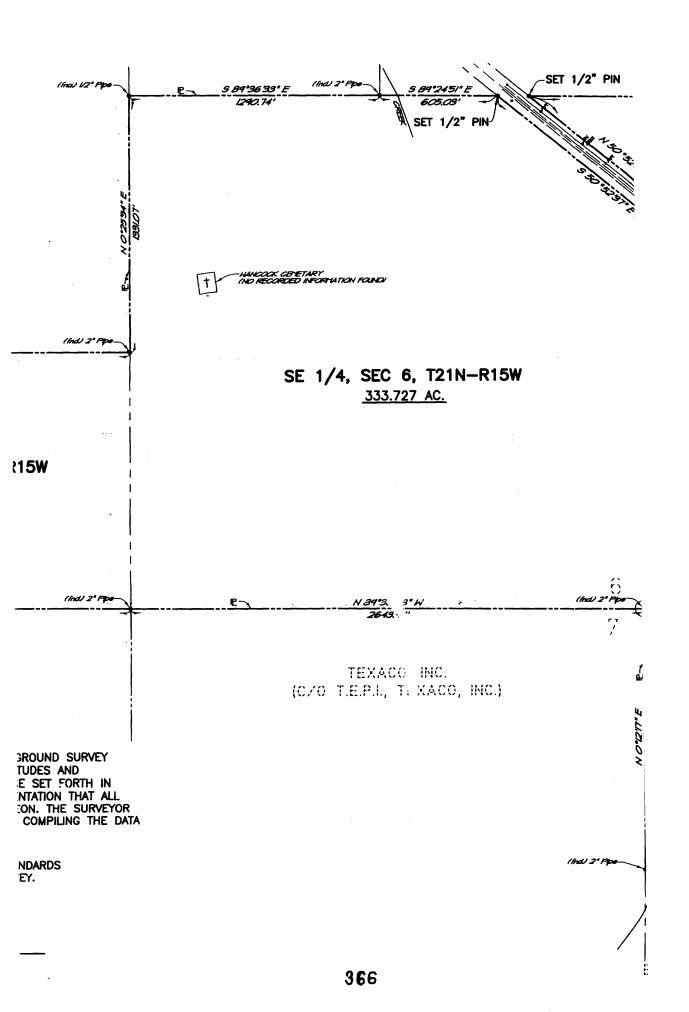
TEXACO INC. (CZO T.E.P.I., TEXACO, INC.)

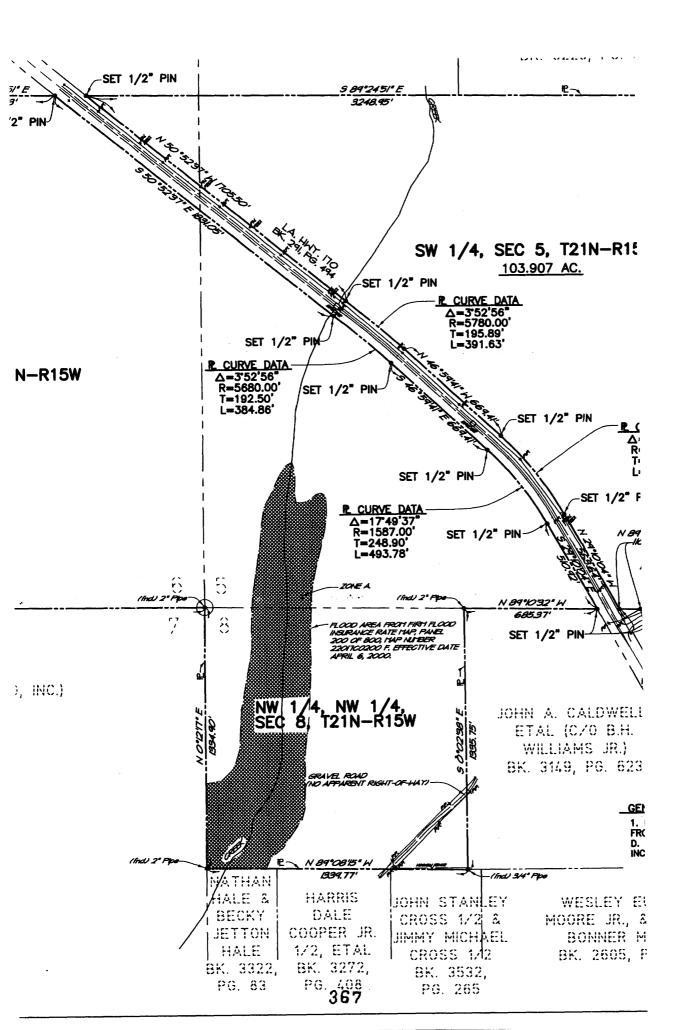
g a total of 437.634 acres, more or less, being the South 1/2 of the ast 1/4 of Section 6, and the Southwest 1/4 of Section 5, and the of Section 8, Township 21 North, Range 15 West, Caddo Parish,

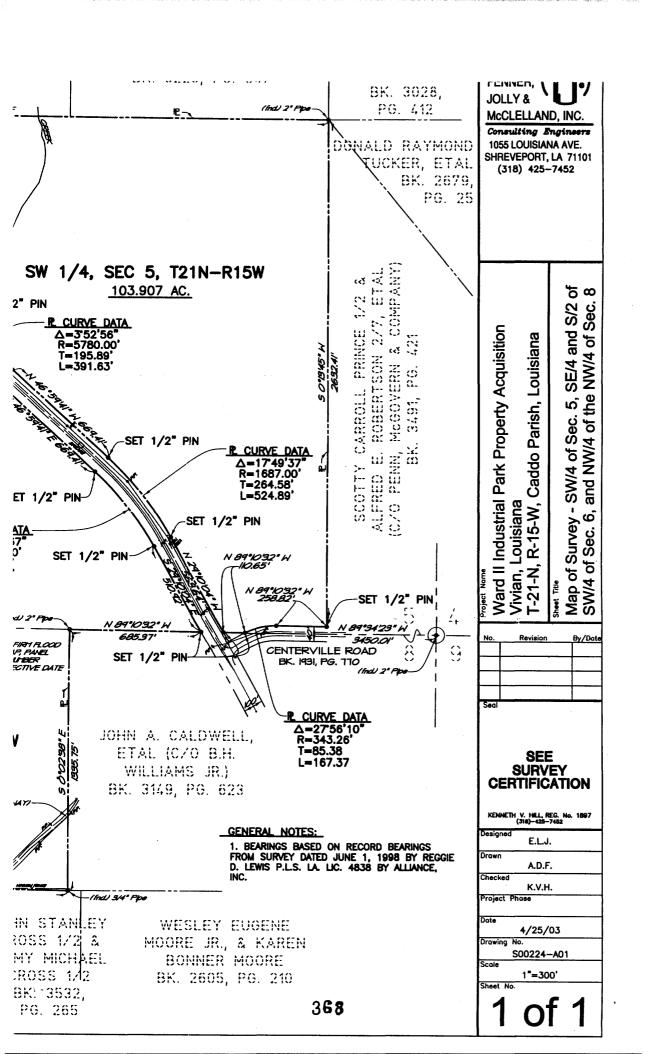












RECORDS REVIEW DOCUMENTATION

Ward II Industrial Park

Roy Hoppy Hopkins Drive Vivian, LA 71082

Inquiry Number: 6590116.2s

July 23, 2021

EDR Area / Corridor Report



TABLE OF CONTENTS

SECTION	PAGE
Executive Summary	ES1
Mapped Sites Summary	2
Key Map.	2
Map Findings Summary	3
Focus Maps	7
Map Findings.	25
Orphan Summary	OR-1
Government Records Searched/Data Currency Tracking	GR-1

Thank you for your business.Please contact EDR at 1-800-352-0050 with any questions or comments.

Disclaimer - Copyright and Trademark Notice

This Report contains certain information obtained from a variety of public and other sources reasonably available to Environmental Data Resources, Inc. It cannot be concluded from this Report that coverage information for the target and surrounding properties does not exist from other sources. NO WARRANTY EXPRESSED OR IMPLIED, IS MADE WHATSOEVER IN CONNECTION WITH THIS REPORT. ENVIRONMENTAL DATA RESOURCES, INC. SPECIFICALLY DISCLAIMS THE MAKING OF ANY SUCH WARRANTIES, INCLUDING WITHOUT LIMITATION, MERCHANTABILITY OR FITNESS FOR A PARTICULAR USE OR PURPOSE. ALL RISK IS ASSUMED BY THE USER. IN NO EVENT SHALL ENVIRONMENTAL DATA RESOURCES, INC. BE LIABLE TO ANYONE, WHETHER ARISING OUT OF ERRORS OR OMISSIONS, NEGLIGENCE, ACCIDENT OR ANY OTHER CAUSE, FOR ANY LOSS OF DAMAGE, INCLUDING, WITHOUT LIMITATION, SPECIAL, INCIDENTAL, CONSEQUENTIAL, OR EXEMPLARY DAMAGES. ANY LIABILITY ON THE PART OF ENVIRONMENTAL DATA RESOURCES, INC. IS STRICTLY LIMITED TO A REFUND OF THE AMOUNT PAID FOR THIS REPORT. Purchaser accepts this Report "AS IS". Any analyses, estimates, ratings, environmental risk levels or risk codes provided in this Report are provided for illustrative purposes only, and are not intended to provide, nor should they be interpreted as providing any facts regarding, or prediction or forecast of, any environmental risk for any property. Only a Phase I Environmental Site Assessment performed by an environmental professional can provide information regarding the environmental risk for any property. Additionally, the information provided in this Report is not to be construed as legal advice.

Copyright 2020 by Environmental Data Resources, Inc. All rights reserved. Reproduction in any media or format, in whole or in part, of any report or map of Environmental Data Resources, Inc., or its affiliates, is prohibited without prior written permission.

EDR and its logos (including Sanborn and Sanborn Map) are trademarks of Environmental Data Resources, Inc. or its affiliates. All other trademarks used herein are the property of their respective owners.

EXECUTIVE SUMMARY

A search of available environmental records was conducted by Environmental Data Resources, Inc (EDR). The report was designed to assist parties seeking to meet the search requirements of EPA's Standards and Practices for All Appropriate Inquiries (40 CFR Part 312), the ASTM Standard Practice for Environmental Site Assessments (E 1527-13), the ASTM Standard Practice for Environmental Site Assessments for Forestland or Rural Property (E 2247-16), the ASTM Standard Practice for Limited Environmental Due Diligence: Transaction Screen Process (E 1528-14) or custom requirements developed for the evaluation of environmental risk associated with a parcel of real estate.

SUBJECT PROPERTY INFORMATION

ADDRESS

ROY HOPPY HOPKINS DRIVE VIVIAN, LA 71082

TARGET PROPERTY SEARCH RESULTS

The Target Property was identified in the following databases.

Page Numbers and Map Identifications refer to the EDR Area/Corridor Report where detailed data on individual sites can be reviewed.

Sites listed in **bold italics** are in multiple databases.

ADDITIONAL ENVIRONMENTAL RECORDS

Other Ascertainable Records

UIC: Underground Injection Wells Listing

A review of the UIC list, as provided by EDR, and dated 02/02/2021 has revealed that there is 1 UIC site within the requested target property.

Site	Address	Map ID / Focus Map(s)	Page
EXXON SWD		1/6	24

SURROUNDING SITES: SEARCH RESULTS

Surrounding sites were identified in the following databases.

Page Numbers and Map Identifications refer to the EDR Area/Corridor Report where detailed data on individual sites can be reviewed.

Sites listed in bold italics are in multiple databases.

Unmappable (orphan) sites are not considered in the foregoing analysis.

EXECUTIVE SUMMARY

STANDARD ENVIRONMENTAL RECORDS

Federal RCRA CORRACTS facilities list

CORRACTS: Corrective Action Report

A review of the CORRACTS list, as provided by EDR, and dated 03/22/2021 has revealed that there is 1 CORRACTS site within approximately1 mile of the requested target property.

<u>Site</u>	Address	Direction / Distance	Map ID / Focus Map(s)	Page	
SUPERIOR TIE AND TIM	14800 HIGHWAY 1	S 1/2 - 1 (0.572 mi.)	A3/7	26	
EPA ID:: LAD980622054					

ADDITIONAL ENVIRONMENTAL RECORDS

Local Lists of Hazardous waste / Contaminated Sites

DEL SHWS: Deleted Potential & Confirmed Sites

A review of the DEL SHWS list, as provided by EDR, and dated 04/08/2021 has revealed that there is 1 DEL SHWS site within approximately1 mile of the requested target property.

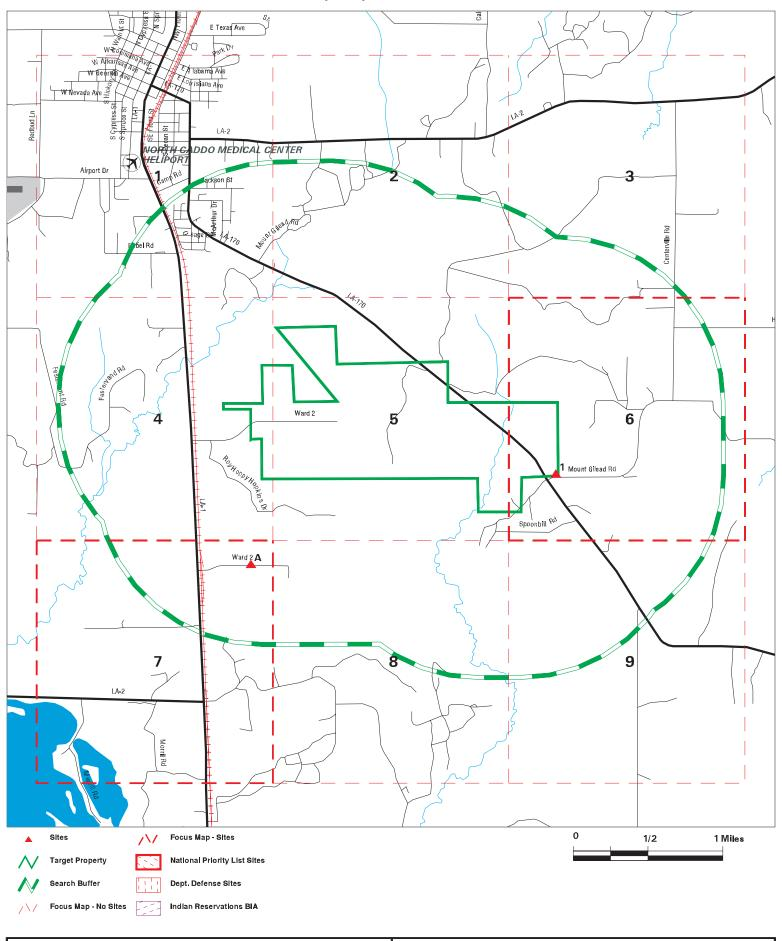
Site	Address	Direction / Distance	Map ID / Focus Map(s)	Page	
SUPERIOR TIE & TIMBE	14800 HWY 1	S 1/2 - 1 (0.572 mi.)	A2/7	25	
AI #: 4379					

MAPPED SITES SUMMARY

Target Property: ROY HOPPY HOPKINS DRIVE VIVIAN, LA 71082

MAP ID / FOCUS MAP	SITE NAME	ADDRESS	DATABASE ACRONYMS	DIST ((ft. & m CTION	i.)
1/6	EXXON SWD		UIC	TP		
A2 / 7	SUPERIOR TIE & TIMBE	14800 HWY 1	DEL SHWS, NPDES, REM	3018	0.572	South
A3 / 7	SUPERIOR TIE AND TIM	14800 HIGHWAY 1	SEMS-ARCHIVE, CORRACTS, RCRA-TSDF, RCRA	N-3018	0.572	South

Key Map - 6590116.2s



SITE NAME: Ward II Industrial Park ADDRESS: Roy Hoppy Hopkins Dri ADDRESS: Roy Hoppy Hopkins Drive CITY/STATE: Vivian LA

ZIP: 71082 CLIENT: Headwaters CONTACT: Pamela Hall Headwaters Inc. INQUIRY#: 6590116.2s DATE: 07/23/21

6:59 PM

Database	Search Distance (Miles)	Target Property	< 1/8	1/8 - 1/4	1/4 - 1/2	1/2 - 1	>1	Total Plotted
STANDARD ENVIRONMEN	TAL RECORDS	<u>s</u>						
Federal NPL site list								
NPL Proposed NPL NPL LIENS	1.000 1.000 1.000		0 0 0	0 0 0	0 0 0	0 0 0	NR NR NR	0 0 0
Federal Delisted NPL site	e list							
Delisted NPL	1.000		0	0	0	0	NR	0
Federal CERCLIS list								
FEDERAL FACILITY SEMS	0.500 0.500		0 0	0 0	0 0	NR NR	NR NR	0 0
Federal CERCLIS NFRAP	site list							
SEMS-ARCHIVE	0.500		0	0	0	NR	NR	0
Federal RCRA CORRACT	S facilities li	st						
CORRACTS	1.000		0	0	0	1	NR	1
Federal RCRA non-CORF	RACTS TSD f	acilities list						
RCRA-TSDF	0.500		0	0	0	NR	NR	0
Federal RCRA generators	s list							
RCRA-LQG RCRA-SQG RCRA-VSQG	0.250 0.250 0.250		0 0 0	0 0 0	NR NR NR	NR NR NR	NR NR NR	0 0 0
Federal institutional cont engineering controls reg								
LUCIS US ENG CONTROLS US INST CONTROLS	0.500 0.500 0.500		0 0 0	0 0 0	0 0 0	NR NR NR	NR NR NR	0 0 0
Federal ERNS list								
ERNS	TP		NR	NR	NR	NR	NR	0
State- and tribal - equival	ent CERCLIS	8						
SHWS	1.000		0	0	0	0	NR	0
State and tribal landfill an solid waste disposal site								
SWF/LF DEBRIS HIST DEBRIS	0.500 0.500 0.500		0 0 0	0 0 0	0 0 0	NR NR NR	NR NR NR	0 0 0
State and tribal leaking s	torage tank l	ists						
LUST INDIAN LUST	0.500 0.500		0 0	0 0	0 0	NR NR	NR NR	0 0

Database	Search Distance (Miles)	Target Property	< 1/8	1/8 - 1/4	1/4 - 1/2	1/2 - 1	> 1	Total Plotted
HIST LUST	0.500		0	0	0	NR	NR	0
State and tribal register	ed storage tar	ık lists						
FEMA UST UST INDIAN UST	0.250 0.250 0.250		0 0 0	0 0 0	NR NR NR	NR NR NR	NR NR NR	0 0 0
State and tribal institutional control / engineering control registries								
AUL	0.500		0	0	0	NR	NR	0
State and tribal voluntal	ry cleanup site	es						
VCP INDIAN VCP	0.500 0.500		0 0	0 0	0 0	NR NR	NR NR	0 0
State and tribal Brownfi	elds sites							
BROWNFIELDS	0.500		0	0	0	NR	NR	0
ADDITIONAL ENVIRONMI	ENTAL RECORI	os es						
Local Brownfield lists								
US BROWNFIELDS	0.500		0	0	0	NR	NR	0
Local Lists of Landfill / Waste Disposal Sites			Ū	Ü	O	IVIX	IVIX	Ü
SWRCY INDIAN ODI DEBRIS REGION 9 ODI IHS OPEN DUMPS	0.500 0.500 0.500 0.500 0.500		0 0 0 0	0 0 0 0	0 0 0 0	NR NR NR NR NR	NR NR NR NR NR	0 0 0 0
Local Lists of Hazardou Contaminated Sites	s waste /							
US HIST CDL CDL DEL SHWS US CDL	TP TP 1.000 TP		NR NR 0 NR	NR NR 0 NR	NR NR 0 NR	NR NR 1 NR	NR NR NR NR	0 0 1 0
Local Land Records								
LIENS LIENS 2	TP TP		NR NR	NR NR	NR NR	NR NR	NR NR	0 0
Records of Emergency	Release Repo	rts						
HMIRS SPILLS SPILLS 90	TP TP TP		NR NR NR	NR NR NR	NR NR NR	NR NR NR	NR NR NR	0 0 0
Other Ascertainable Rec	cords							
RCRA NonGen / NLR FUDS	0.250 1.000		0	0 0	NR 0	NR 0	NR NR	0 0

Database	Search Distance (Miles)	Target Property	< 1/8	1/8 - 1/4	1/4 - 1/2	1/2 - 1	> 1	Total Plotted
DOD	1.000		0	0	0	0	NR	0
SCRD DRYCLEANERS	0.500		0	0	0	NR	NR	0
US FIN ASSUR	TP		NR	NR	NR	NR	NR	0
EPA WATCH LIST	TP		NR	NR	NR	NR	NR	0
2020 COR ACTION	0.250		0	0	NR	NR	NR	0
TSCA TRIS	TP TP		NR NR	NR NR	NR NR	NR NR	NR NR	0
SSTS	TP		NR NR	NR NR	NR NR	NR NR	NR NR	0 0
ROD	1.000		0	0	0	0	NR	0
RMP	TP		NR	NR	NR	NR	NR	0
RAATS	TP		NR	NR	NR	NR	NR	0
PRP	TP		NR	NR	NR	NR	NR	0
PADS	TP		NR	NR	NR	NR	NR	Ö
ICIS	TP		NR	NR	NR	NR	NR	0
FTTS	TP		NR	NR	NR	NR	NR	0
MLTS	TP		NR	NR	NR	NR	NR	0
COAL ASH DOE	TP		NR	NR	NR	NR	NR	0
COAL ASH EPA	0.500		0	0	0	NR	NR	0
PCB TRANSFORMER	TP		NR	NR	NR	NR	NR	0
RADINFO	TP		NR	NR	NR	NR	NR	0
HIST FTTS	TP		NR	NR	NR	NR	NR	0
DOT OPS	TP		NR	NR	NR	NR	NR	0
CONSENT INDIAN RESERV	1.000 1.000		0 0	0 0	0 0	0 0	NR NR	0 0
FUSRAP	1.000		0	0	0	0	NR	0
UMTRA	0.500		0	0	0	NR	NR	0
LEAD SMELTERS	TP		NR	NR	NŘ	NR	NR	0
US AIRS	TP		NR	NR	NR	NR	NR	Ö
US MINES	0.250		0	0	NR	NR	NR	Ö
ABANDONED MINES	0.250		0	0	NR	NR	NR	0
FINDS	TP		NR	NR	NR	NR	NR	0
ECHO	TP		NR	NR	NR	NR	NR	0
DOCKET HWC	TP		NR	NR	NR	NR	NR	0
UXO	1.000		0	0	0	0	NR	0
FUELS PROGRAM	0.250		0	0	NR	NR	NR	0
ACRECTOS	TP		NR	NR	NR	NR	NR	0
ASBESTOS COAL ASH	TP 0.500		NR 0	NR 0	NR 0	NR NR	NR NR	0 0
DRYCLEANERS	0.250		0	0	NR	NR	NR	0
Financial Assurance	0.230 TP		NR	NR	NR	NR	NR	0
NPDES	TP		NR	NR	NR	NR	NR	0
REM	0.500		0	0	0	NR	NR	Ö
UIC	TP	1	NR	NR	NR	NR	NR	1
MINES MRDS	TP		NR	NR	NR	NR	NR	0
EDR HIGH RISK HISTORIC	CAL RECORDS							
EDR Exclusive Records								
EDR MGP	1.000		0	0	0	0	NR	0
EDR Hist Auto	0.125		Ō	NR	NR	NR	NR	Ō

Database	Search Distance (Miles)	Target Property	< 1/8	1/8 - 1/4	1/4 - 1/2	1/2 - 1	> 1	Total Plotted
EDR Hist Cleaner	0.125		0	NR	NR	NR	NR	0
EDR RECOVERED GOVERNMENT ARCHIVES								
Exclusive Recovered G	ovt. Archives							
RGA HWS	TP		NR	NR	NR	NR	NR	0
RGA LF	TP		NR	NR	NR	NR	NR	0
RGA LUST	TP		NR	NR	NR	NR	NR	0
- Totals		1	0	0	0	2	0	3

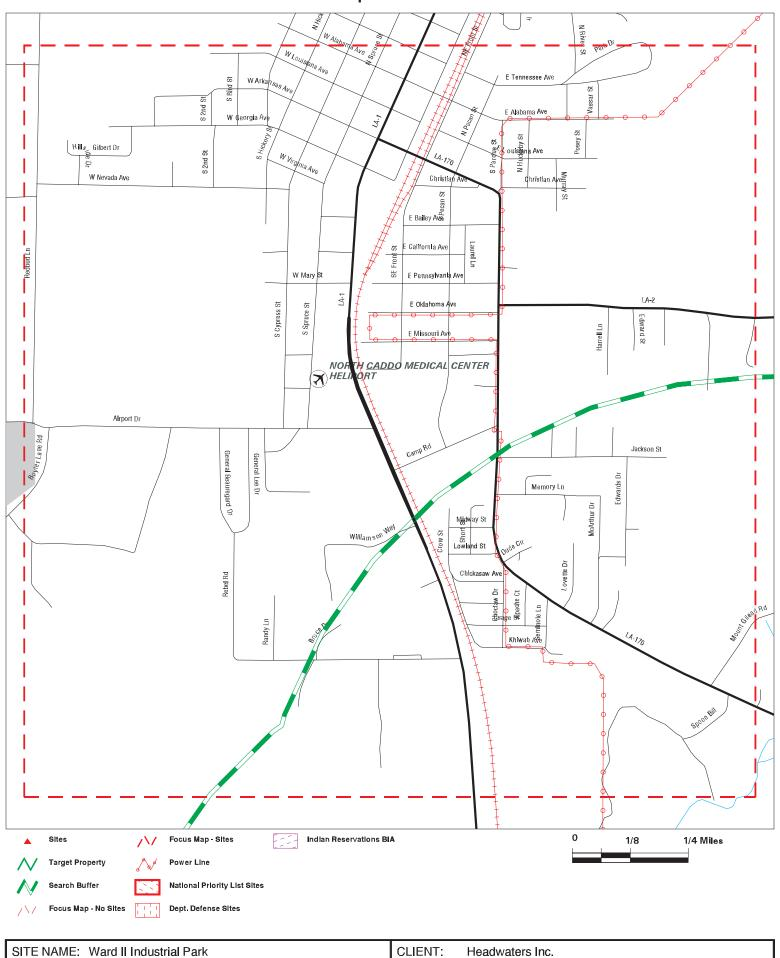
NOTES:

TP = Target Property

NR = Not Requested at this Search Distance

Sites may be listed in more than one database

Focus Map - 1 - 6590116.2s



ADDRESS: Roy Hoppy Hopkins Drive CITY/STATE: Vivian LA

ZIP: 71082 CLIENT: Headwaters Inc. CONTACT: Pamela Hall INQUIRY#: 6590116.2s DATE: 07/23/21

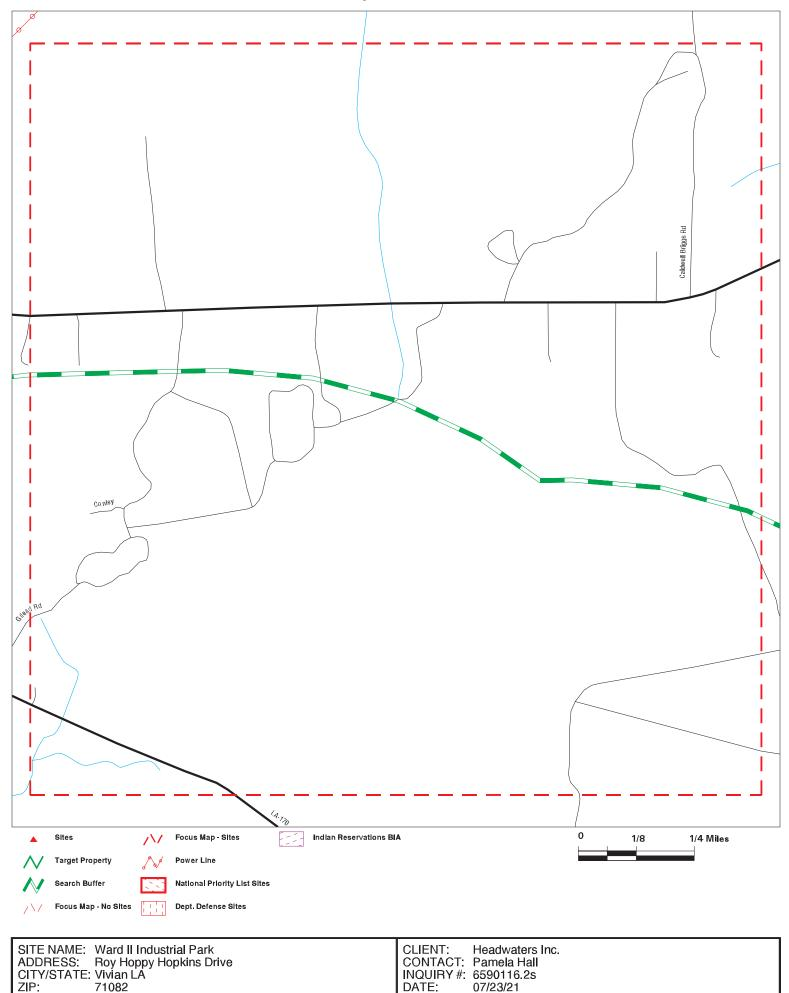
MAPPED SITES SUMMARY - FOCUS MAP 1

Target Property: ROY HOPPY HOPKINS DRIVE VIVIAN, LA 71082

MAP ID / DIST (ft. & mi.)
FOCUS MAP SITE NAME ADDRESS DATABASE ACRONYMS DIRECTION

NO MAPPED SITES FOUND

Focus Map - 2 - 6590116.2s



Copyright © 2021 EDR, Inc. © 2015 TomTom Rel. 2015.

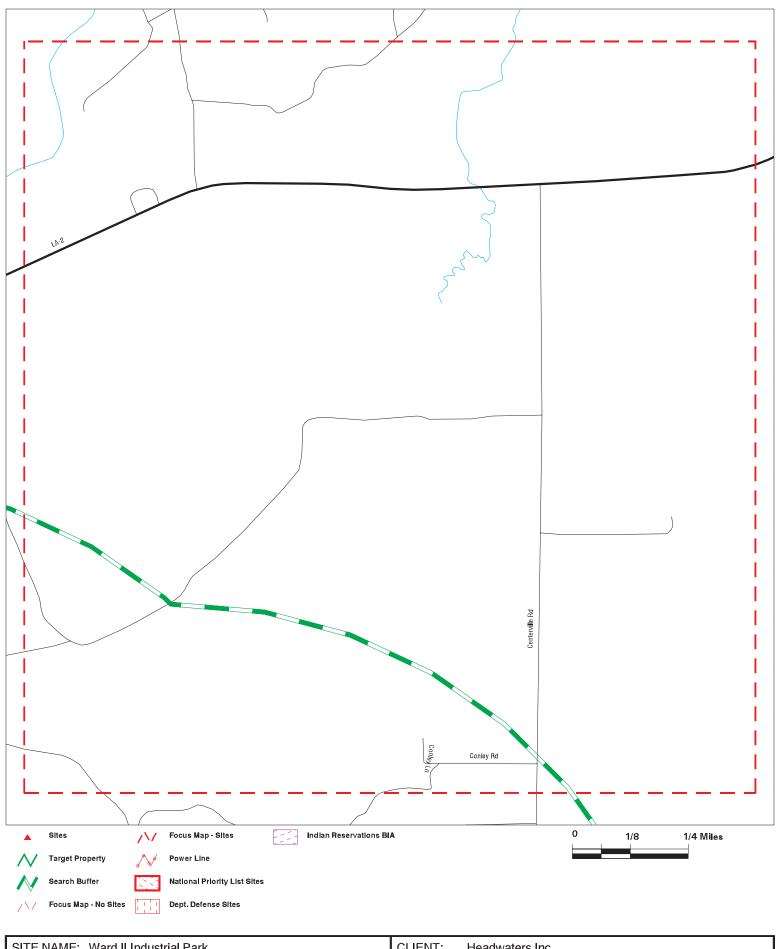
MAPPED SITES SUMMARY - FOCUS MAP 2

Target Property: ROY HOPPY HOPKINS DRIVE VIVIAN, LA 71082

MAP ID / DIST (ft. & mi.) FOCUS MAP SITE NAME ADDRESS DATABASE ACRONYMS DIRECTION

NO MAPPED SITES FOUND

Focus Map - 3 - 6590116.2s



SITE NAME: Ward II Industrial Park ADDRESS: Roy Hoppy Hopkins Dr ADDRESS: Roy Hoppy Hopkins Drive CITY/STATE: Vivian LA

ZIP: 71082 CLIENT: Headwaters CONTACT: Pamela Hall Headwaters Inc. INQUIRY#: 6590116.2s DATE: 07/23/21

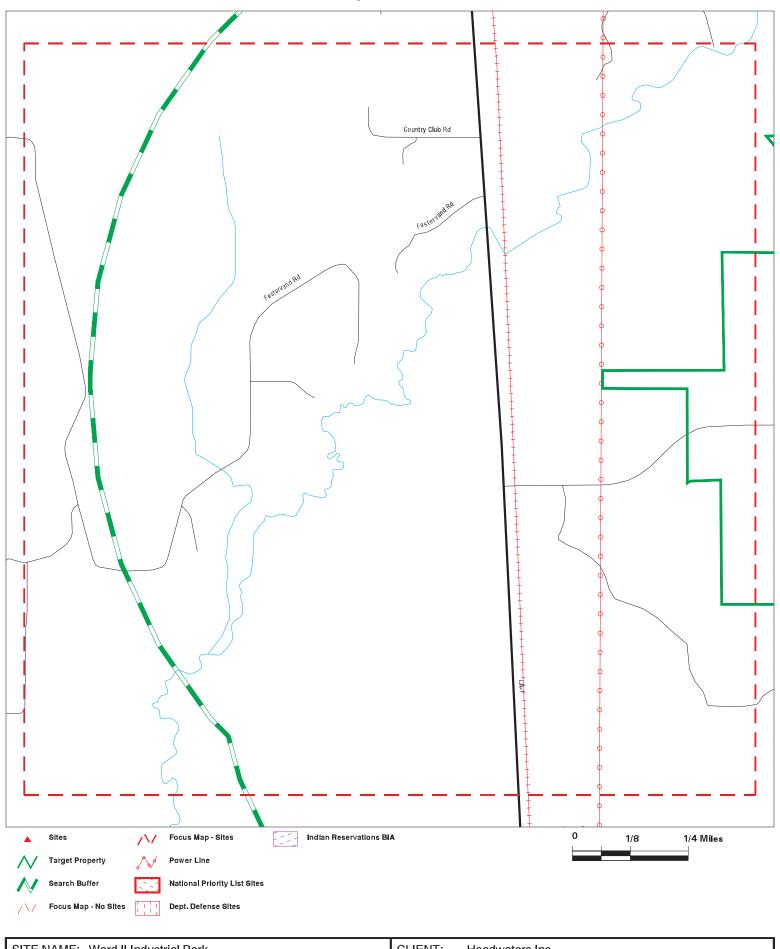
MAPPED SITES SUMMARY - FOCUS MAP 3

Target Property: ROY HOPPY HOPKINS DRIVE VIVIAN, LA 71082

MAP ID / DIST (ft. & mi.)
FOCUS MAP SITE NAME ADDRESS DATABASE ACRONYMS DIRECTION

NO MAPPED SITES FOUND

Focus Map - 4 - 6590116.2s



SITE NAME: Ward II Industrial Park ADDRESS: Roy Hoppy Hopkins Drive CITY/STATE: Vivian LA ZIP: 71082 CLIENT: Headwaters Inc. CONTACT: Pamela Hall INQUIRY #: 6590116.2s DATE: 07/23/21

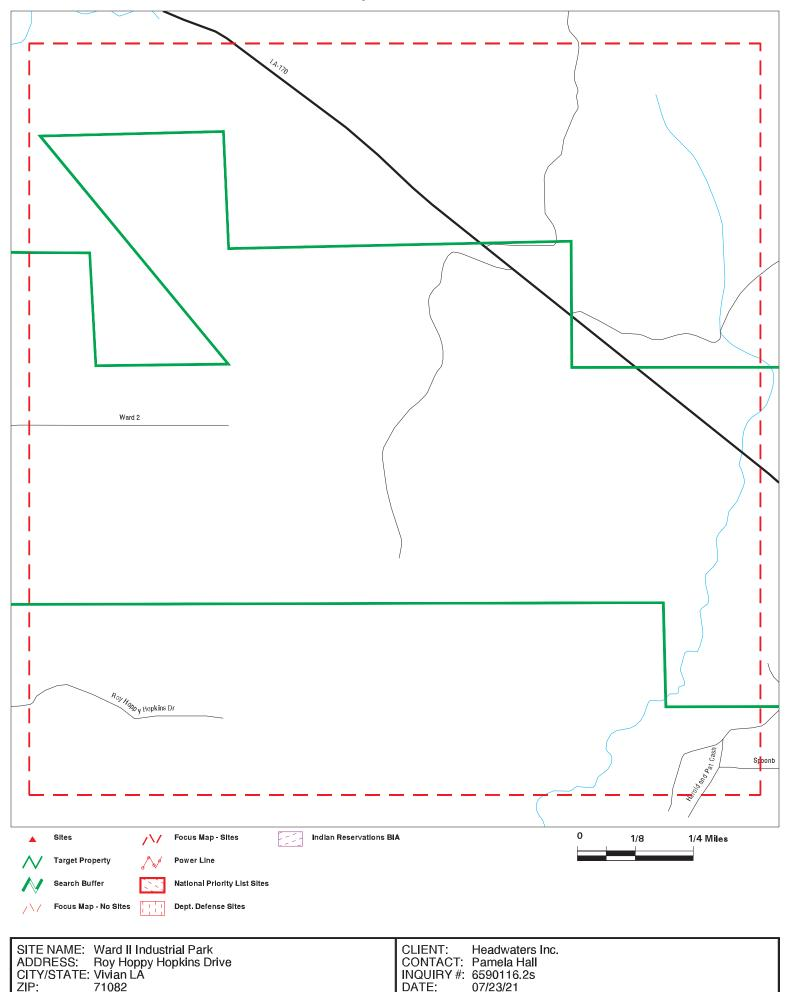
MAPPED SITES SUMMARY - FOCUS MAP 4

Target Property: ROY HOPPY HOPKINS DRIVE VIVIAN, LA 71082

MAP ID / DIST (ft. & mi.)
FOCUS MAP SITE NAME ADDRESS DATABASE ACRONYMS DIRECTION

NO MAPPED SITES FOUND

Focus Map - 5 - 6590116.2s



Copyright © 2021 EDR, Inc. © 2015 TomTom Rel. 2015.

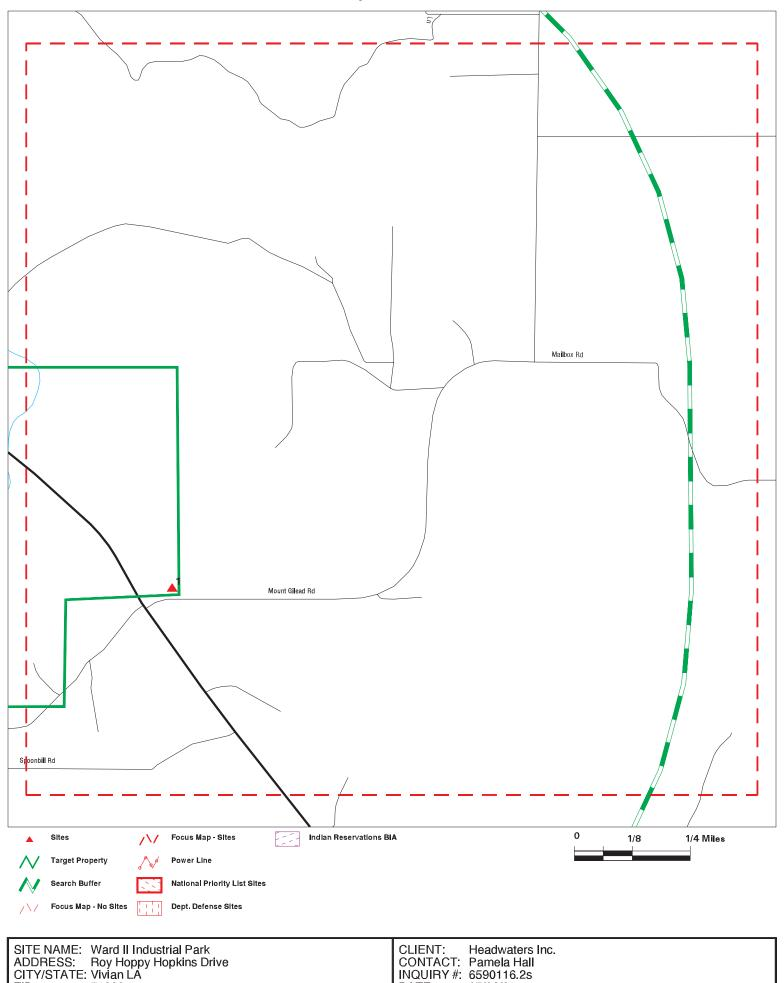
MAPPED SITES SUMMARY - FOCUS MAP 5

Target Property: ROY HOPPY HOPKINS DRIVE VIVIAN, LA 71082

MAP ID / DIST (ft. & mi.) FOCUS MAP SITE NAME ADDRESS DATABASE ACRONYMS DIRECTION

NO MAPPED SITES FOUND

Focus Map - 6 - 6590116.2s



Copyright © 2021 EDR, Inc. © 2015 TomTom Rel. 2015.

INQUIRY#: 6590116.2s

07/23/21

DATE:

ZIP:

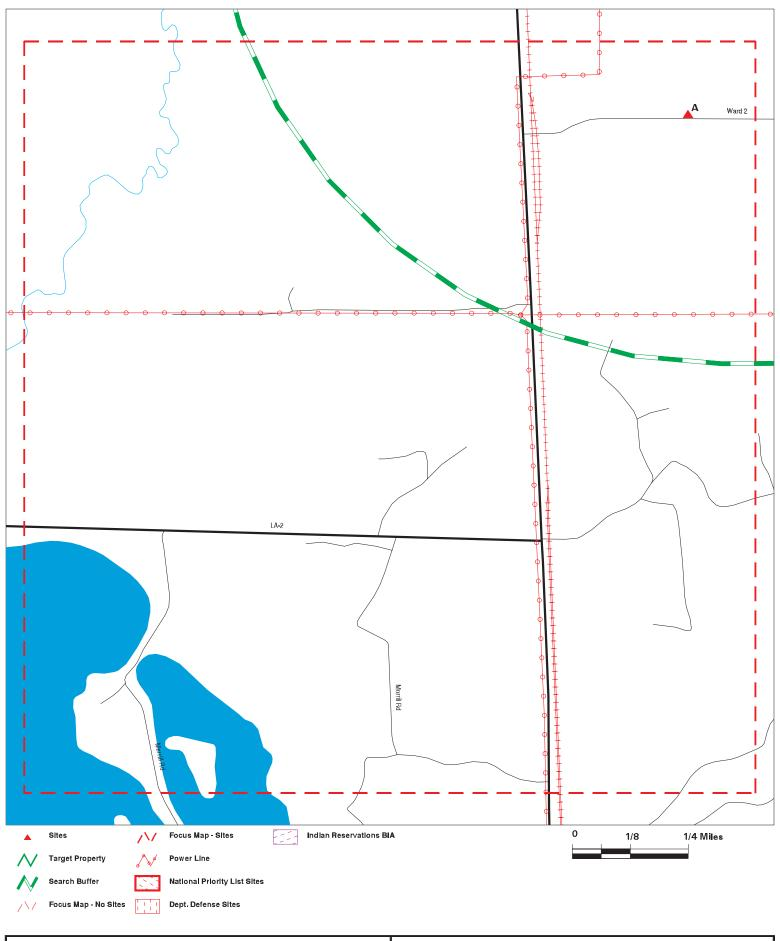
71082

MAPPED SITES SUMMARY - FOCUS MAP 6

Target Property: ROY HOPPY HOPKINS DRIVE VIVIAN, LA 71082

MAP ID /				DIST (ft. & mi.)
FOCUS MAP	SITE NAME	ADDRESS	DATABASE ACRONYMS	DIRECTION
1/6	EXXON SWD		UIC	TP

Focus Map - 7 - 6590116.2s



SITE NAME: Ward II Industrial Park ADDRESS: Roy Hoppy Hopkins Dr ADDRESS: Roy Hoppy Hopkins Drive CITY/STATE: Vivian LA

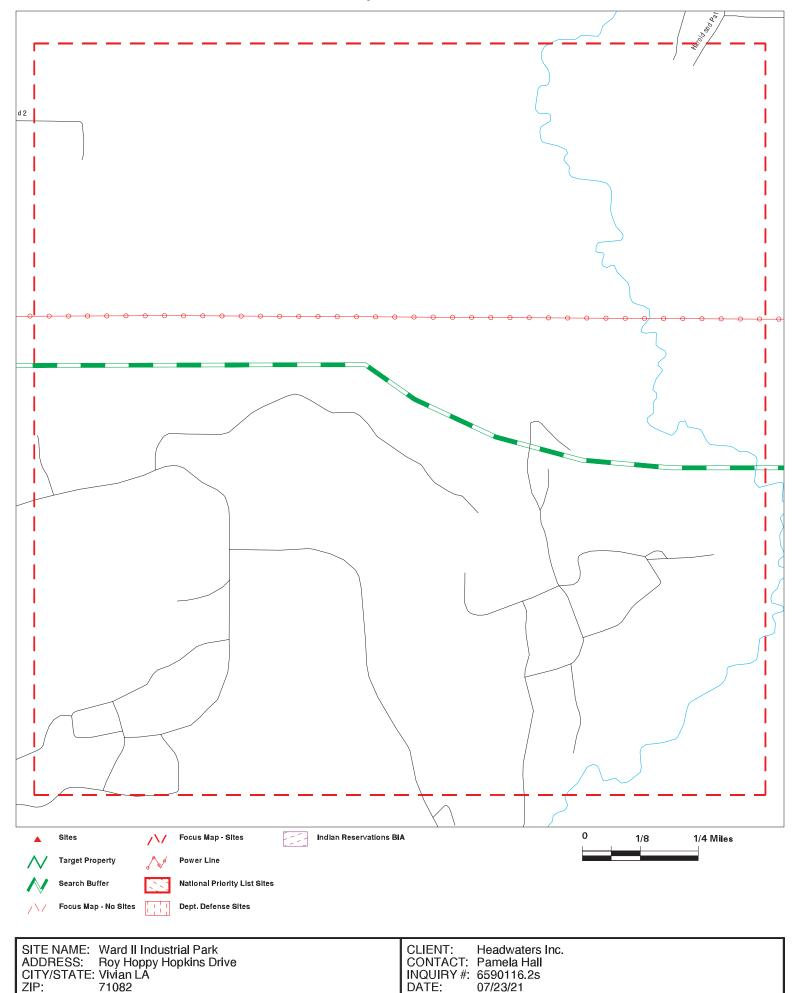
ZIP: 71082 CLIENT: Headwaters CONTACT: Pamela Hall Headwaters Inc. INQUIRY#: 6590116.2s DATE: 07/23/21

MAPPED SITES SUMMARY - FOCUS MAP 7

Target Property: ROY HOPPY HOPKINS DRIVE VIVIAN, LA 71082

MAP ID /				DIST (ft. & m	ni.)
FOCUS MAP	SITE NAME	ADDRESS	DATABASE ACRONYMS	DIRECTION	
A2 / 7	SUPERIOR TIE & TIMBE	14800 HWY 1	DEL SHWS, NPDES, REM	3018 0.572	South
A3 / 7	SUPERIOR TIE AND TIM	14800 HIGHWAY 1	SEMS-ARCHIVE, CORRACTS, RCRA-TSDF, RCF	RA-3018 0.572	South

Focus Map - 8 - 6590116.2s



Copyright © 2021 EDR, Inc. © 2015 TomTom Rel. 2015.

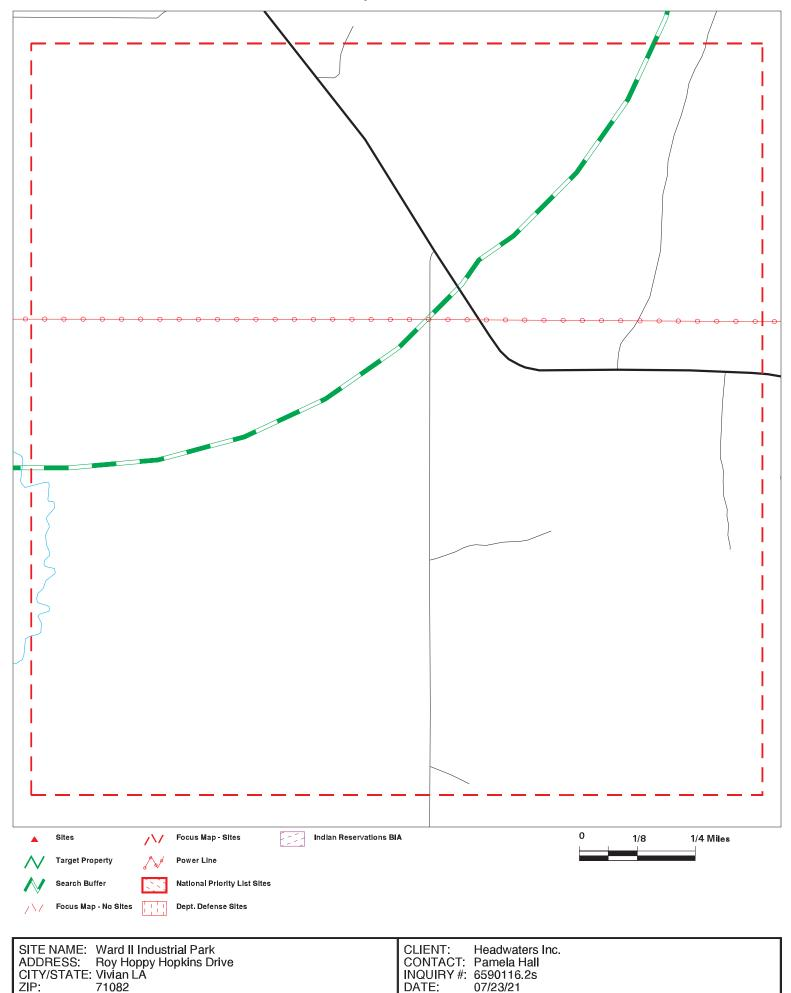
MAPPED SITES SUMMARY - FOCUS MAP 8

Target Property: ROY HOPPY HOPKINS DRIVE VIVIAN, LA 71082

MAP ID / DIST (ft. & mi.)
FOCUS MAP SITE NAME ADDRESS DATABASE ACRONYMS DIRECTION

NO MAPPED SITES FOUND

Focus Map - 9 - 6590116.2s



Copyright © 2021 EDR, Inc. © 2015 TomTom Rel. 2015.

MAPPED SITES SUMMARY - FOCUS MAP 9

Target Property: ROY HOPPY HOPKINS DRIVE VIVIAN, LA 71082

MAP ID / DIST (ft. & mi.) FOCUS MAP SITE NAME ADDRESS DATABASE ACRONYMS DIRECTION

NO MAPPED SITES FOUND

MAP FINDINGS Map ID

Direction Distance

Elevation Site Database(s) **EPA ID Number**

EXXON SWD UIC S116602359 N/A

Target

Actual:

Property , LA

UIC:

Name: **EXXON SWD** Address: Not reported

272 ft. City, State, Zip:

Location:

Focus Map:

104 FSL & 2423 FWL SECTION 5, TOWNSHIP 21 NORTH, RANGE 15 WEST, CADDO

PARISH, LOUISIANA

Org Id: 2417

Org Oper Name: NATHAN HALE OIL CO.

Field Id: 2152

Field Name: CADDO PINE ISLAND

Well Class:

Well Class Type Code Description: PRODUCED SALT WATER

17017885330000 API Num:

Wells Serial Num: 974422 Well Num: 001 Section: 05 Township: 21N Well Range: 15W Parish Code: 09 Well Status Code: 09

Well Status Code Description: **ACTIVE-INJECTION**

Well Status Date: 10/21/2013 Address1: Not reported Address2: Not reported Address2: Not reported Permit Date: 07/09/2013 10/21/2013 Effective Date:

Meridian: W Field District Name: Shreveport Field Area Code: Onshore Product Type Code:

NO PRODUCT SPECIFIED Product Type Code Description:

Measured Depth: 1320 Longitude Degrees: Not reported Longitude Minutes: Not reported Longitude Seconds: Not reported Latitude Degrees: Not reported Latitude Minutes: Not reported Not reported Latitude Seconds: G UTMX: Not reported G UTMY: Not reported -93.940549 G LATY: G LONGX: 32.8339399 Legend:

Hyperlink: http://sonlite.dnr.state.la.us/sundown/cart_prod/cart_con_wellinfo2?p_WSN=974422

Doc Access: http://ucmwww.dnr.state.la.us/ucmsearch/FindDocuments.aspx?idx=xwellse

rialnumber&val=974422

Upper Perf: 1200 Lower Perf: 1220 **EDR ID Number**

Direction Distance

Distance Elevation Site EDR ID Number

EDR ID Number

EPA ID Number

A2 SUPERIOR TIE & TIMBER CO DEL SHWS S108517778
South 14800 HWY 1 NPDES N/A

1/2-1 VIVIAN, LA 71082 REM

SUPERIOR TIE & TIMBER CO

0.572 mi.

3018 ft. Site 1 of 2 in cluster A

Actual: DEL SHWS: 214 ft. Name:

 Focus Map:
 Address:
 14800 HWY 1

 7
 City,State,Zip:
 VIVIAN, LA 71082

Program: Potential

EAC Type: Approve Triage NFA w/ BOD

AI #: 4379
Evaluated And Closed: 10/25/2001
Comments: EDMS ID 7552195.

NPDES:

Name: SUPERIOR TIE & TIMBER CO

Address: 14800 HWY 1 City,State,Zip: VIVIAN, LA 71082

Facility Id: 4379

Facility Phone: (318) 375-4956 Issued Date: 04/23/2007

Title Description: MSGP Permit-LAR05N828
Permit Type Description: Gen-LAR05-Multi-Sector

Program: Water
Activity Number: GEN20070001
Effective Date: 04/23/2007
Expiration Date: 05/29/2011
Permit Number: LAR05N828

Mailing Address: PO Box 847 Vivian, LA 71082-0847

Effective Flag: N

Name: SUPERIOR TIE & TIMBER CO

Address: 14800 HWY 1
City, State, Zip: VIVIAN, LA 71082
Facility Id: 4379
Facility Phone: (318) 375-4956
Issued Date: 05/27/2011

Title Description: Permit Reauthorization
Permit Type Description: Gen-LAR05-Multi-Sector

Program: Water

Activity Number: GEN20110001
Effective Date: 05/30/2011
Expiration Date: 09/05/2016
Permit Number: LAR05N828

Mailing Address: PO Box 847 Vivian, LA 71082-0847

Effective Flag:

Name: SUPERIOR TIE & TIMBER CO

Address: 14800 HWY 1 City,State,Zip: VIVIAN, LA 71082

Facility Id: 4379

Facility Phone: (318) 375-4956 Issued Date: 09/06/2016

Title Description: MSGP Renewed Coverage Permit Type Description: Gen-LAR05-Multi-Sector

Program: Water

Activity Number: GEN20160001

Direction Distance

Distance Elevation Site EDR ID Number

Database(s) EPA ID Number

SUPERIOR TIE & TIMBER CO (Continued)

S108517778

 Effective Date:
 09/06/2016

 Expiration Date:
 05/08/2021

 Permit Number:
 LAR05N828

Mailing Address: PO Box 847 Vivian, LA 71082-0847

4379

Effective Flag:

Name: SUPERIOR TIE & TIMBER CO

Address: 14800 HWY 1 City,State,Zip: VIVIAN, LA 71082

Facility Phone: 3183754956 Issued Date: 01/13/2017 Title Description: Control Mechanism Permit Type Description: Pretreatment Program: Water Activity Number: PER20160002 Effective Date: Not reported **Expiration Date:** Not reported Permit Number: Not reported Mailing Address: Not reported Effective Flag: Not reported

REM:

Facility Id:

Name: SUPERIOR TIE & TIMBER CO

Address: 14800 HWY 1
Address 2: Not reported
City, State, Zip: VIVIAN, LA 71082

Al Num: 4379
Evaluated And Closed: 10/25/2001
Program: Potential
Activity Description: REM20010001

Title Description: Remediation Oversight EAC Type: Approve Triage NFA w/ BOD

Comments: EDMS ID 7552195.

A3 SUPERIOR TIE AND TIMBER SEMS-ARCHIVE 1015734289
South 14800 HIGHWAY 1 CORRACTS LAD980622054

1/2-1 VIVIAN, LA 71082

0.572 mi.

3018 ft. Site 2 of 2 in cluster A

 Actual:
 SEMS Archive:

 214 ft.
 Site ID:
 0603801

 Focus Man:
 EPA ID:
 LAD9806

Focus Map: EPA ID: LAD980622054 7 Name: SUPERIOR TIE & TIMBER COMPANY

Address: LA HWY 1, 1 MI S OF VIVIAN

Address 2: Not reported
City, State, Zip: VIVIAN, LA 71082

 Cong District:
 04

 FIPS Code:
 22017

 FF:
 N

NPL: Not on the NPL

Non NPL Status: Deferred to RCRA (Subtitle C)

SEMS Archive Detail:

 Region:
 06

 Site ID:
 0603801

 EPA ID:
 LAD980622054

RCRA-TSDF

RCRA-LQG

MAP FINDINGS Map ID

Direction Distance

EDR ID Number Elevation Site Database(s) **EPA ID Number**

SUPERIOR TIE AND TIMBER (Continued)

1015734289

Site Name: SUPERIOR TIE & TIMBER COMPANY

NPL: Ν FF: Ν OU: 00 Action Code: ٧S

Action Name: ARCH SITE

SEQ:

Start Date: Not reported Finish Date: 1989-09-01 04:00:00 Qual: Not reported **Current Action Lead:** EPA Perf In-Hse

06 Region: 0603801 Site ID: EPA ID: LAD980622054

SUPERIOR TIE & TIMBER COMPANY Site Name:

NPL: Ν FF: Ν OU: 00 Action Code: DS **DISCVRY** Action Name:

SEQ:

Start Date: 1988-08-01 04:00:00 Finish Date: 1988-08-01 04:00:00 Qual: Not reported EPA Perf **Current Action Lead:**

Region: 06 Site ID: 0603801 EPA ID: LAD980622054

SUPERIOR TIE & TIMBER COMPANY Site Name:

NPL: Ν FF: Ν OU: 00 Action Code: PΑ Action Name: PΑ SEQ:

1989-09-01 04:00:00 Start Date: Finish Date: 1989-09-01 04:00:00

Qual: D Current Action Lead: **EPA Perf**

CORRACTS:

SUPERIOR TIE AND TIMBER Name:

Address: 14800 HIGHWAY 1 Address 2: Not reported EPA ID: LAD980622054 Area Name: **ENTIRE FACILITY**

Corrective Action: **RFA COMPLETED** Actual Date: 0.00:00 Air Release Indicator: Υ Groundwater Release Indicator: Υ Soil Release Indicator: Υ Surface Water Release Indicator: Υ

SUPERIOR TIE AND TIMBER Name:

Direction Distance

Elevation Site Database(s) EPA ID Number

SUPERIOR TIE AND TIMBER (Continued)

1015734289

EDR ID Number

Address: 14800 HIGHWAY 1
Address 2: Not reported
EPA ID: LAD980622054
Area Name: ENTIRE FACILITY

Corrective Action: CA PRIORITIZATION-MEDIUM CA PRIORITY

Actual Date: 00:00.0
Air Release Indicator: Y
Groundwater Release Indicator: Y
Soil Release Indicator: Y
Surface Water Release Indicator: Y

RCRA-LQG:

Date Form Received by Agency: 2020-02-11 00:00:00.0

Handler Name: SUPERIOR TIE AND TIMBER

Handler Address: 14800 HIGHWAY 1
Handler City, State, Zip: VIVIAN, LA 71082
EPA ID: LAD980622054

Contact Name: MICHAEL J KONNOVITCH

Contact Address: HIGHWAY 1
Contact City,State,Zip: VIVIAN, LA 71082
Contact Telephone: 318-572-3060
Contact Fax: Not reported

Contact Email: MKONNOVITCH@TISHAZMAT.COM

Contact Title: VICE PRESIDENT

EPA Region: 06
Land Type: Private

Federal Waste Generator Description: Large Quantity Generator

Non-Notifier: Not reported Biennial Report Cycle: 2019 Accessibility: Not reported Active Site Indicator: Handler Activities State District Owner: Not reported State District: Not reported HIGHWAY 1 Mailing Address: Mailing City, State, Zip: **VIVIAN, LA 71082**

Owner Name: KANSAS CITY SOUTHERN RAILWAY

Owner Type: Privat

Operator Name: SUPERIOR TIE AND TIMBER

Operator Type: Private Short-Term Generator Activity: No Importer Activity: No Mixed Waste Generator: No Transporter Activity: No Transfer Facility Activity: No Recycler Activity with Storage: Nο Small Quantity On-Site Burner Exemption: No Smelting Melting and Refining Furnace Exemption: No **Underground Injection Control:** No Off-Site Waste Receipt: No Universal Waste Indicator: No Universal Waste Destination Facility: No Federal Universal Waste: No

Active Site Fed-Reg Treatment Storage and Disposal Facility:
Active Site Converter Treatment storage and Disposal Facility:
Active Site State-Reg Treatment Storage and Disposal Facility:
Not reported
Not reported

Active Site State-Reg Handler: --

Federal Facility Indicator: Not reported

Map ID MAP FINDINGS
Direction

Distance Elevation Site EDR ID Number

Database(s) EPA ID Number

Ν

SUPERIOR TIE AND TIMBER (Continued)

1015734289

Hazardous Secondary Material Indicator:

Sub-Part K Indicator: Not reported

Commercial TSD Indicator: No

Treatment Storage and Disposal Type: Land Disposal 2018 GPRA Permit Baseline: Not on the Baseline 2018 GPRA Renewals Baseline: Not on the Baseline Permit Renewals Workload Universe: Not reported Permit Workload Universe: Not reported Permit Progress Universe: Land Disposal Post-Closure Workload Universe: Not reported Closure Workload Universe: Not reported

202 GPRA Corrective Action Baseline: No Corrective Action Workload Universe: No Subject to Corrective Action Universe: Yes Non-TSDFs Where RCRA CA has Been Imposed Universe: No TSDFs Potentially Subject to CA Under 3004 (u)/(v) Universe: No TSDFs Only Subject to CA under Discretionary Auth Universe: Yes Corrective Action Priority Ranking: Medium **Environmental Control Indicator:** No Institutional Control Indicator: No Human Exposure Controls Indicator: N/A Groundwater Controls Indicator: N/A

Operating TSDF Universe:

Full Enforcement Universe:

Not reported

Not reported

Significant Non-Complier Universe: No
Unaddressed Significant Non-Complier Universe: No
Addressed Significant Non-Complier Universe: No
Significant Non-Complier With a Compliance Schedule Universe: No

Financial Assurance Required: Not reported

Handler Date of Last Change: 2020-11-30 09:30:54.0

Recognized Trader-Importer:

Recognized Trader-Exporter:

No
Importer of Spent Lead Acid Batteries:

No
Exporter of Spent Lead Acid Batteries:

No
Recycler Activity Without Storage:

No
Manifest Broker:

No
Sub-Part P Indicator:

No

Biennial: List of Years

Year: 2019

Click Here for Biennial Reporting System Data: Year: 2017

Click Here for Biennial Reporting System Data: Year: 2015

Click Here for Biennial Reporting System Data: Year: 2013

Click Here for Biennial Reporting System Data: Year: 2011

Click Here for Biennial Reporting System Data: Year: 2009

Direction Distance

EDR ID Number Elevation Site Database(s) **EPA ID Number**

SUPERIOR TIE AND TIMBER (Continued)

1015734289

Click Here for Biennial Reporting System Data:

Click Here for Biennial Reporting System Data:

Click Here for Biennial Reporting System Data:

Click Here for Biennial Reporting System Data: Year:

Click Here for Biennial Reporting System Data:

Hazardous Waste Summary:

Waste Code: D001

Waste Description: **IGNITABLE WASTE**

Waste Code: F034

WASTEWATERS, PROCESS RESIDUALS, PRESERVATIVE DRIPPAGE, AND SPENT Waste Description:

> FORMULATIONS FROM WOOD PRESERVING PROCESSES GENERATED AT PLANTS THAT USE CREOSOTE FORMULATIONS. THIS LISTING DOES NOT INCLUDE K001 BOTTOM SEDIMENT SLUDGE FROM THE TREATMENT OF WASTEWATER FROM WOOD PRESERVING

PROCESSES THAT USE CREOSOTE AND/OR PENTACHLOROPHENOL.

Waste Code:

Waste Description: BOTTOM SEDIMENT SLUDGE FROM THE TREATMENT OF WASTEWATERS FROM WOOD

PRESERVING PROCESSES THAT USE CREOSOTE AND/OR PENTACHLOROPHENOL.

Waste Code: U051

Waste Description: **CREOSOTE**

Handler - Owner Operator:

Owner/Operator Indicator: Operator

Owner/Operator Name: TRANS-SERVE SUP. TIE & TIMBER

Legal Status: Private Date Became Current: Not reported Date Ended Current: Not reported Owner/Operator Address: P O BOX 847

Owner/Operator City, State, Zip: UNKNOWN, LA 00000-0000

Owner/Operator Telephone: 318-375-4956 Owner/Operator Telephone Ext: Not reported Owner/Operator Fax: Not reported Owner/Operator Email: Not reported

Owner/Operator Indicator: Operator Owner/Operator Name: TRANS-SERVE

Legal Status: Private

Date Became Current: 1979-01-01 00:00:00. Date Ended Current: Not reported 14800 HIGHWAY 1

Owner/Operator Address: Owner/Operator City, State, Zip: **VIVIAN, LA 71082** Owner/Operator Telephone: 318-572-3060 Owner/Operator Telephone Ext: Not reported Owner/Operator Fax: Not reported

Direction Distance Elevation

tance EDR ID Number vation Site Database(s) EPA ID Number

SUPERIOR TIE AND TIMBER (Continued)

1015734289

Owner/Operator Email: Not reported

Owner/Operator Indicator: Owner

Owner/Operator Name: KANSAS CITY SOUTHERN RAILWAY

Legal Status: Private

Date Became Current: 1979-01-01 00:00:00.

Date Ended Current: Not reported

Owner/Operator Address: 427 WEST 12TH STREET
Owner/Operator City, State, Zip: KANSAS CITY, MO 64105

Owner/Operator Telephone: 816-983-1343
Owner/Operator Telephone Ext: Not reported
Owner/Operator Fax: Not reported
Owner/Operator Email: Not reported

Owner/Operator Indicator: Operator

Owner/Operator Name: KANSAS CITY SOUTHERN INDUSTRIES

Legal Status: Private

Date Became Current: 1979-01-01 00:00:00.

Date Ended Current:

Owner/Operator Address:

Owner/Operator City, State, Zip:

Owner/Operator Telephone:

Owner/Operator Telephone Ext:

Owner/Operator Telephone Ext:

Owner/Operator Fax:

Owner/Operator Fax:

Owner/Operator Email:

Not reported

Not reported

Owner/Operator Indicator: Owner

Owner/Operator Name: TRANS-SERVE INC

Legal Status: Private

Date Became Current: 1979-01-01 00:00:00.

Date Ended Current: Not reported

Owner/Operator Address: P.O. BOX 219335

Owner/Operator City, State, Zip: KANSAS CITY, MO 64121-9335

Owner/Operator Telephone:

Owner/Operator Telephone Ext:

Owner/Operator Fax:

Owner/Operator Email:

Not reported

Not reported

Not reported

Owner/Operator Indicator: Operator

Owner/Operator Name: KANSAS CITY SOUTHERN

Legal Status: Private

Date Became Current: 1979-01-01 00:00:00.

Date Ended Current: Not reported

Owner/Operator Address: P.O. BOX 219335

Owner/Operator City,State,Zip: KANSAS CITY, MO 64121

Owner/Operator Telephone:

Owner/Operator Telephone Ext:

Owner/Operator Fax:

Owner/Operator Email:

Not reported

Not reported

Not reported

Owner/Operator Indicator: Operator

Owner/Operator Name: SUPERIOR TIE AND TIMBER

Legal Status: Private

Date Became Current: 1979-01-01 00:00:00.

Date Ended Current:

Owner/Operator Address:

Owner/Operator City, State, Zip:

Not reported

Not reported

Direction Distance Elevation

ation Site Database(s) EPA ID Number

SUPERIOR TIE AND TIMBER (Continued)

1015734289

EDR ID Number

Owner/Operator Telephone:

Owner/Operator Telephone Ext:

Owner/Operator Fax:

Owner/Operator Email:

Not reported

Not reported

Not reported

Owner/Operator Indicator: Owner

Owner/Operator Name: TRANS-SERVE

Legal Status: Private

Date Became Current: 1979-01-01 00:00:00.

Date Ended Current: Not reported
Owner/Operator Address: P.O. BOX 219335
Owner/Operator City, State, Zip: KANSAS CITY, MO 64121

Owner/Operator Telephone:

Owner/Operator Telephone Ext:

Owner/Operator Fax:

Owner/Operator Email:

Not reported

Not reported

Not reported

Owner/Operator Indicator: Operator

Owner/Operator Name: SUPERIOR TIE AND TIMBER

Legal Status: Private

Date Became Current: 1979-01-01 00:00:00.

Date Ended Current: Not reported
Owner/Operator Address: HIGHWAY 1
Owner/Operator City, State, Zip: VIVIAN, LA 71082
Owner/Operator Telephone: 318-375-4956
Owner/Operator Telephone Ext: Not reported
Owner/Operator Fax: Not reported

Owner/Operator Email: MJKONNOVITCH@TISHAZMAT.COM

Owner/Operator Indicator: Operator

Owner/Operator Name: SUPERIOR TIE AND TIMBER

Legal Status: Private

Date Became Current: 1979-01-01 00:00:00. **Date Ended Current:** Not reported 14800 HIGHWAY 1 Owner/Operator Address: Owner/Operator City, State, Zip: VIVIAN, LA 71082 Owner/Operator Telephone: 318-375-4956 Owner/Operator Telephone Ext: Not reported Owner/Operator Fax: Not reported Owner/Operator Email: Not reported

Owner/Operator Indicator: Owner

Owner/Operator Name: KANSAS CITY SOUTHERN INDUSTRIES

Legal Status: Private

Date Became Current: 1979-01-01 00:00:00.

Date Ended Current:

Owner/Operator Address:

Not reported
Owner/Operator City, State, Zip:

Owner/Operator Telephone:

Owner/Operator Telephone Ext:

Owner/Operator Telephone Ext:

Owner/Operator Fax:

Owner/Operator Fax:

Not reported
Owner/Operator Email:

Not reported

Owner/Operator Indicator: Operator

Owner/Operator Name: KANSAS CITY SOUTHERN INDUSTRIES

Legal Status: Private

Date Became Current: 1979-01-01 00:00:00.

Direction Distance Elevation

tion Site Database(s) EPA ID Number

SUPERIOR TIE AND TIMBER (Continued)

1015734289

EDR ID Number

Date Ended Current:

Owner/Operator Address:

Not reported
Owner/Operator City, State, Zip:

Owner/Operator Telephone:

Owner/Operator Telephone Ext:

Owner/Operator Fax:

Owner/Operator Fax:

Not reported
Owner/Operator Email:

Not reported
Not reported

Owner/Operator Indicator:
Owner/Operator Name:

Legal Status:
Owner
TRANS-SERVE
Private

Date Became Current: 1979-01-01 00:00:00.

Date Ended Current: Not reported
Owner/Operator Address: P.O. BOX 219335
Owner/Operator City, State, Zip: KANSAS CITY, MO 64121

Owner/Operator Telephone:

Owner/Operator Telephone Ext:

Owner/Operator Fax:

Owner/Operator Email:

Not reported

Not reported

Not reported

Owner/Operator Indicator: Owner

Owner/Operator Name: TRANS-SERVE INC.

Legal Status: Private

Date Became Current: 1979-01-01 00:00:00.

Date Ended Current: Not reported Owner/Operator Address: PO BOX219335

Owner/Operator City, State, Zip: KANSAS CITY, MO 64121-9335

Owner/Operator Telephone: Not reported Owner/Operator Telephone Ext: Not reported Owner/Operator Fax: Not reported Owner/Operator Email: Not reported

Owner/Operator Indicator: Owner

Owner/Operator Name: MICHAEL J KONNOVITCH

Legal Status: Private

Date Became Current: 1979-01-01 00:00:00.

Date Ended Current: Not reported
Owner/Operator Address: 14800 HIGHWAY 1
Owner/Operator City, State, Zip: VIVIAN, LA 71082
Owner/Operator Telephone: 318-572-3060
Owner/Operator Telephone Ext: Not reported
Owner/Operator Fax: Not reported

Owner/Operator Email: MKONNOVITCH@TISHAZMAT.COM

Owner/Operator Indicator: Owner

Owner/Operator Name: TRANS-SERVE INC

Legal Status: Private

Date Became Current: 1979-01-01 00:00:00.

Date Ended Current: Not reported

Owner/Operator Address: P.O. BOX 219335

Owner/Operator City, State, Zip: KANSAS CITY, MO 64121-9335

Owner/Operator Telephone:

Owner/Operator Telephone Ext:

Owner/Operator Fax:

Owner/Operator Email:

Not reported

Not reported

Not reported

Owner/Operator Indicator: Operator

Distance Elevation

on Site Database(s) EPA ID Number

SUPERIOR TIE AND TIMBER (Continued)

1015734289

EDR ID Number

Owner/Operator Name: TRANS-SERVE INC.

Legal Status: Private

Date Became Current: 1979-01-01 00:00:00.

Date Ended Current:

Owner/Operator Address:

Owner/Operator City, State, Zip:

Owner/Operator Telephone:

Owner/Operator Telephone Ext:

Owner/Operator Fax:

Owner/Operator Fax:

Owner/Operator Email:

Not reported

Not reported

Not reported

Owner/Operator Indicator: Operator
Owner/Operator Name: TRANS-SERVE

Legal Status: Private

Date Became Current: 1979-01-01 00:00:00.

Date Ended Current:

Owner/Operator Address:

Not reported
Owner/Operator City, State, Zip:

Owner/Operator Telephone:

Owner/Operator Telephone Ext:

Owner/Operator Telephone Ext:

Owner/Operator Fax:

Owner/Operator Fax:

Not reported
Owner/Operator Email:

Not reported

Owner/Operator Indicator: Owner

Owner/Operator Name: KANSAS CITY SOUTHERN RAILWAY

Legal Status: Private

Date Became Current: 1979-01-01 00:00:00.

Date Ended Current: Not reported

Owner/Operator Address: 427 WEST 12TH STREET Owner/Operator City, State, Zip: KANSAS CITY, MO 64105

Owner/Operator Telephone: 816-983-1343
Owner/Operator Telephone Ext: Not reported
Owner/Operator Fax: Not reported
Owner/Operator Email: Not reported

Owner/Operator Indicator: Owner

Owner/Operator Name: KANSAS CITY SOUTHERN RAILWAY

Legal Status: Private

Date Became Current: 1979-01-01 00:00:00. Date Ended Current: Not reported Owner/Operator Address: 14800 HIGHWAY 1 Owner/Operator City, State, Zip: **VIVIAN, LA 71082** Owner/Operator Telephone: 816-983-1343 Owner/Operator Telephone Ext: Not reported Owner/Operator Fax: Not reported Owner/Operator Email: Not reported

Owner/Operator Indicator: Owner

Owner/Operator Name: KANSAS CITY SOUTHERN RAILWAY

Legal Status: Private

Date Became Current: 1979-01-01 00:00:00.

Date Ended Current: Not reported
Owner/Operator Address: 14800 HIGHWAY 1
Owner/Operator City, State, Zip: VIVIAN, LA 71082
Owner/Operator Telephone: 816-983-1343
Owner/Operator Telephone Ext: Not reported
Owner/Operator Fax: Not reported

Distance Elevation

Site Database(s) EPA ID Number

SUPERIOR TIE AND TIMBER (Continued)

1015734289

EDR ID Number

Owner/Operator Email: Not reported

Owner/Operator Indicator: Operator

Owner/Operator Name: KANSAS CITY SOUTHERN

Legal Status: Private

Date Became Current: 1979-01-01 00:00:00.

Date Ended Current: Not reported
Owner/Operator Address: P.O. BOX 219335
Owner/Operator City, State, Zip: KANSAS CITY, MO 64121

Owner/Operator Telephone:

Owner/Operator Telephone Ext:

Owner/Operator Fax:

Owner/Operator Email:

Not reported

Not reported

Not reported

Owner/Operator Indicator: Operator

Owner/Operator Name: KANSAS CITY SOUTHERN INDUSTRIES

Legal Status: Private

Date Became Current: 1979-01-01 00:00:00.

Date Ended Current:

Owner/Operator Address:

Owner/Operator City, State, Zip:

Owner/Operator Telephone:

Owner/Operator Telephone Ext:

Owner/Operator Fax:

Owner/Operator Fax:

Owner/Operator Email:

Not reported

Not reported

Owner/Operator Indicator: Owner

Owner/Operator Name: TRANS SERVE INC

Legal Status: Private

Date Became Current: Not reported

Date Ended Current: Not reported

Owner/Operator Address: 114 W 11TH ST

Owner/Operator City, State, Zip: KANSAS CITY, MO 64105-1804

Owner/Operator Telephone: 816-983-1303
Owner/Operator Telephone Ext: Not reported
Owner/Operator Fax: Not reported
Owner/Operator Email: Not reported

Owner/Operator Indicator: Owner

Owner/Operator Name: KANSAS CITY SOUTHERN RAILWAY

Legal Status: Private

Date Became Current: 1979-01-01 00:00:00.

Date Ended Current: Not reported
Owner/Operator Address: P.O. BOX 219335
Owner/Operator City, State, Zip: KANSAS CITY, LA 64121

Owner/Operator Telephone: 816-983-1343
Owner/Operator Telephone Ext: Not reported
Owner/Operator Fax: Not reported
Owner/Operator Email: Not reported

Owner/Operator Indicator: Operator

Owner/Operator Name: SUPERIOR TIE AND TIMBER

Legal Status: Private

Date Became Current: 1979-01-01 00:00:00.

Date Ended Current:

Owner/Operator Address:

Owner/Operator City, State, Zip:

Not reported

Not reported

MAP FINDINGS Map ID Direction

Distance

EDR ID Number Elevation Site Database(s) **EPA ID Number**

SUPERIOR TIE AND TIMBER (Continued)

1015734289

Owner/Operator Telephone: Not reported Owner/Operator Telephone Ext: Not reported Owner/Operator Fax: Not reported Owner/Operator Email: Not reported

Historic Generators:

Receive Date: 1980-11-19 00:00:00.0

SUPERIOR TIE & TIMBER CO Handler Name:

Federal Waste Generator Description: Not a generator, verified

State District Owner: Large Quantity Handler of Universal Waste: No Recognized Trader Importer: No Recognized Trader Exporter: No Spent Lead Acid Battery Importer: No Spent Lead Acid Battery Exporter: No Current Record: No

Non Storage Recycler Activity: Not reported Electronic Manifest Broker: Not reported

Receive Date: 2010-01-27 00:00:00.0

Handler Name: SUPERIOR TIE AND TIMBER

Federal Waste Generator Description: Large Quantity Generator

State District Owner: Not reported

Large Quantity Handler of Universal Waste: No Recognized Trader Importer: No Recognized Trader Exporter: No Spent Lead Acid Battery Importer: No Spent Lead Acid Battery Exporter: No Current Record: No

Non Storage Recycler Activity: Not reported Electronic Manifest Broker: Not reported

2012-04-17 00:00:00.0 Receive Date:

SUPERIOR TIE AND TIMBER Handler Name:

Federal Waste Generator Description: Large Quantity Generator

State District Owner: Not reported

Large Quantity Handler of Universal Waste: No Recognized Trader Importer: No Recognized Trader Exporter: No Spent Lead Acid Battery Importer: No Spent Lead Acid Battery Exporter: No Current Record: No

Non Storage Recycler Activity: Not reported Electronic Manifest Broker: Not reported

2014-02-10 00:00:00.0 Receive Date:

SUPERIOR TIE AND TIMBER Handler Name:

Federal Waste Generator Description: Large Quantity Generator

Not reported State District Owner:

Large Quantity Handler of Universal Waste: No Recognized Trader Importer: No Recognized Trader Exporter: No Spent Lead Acid Battery Importer: No Spent Lead Acid Battery Exporter: Nο Current Record: No

Non Storage Recycler Activity: Not reported Electronic Manifest Broker: Not reported

MAP FINDINGS Map ID

Direction Distance

EDR ID Number Elevation Site Database(s) **EPA ID Number**

SUPERIOR TIE AND TIMBER (Continued)

1015734289

Receive Date: 2016-02-03 00:00:00.0

SUPERIOR TIE AND TIMBER Handler Name:

Federal Waste Generator Description: Large Quantity Generator

Not reported State District Owner:

Large Quantity Handler of Universal Waste: No Recognized Trader Importer: No Recognized Trader Exporter: No Spent Lead Acid Battery Importer: No Spent Lead Acid Battery Exporter: No Current Record: No

Non Storage Recycler Activity: Not reported Electronic Manifest Broker: Not reported

Receive Date: 2018-01-10 00:00:00.0

SUPERIOR TIE AND TIMBER Handler Name:

Federal Waste Generator Description: Large Quantity Generator

State District Owner: Not reported

Large Quantity Handler of Universal Waste: No Recognized Trader Importer: No Recognized Trader Exporter: No Spent Lead Acid Battery Importer: No Spent Lead Acid Battery Exporter: No Current Record: No Non Storage Recycler Activity: No Electronic Manifest Broker: No

Receive Date: 2020-02-11 00:00:00.0

Handler Name: SUPERIOR TIE AND TIMBER

Federal Waste Generator Description: Large Quantity Generator

State District Owner: Not reported

Large Quantity Handler of Universal Waste: No Recognized Trader Importer: No Recognized Trader Exporter: No Spent Lead Acid Battery Importer: No Spent Lead Acid Battery Exporter: No Current Record: Yes Non Storage Recycler Activity: No Electronic Manifest Broker: No

Receive Date: 2000-06-06 00:00:00.0

SUPERIOR TIE & TIMBER CO Handler Name:

Federal Waste Generator Description: Large Quantity Generator

State District Owner: Large Quantity Handler of Universal Waste: No Recognized Trader Importer: No Recognized Trader Exporter: No Spent Lead Acid Battery Importer: No Spent Lead Acid Battery Exporter: No Current Record: No Non Storage Recycler Activity:

Not reported Electronic Manifest Broker: Not reported

2002-03-05 00:00:00.0 Receive Date:

Handler Name: SUPERIOR TIE & TIMBER CO

Federal Waste Generator Description: Large Quantity Generator

State District Owner: Large Quantity Handler of Universal Waste: No

Direction Distance

Elevation Site Database(s) EPA ID Number

SUPERIOR TIE AND TIMBER (Continued)

1015734289

EDR ID Number

Recognized Trader Importer:

Recognized Trader Exporter:

No
Spent Lead Acid Battery Importer:

No
Spent Lead Acid Battery Exporter:

No
Current Record:

No

Non Storage Recycler Activity: Not reported Electronic Manifest Broker: Not reported

Receive Date: 2008-02-22 00:00:00.0

Handler Name: SUPERIOR TIE & TIMBER

Federal Waste Generator Description: Large Quantity Generator

State District Owner:

LA
Large Quantity Handler of Universal Waste:

No
Recognized Trader Importer:

No
Recognized Trader Exporter:

No
Spent Lead Acid Battery Importer:

No
Spent Lead Acid Battery Exporter:

No
Current Record:

No

Non Storage Recycler Activity: Not reported Electronic Manifest Broker: Not reported

Receive Date: 2010-01-25 00:00:00.0

Handler Name: SUPERIOR TIE AND TIMBER

Federal Waste Generator Description: Large Quantity Generator

State District Owner:

Large Quantity Handler of Universal Waste:

Recognized Trader Importer:

No
Recognized Trader Exporter:

No
Spent Lead Acid Battery Importer:

No
Spent Lead Acid Battery Exporter:

No

Receive Date: 1990-03-01 00:00:00.0

Handler Name: SUPERIOR TIE & TIMBER COMPANY

Federal Waste Generator Description: Large Quantity Generator

State District Owner: Not reported

Large Quantity Handler of Universal Waste: No Recognized Trader Importer: No Recognized Trader Exporter: No Spent Lead Acid Battery Importer: No Spent Lead Acid Battery Exporter: No Current Record: No

Non Storage Recycler Activity: Not reported Electronic Manifest Broker: Not reported

Receive Date: 1992-02-24 00:00:00.0

Handler Name: SUPERIOR TIE AND TIMBER COMPANY

Federal Waste Generator Description: Large Quantity Generator

State District Owner: Not reported

Large Quantity Handler of Universal Waste: No Recognized Trader Importer: No Recognized Trader Exporter: No Spent Lead Acid Battery Importer: No Spent Lead Acid Battery Exporter: No Current Record: No

MAP FINDINGS Map ID

Direction Distance

EDR ID Number Elevation Site Database(s) **EPA ID Number**

SUPERIOR TIE AND TIMBER (Continued)

1015734289

Non Storage Recycler Activity: Not reported Electronic Manifest Broker: Not reported

Receive Date: 1994-02-17 00:00:00.0

Handler Name: SUPERIOR TIE & TIMBER CO

Federal Waste Generator Description: Large Quantity Generator

State District Owner: Not reported

Large Quantity Handler of Universal Waste: No Recognized Trader Importer: No Recognized Trader Exporter: No Spent Lead Acid Battery Importer: No Spent Lead Acid Battery Exporter: No Current Record: No

Non Storage Recycler Activity: Not reported Electronic Manifest Broker: Not reported

Receive Date: 1996-02-16 00:00:00.0

SUPERIOR TIE AND TIMBER COMPANY Handler Name:

Federal Waste Generator Description: Large Quantity Generator

State District Owner: Not reported

Large Quantity Handler of Universal Waste: No Recognized Trader Importer: No Recognized Trader Exporter: No Spent Lead Acid Battery Importer: No Spent Lead Acid Battery Exporter: No Current Record: No

Non Storage Recycler Activity: Not reported Electronic Manifest Broker: Not reported

1998-01-28 00:00:00.0 Receive Date:

Handler Name: SUPERIOR TIE &TIMBER COMPANY

Federal Waste Generator Description: Large Quantity Generator

State District Owner: Not reported

Large Quantity Handler of Universal Waste: No Recognized Trader Importer: No Recognized Trader Exporter: No Spent Lead Acid Battery Importer: No Spent Lead Acid Battery Exporter: No Current Record: No Non Storage Recycler Activity: Not reported Electronic Manifest Broker: Not reported

Receive Date: 2000-02-29 00:00:00.0

Handler Name: SUPERIOR TIE AND TIMBER

Federal Waste Generator Description: Large Quantity Generator

State District Owner: Not reported

Large Quantity Handler of Universal Waste: No Recognized Trader Importer: No Recognized Trader Exporter: No Spent Lead Acid Battery Importer: Nο Spent Lead Acid Battery Exporter: No Current Record: No

Non Storage Recycler Activity: Not reported Electronic Manifest Broker: Not reported

Receive Date: 2002-02-27 00:00:00.0

Handler Name: SUPERIOR TIE & TIMBER

MAP FINDINGS Map ID

Direction Distance

EDR ID Number Elevation Site Database(s) **EPA ID Number**

SUPERIOR TIE AND TIMBER (Continued)

1015734289

Federal Waste Generator Description: Large Quantity Generator

Not reported State District Owner:

Large Quantity Handler of Universal Waste: No Recognized Trader Importer: No Recognized Trader Exporter: No Spent Lead Acid Battery Importer: No Spent Lead Acid Battery Exporter: No Current Record: No

Non Storage Recycler Activity: Not reported Electronic Manifest Broker: Not reported

Receive Date: 2004-02-27 00:00:00.0

SUPERIOR TIE & TIMBER Handler Name:

Federal Waste Generator Description: Large Quantity Generator

State District Owner: Not reported

Large Quantity Handler of Universal Waste: No Recognized Trader Importer: Nο Recognized Trader Exporter: No Spent Lead Acid Battery Importer: No Spent Lead Acid Battery Exporter: No Current Record: No

Non Storage Recycler Activity: Not reported Electronic Manifest Broker: Not reported

2006-03-03 00:00:00.0 Receive Date:

SUPERIOR TIE & TIMBER Handler Name:

Federal Waste Generator Description: Large Quantity Generator

State District Owner: Not reported

Large Quantity Handler of Universal Waste: No Recognized Trader Importer: No Recognized Trader Exporter: No Spent Lead Acid Battery Importer: No Spent Lead Acid Battery Exporter: No Current Record: No

Non Storage Recycler Activity: Not reported Electronic Manifest Broker: Not reported

Receive Date: 2008-02-22 00:00:00.0

SUPERIOR TIE AND TIMBER Handler Name:

Federal Waste Generator Description: Large Quantity Generator

State District Owner: Not reported

Large Quantity Handler of Universal Waste: No Recognized Trader Importer: No Recognized Trader Exporter: No Spent Lead Acid Battery Importer: No Spent Lead Acid Battery Exporter: No Current Record: No

Non Storage Recycler Activity: Not reported Electronic Manifest Broker: Not reported

List of NAICS Codes and Descriptions:

NAICS Code:

NAICS Description: WOOD PRESERVATION

Facility Has Received Notices of Violation:

Found Violation: Yes

Distance Elevation

Site Database(s) EPA ID Number

SUPERIOR TIE AND TIMBER (Continued)

1015734289

EDR ID Number

Agency Which Determined Violation: State

Violation Short Description: Generators - Records/Reporting

Date Violation was Determined: 1992-07-16 00:00:00.0 Actual Return to Compliance Date: 1992-09-15 00:00:00.0

Return to Compliance Qualifier: Observed

Violation Responsible Agency: State
Scheduled Compliance Date: 1992-09-16 00:00:00.0

Enforcement Identifier: 389

Date of Enforcement Action: 1992-08-12 00:00:00.0

Enforcement Responsible Agency: State
Enforcement Docket Number: Not reported
Enforcement Attorney: Not reported

Corrective Action Component: No

Appeal Initiated Date:

Appeal Resolution Date:

Disposition Status Date:

Disposition Status:

Not reported

Consent/Final Order Sequence Number:Not reported

Consent/Final Order Respondent Name: Not reported Consent/Final Order Lead Agency: Not reported

Enforcement Type: WRITTEN INFORMAL
Enforcement Responsible Person: LAMGB
Enforcement Responsible Sub-Organization: NW

SEP Sequence Number: Not reported

SEP Expenditure Amount: Not reported SEP Scheduled Completion Date: Not reported SEP Actual Date: Not reported SEP Defaulted Date: Not reported Not reported SEP Type: SEP Type Description: Not reported Proposed Amount: Not reported Final Monetary Amount: Not reported Paid Amount: Not reported Final Count: Not reported Not reported Final Amount:

Found Violation: No

Agency Which Determined Violation: Not reported Violation Short Description: Not reported Date Violation was Determined: Not reported Actual Return to Compliance Date: Not reported Return to Compliance Qualifier: Not reported Violation Responsible Agency: Not reported Scheduled Compliance Date: Not reported Enforcement Identifier: Not reported Date of Enforcement Action: Not reported Enforcement Responsible Agency: Not reported **Enforcement Docket Number:** Not reported Not reported **Enforcement Attorney:** Corrective Action Component: Not reported Appeal Initiated Date: Not reported Appeal Resolution Date: Not reported Disposition Status Date: Not reported Disposition Status: Not reported Disposition Status Description: Not reported

Consent/Final Order Sequence Number:Not reported

Direction Distance Elevation

Site Database(s) **EPA ID Number**

Not reported

Not reported

Not reported

SUPERIOR TIE AND TIMBER (Continued)

Consent/Final Order Respondent Name:

1015734289

EDR ID Number

Consent/Final Order Respondent Nat	ne.	Not reported
Consent/Final Order Lead Agency:		Not reported
Enforcement Type:	Not reported	
Enforcement Responsible Person:		Not reported
Enforcement Responsible Sub-Organ	iization:	Not reported
SEP Sequence Number:	Not reported	
SEP Expenditure Amount:		Not reported
SEP Scheduled Completion Date:		Not reported
SEP Actual Date:		Not reported
SEP Defaulted Date:		Not reported
SEP Type:		Not reported
SEP Type Description:		Not reported
Proposed Amount:		Not reported
Final Monetary Amount:		Not reported
Paid Amount:		Not reported
Final Count:		Not reported
Final Amount:		Not reported
Found Violation:		No
Agency Which Determined Violation:		Not reported
Violation Short Description:		Not reported
Date Violation was Determined:		Not reported
Actual Return to Compliance Date:		Not reported
Return to Compliance Qualifier:		Not reported
Violation Responsible Agency:		Not reported
Scheduled Compliance Date:		Not reported
Enforcement Identifier:		Not reported
Date of Enforcement Action:		Not reported
Enforcement Responsible Agency:		Not reported
Enforcement Docket Number:		Not reported
Enforcement Attorney:		Not reported
Corrective Action Component:		Not reported
Appeal Initiated Date:		Not reported
Appeal Resolution Date:		Not reported
Disposition Status Date:		Not reported
Disposition Status:		Not reported
Disposition Status Description:		Not reported
Consent/Final Order Sequence Numb	•	
Consent/Final Order Respondent Na	ne:	Not reported

Not reported SEP Sequence Number: Not reported SEP Expenditure Amount: Not reported SEP Scheduled Completion Date: Not reported SEP Actual Date: Not reported SEP Defaulted Date: Not reported SEP Type: Not reported SEP Type Description: Not reported Proposed Amount: Not reported Final Monetary Amount: Not reported Paid Amount: Not reported Final Count: Not reported Final Amount: Not reported

Not reported

Found Violation: No

Consent/Final Order Lead Agency:

Enforcement Responsible Person:

Enforcement Responsible Sub-Organization:

Enforcement Type:

MAP FINDINGS Map ID Direction

Distance Elevation Site Database(s)

SUPERIOR TIE AND TIMBER (Continued)

1015734289

EDR ID Number

EPA ID Number

Agency Which Determined Violation: Not reported Not reported Violation Short Description: Date Violation was Determined: Not reported Actual Return to Compliance Date: Not reported Return to Compliance Qualifier: Not reported Violation Responsible Agency: Not reported Scheduled Compliance Date: Not reported Not reported Enforcement Identifier: Date of Enforcement Action: Not reported Enforcement Responsible Agency: Not reported **Enforcement Docket Number:** Not reported **Enforcement Attorney:** Not reported Corrective Action Component: Not reported Appeal Initiated Date: Not reported Appeal Resolution Date: Not reported Disposition Status Date: Not reported Not reported **Disposition Status:** Disposition Status Description: Not reported

Consent/Final Order Sequence Number:Not reported

Consent/Final Order Respondent Name: Not reported Consent/Final Order Lead Agency: Not reported

Enforcement Type: Not reported

Not reported Enforcement Responsible Person: Enforcement Responsible Sub-Organization: Not reported

SEP Sequence Number: Not reported

SEP Expenditure Amount: Not reported SEP Scheduled Completion Date: Not reported SEP Actual Date: Not reported SEP Defaulted Date: Not reported Not reported SEP Type: SEP Type Description: Not reported Proposed Amount: Not reported Final Monetary Amount: Not reported Paid Amount: Not reported Final Count: Not reported Final Amount: Not reported

Found Violation: Yes Agency Which Determined Violation: State

Violation Short Description: TSD IS-Ground-Water Monitoring

Not reported

Date Violation was Determined: 1987-05-28 00:00:00.0 Actual Return to Compliance Date: 1995-06-28 00:00:00.0

Return to Compliance Qualifier: Observed Violation Responsible Agency: State Scheduled Compliance Date: Not reported

Enforcement Identifier: 001

Date of Enforcement Action: 1987-09-09 00:00:00.0

Enforcement Responsible Agency: State **Enforcement Docket Number:** Not reported **Enforcement Attorney:** Not reported

Corrective Action Component: No Appeal Initiated Date: Not reported Appeal Resolution Date: Not reported Disposition Status Date: Not reported Disposition Status: Not reported

Consent/Final Order Sequence Number:Not reported

Disposition Status Description:

Direction Distance Elevation

Site Database(s) EPA ID Number

SUPERIOR TIE AND TIMBER (Continued)

1015734289

EDR ID Number

Consent/Final Order Respondent Name: Not reported
Consent/Final Order Lead Agency: Not reported
Enforcement Type: FINAL 3008(A) COMPLIANCE ORDER

Enforcement Responsible Person: Not reported

Enforcement Responsible Sub-Organization: NW

SEP Sequence Number: Not reported

SEP Expenditure Amount: Not reported SEP Scheduled Completion Date: Not reported SEP Actual Date: Not reported SEP Defaulted Date: Not reported SEP Type: Not reported SEP Type Description: Not reported Proposed Amount: 2000 Final Monetary Amount: Paid Amount: 8000 Final Count: Final Amount: 0

Found Violation: Yes
Agency Which Determined Violation: State

Violation Short Description:Generators - Pre-transportDate Violation was Determined:2009-08-18 00:00:00.0Actual Return to Compliance Date:2009-09-22 00:00:00.0

Return to Compliance Qualifier:

Violation Responsible Agency:

Scheduled Compliance Date:

Documented

State

Not reported

Enforcement Identifier: 378

Date of Enforcement Action: 2009-09-03 00:00:00.0

Enforcement Responsible Agency: State
Enforcement Docket Number: Not reported
Enforcement Attorney: Not reported
Corrective Action Component: No

Appeal Initiated Date:

Appeal Resolution Date:

Disposition Status Date:

Disposition Status:

Not reported

Consent/Final Order Sequence Number:Not reported

Consent/Final Order Respondent Name: Not reported Consent/Final Order Lead Agency: Not reported

Enforcement Type: WRITTEN INFORMAL
Enforcement Responsible Person: LAJAS
Enforcement Responsible Sub-Organization: NW

SEP Sequence Number: Not reported

SEP Expenditure Amount: Not reported SEP Scheduled Completion Date: Not reported SEP Actual Date: Not reported SEP Defaulted Date: Not reported SEP Type: Not reported SEP Type Description: Not reported Proposed Amount: Not reported Final Monetary Amount: Not reported Paid Amount: Not reported Final Count: Not reported Final Amount: Not reported

Found Violation: Yes

Distance Elevation Site EDR ID Number

Database(s) EPA ID Number

SUPERIOR TIE AND TIMBER (Continued)

1015734289

Agency Which Determined Violation: State

Violation Short Description:

Date Violation was Determined:

Actual Return to Compliance Date:

Generators - General
1992-07-16 00:00:00.0
1992-09-15 00:00:00.0

Return to Compliance Qualifier: Observed Violation Responsible Agency: State

Scheduled Compliance Date: 1992-09-16 00:00:00.0

Enforcement Identifier: 389

Date of Enforcement Action: 1992-08-12 00:00:00.0

Enforcement Responsible Agency: State
Enforcement Docket Number: Not reported
Enforcement Attorney: Not reported

Corrective Action Component: No

Appeal Initiated Date:

Appeal Resolution Date:

Disposition Status Date:

Disposition Status:

Not reported

Consent/Final Order Sequence Number:Not reported

Consent/Final Order Respondent Name: Not reported Consent/Final Order Lead Agency: Not reported

Enforcement Type: WRITTEN INFORMAL
Enforcement Responsible Person: LAMGB
Enforcement Responsible Sub-Organization: NW

SEP Sequence Number: Not reported

SEP Expenditure Amount: Not reported SEP Scheduled Completion Date: Not reported SEP Actual Date: Not reported SEP Defaulted Date: Not reported Not reported SEP Type: SEP Type Description: Not reported Proposed Amount: Not reported Final Monetary Amount: Not reported Paid Amount: Not reported Final Count: Not reported Final Amount: Not reported

Found Violation: Yes
Agency Which Determined Violation: State

Violation Short Description: Generators - Records/Reporting

Date Violation was Determined: 1992-07-16 00:00:00.0 Actual Return to Compliance Date: 1992-09-15 00:00:00.0

Return to Compliance Qualifier: Observed Violation Responsible Agency: State

Scheduled Compliance Date: 1992-09-16 00:00:00.0

Enforcement Identifier: 389

Date of Enforcement Action: 1992-08-12 00:00:00.0

Enforcement Responsible Agency: State
Enforcement Docket Number: Not reported
Enforcement Attorney: Not reported

Corrective Action Component: No

Appeal Initiated Date:

Appeal Resolution Date:

Disposition Status Date:

Disposition Status:

Not reported

Consent/Final Order Sequence Number:Not reported

MAP FINDINGS Map ID

Direction Distance

EDR ID Number Elevation Site Database(s) **EPA ID Number**

SUPERIOR TIE AND TIMBER (Continued)

1015734289

Consent/Final Order Respondent Name: Not reported Not reported Consent/Final Order Lead Agency: WRITTEN INFORMAL **Enforcement Type:** Enforcement Responsible Person: LAMGB Enforcement Responsible Sub-Organization: NW

SEP Sequence Number: Not reported

SEP Expenditure Amount: Not reported SEP Scheduled Completion Date: Not reported Not reported SEP Actual Date: SEP Defaulted Date: Not reported SEP Type: Not reported SEP Type Description: Not reported Proposed Amount: Not reported Final Monetary Amount: Not reported Paid Amount: Not reported Final Count: Not reported Final Amount: Not reported

Found Violation: No

Not reported Agency Which Determined Violation: Violation Short Description: Not reported Date Violation was Determined: Not reported Actual Return to Compliance Date: Not reported Return to Compliance Qualifier: Not reported Violation Responsible Agency: Not reported Scheduled Compliance Date: Not reported Enforcement Identifier: Not reported Date of Enforcement Action: Not reported Enforcement Responsible Agency: Not reported Not reported **Enforcement Docket Number: Enforcement Attorney:** Not reported Corrective Action Component: Not reported Appeal Initiated Date: Not reported Appeal Resolution Date: Not reported Disposition Status Date: Not reported Not reported **Disposition Status:** Disposition Status Description: Not reported

Consent/Final Order Sequence Number:Not reported

Consent/Final Order Respondent Name: Not reported Consent/Final Order Lead Agency: Not reported

Enforcement Type: Not reported

Enforcement Responsible Person: Not reported Enforcement Responsible Sub-Organization: Not reported

SEP Sequence Number: Not reported

SEP Expenditure Amount: Not reported SEP Scheduled Completion Date: Not reported SEP Actual Date: Not reported SEP Defaulted Date: Not reported SEP Type: Not reported SEP Type Description: Not reported Proposed Amount: Not reported Final Monetary Amount: Not reported Paid Amount: Not reported Final Count: Not reported Final Amount: Not reported

Found Violation: Yes

MAP FINDINGS Map ID Direction

Distance

Elevation Site Database(s) **EPA ID Number**

SUPERIOR TIE AND TIMBER (Continued)

1015734289

EDR ID Number

Agency Which Determined Violation: State

TSD IS-Ground-Water Monitoring Violation Short Description:

Date Violation was Determined: 1987-05-28 00:00:00.0 Actual Return to Compliance Date: 1995-06-28 00:00:00.0

Return to Compliance Qualifier: Observed Violation Responsible Agency: State Scheduled Compliance Date: Not reported

Enforcement Identifier: 001

1987-09-09 00:00:00.0 Date of Enforcement Action:

Enforcement Responsible Agency: State **Enforcement Docket Number:** Not reported Enforcement Attorney: Not reported

Corrective Action Component: No

Appeal Initiated Date: Not reported Appeal Resolution Date: Not reported Disposition Status Date: Not reported Not reported **Disposition Status:** Disposition Status Description: Not reported

Consent/Final Order Sequence Number:Not reported

Consent/Final Order Respondent Name: Not reported Consent/Final Order Lead Agency: Not reported

Enforcement Type: FINAL 3008(A) COMPLIANCE ORDER

Not reported Enforcement Responsible Person:

Enforcement Responsible Sub-Organization: NW

SEP Sequence Number:

Not reported SEP Expenditure Amount:

Not reported SEP Scheduled Completion Date: Not reported SEP Actual Date: Not reported SEP Defaulted Date: Not reported SEP Type: Not reported SEP Type Description: Not reported Proposed Amount: 2000 Final Monetary Amount: Paid Amount: 8000 Final Count: 0 Final Amount:

Found Violation: No

Agency Which Determined Violation: Not reported Violation Short Description: Not reported Date Violation was Determined: Not reported Actual Return to Compliance Date: Not reported Return to Compliance Qualifier: Not reported Violation Responsible Agency: Not reported Scheduled Compliance Date: Not reported Enforcement Identifier: Not reported Date of Enforcement Action: Not reported Enforcement Responsible Agency: Not reported **Enforcement Docket Number:** Not reported Not reported **Enforcement Attorney:** Corrective Action Component: Not reported Appeal Initiated Date: Not reported Appeal Resolution Date: Not reported Disposition Status Date: Not reported Disposition Status: Not reported Disposition Status Description: Not reported

Consent/Final Order Sequence Number:Not reported

Map ID MAP FINDINGS Direction

Distance Elevation Site EDR ID Number Database(s) EPA ID Number

Yes

SUPERIOR TIE AND TIMBER (Continued)

Found Violation:

1015734289

Consent/Final Order Respondent Name:		Not reported
Consent/Final Order Lead Agency:		Not reported
Enforcement Type: Not re	ported	
Enforcement Responsible Person:		Not reported
Enforcement Responsible Sub-Organization		Not reported
SEP Sequence Number: Not SEP Expenditure Amount:	reported	Not reported
SEP Scheduled Completion Date:		Not reported Not reported
SEP Actual Date:		Not reported
SEP Defaulted Date:		Not reported
SEP Type:		Not reported
SEP Type Description:		Not reported
Proposed Amount:		Not reported
Final Monetary Amount:		Not reported
Paid Amount:		Not reported
Final Count:		Not reported
Final Amount:		Not reported
Found Violation:		No
Agency Which Determined Violation:		Not reported
Violation Short Description:		Not reported
Date Violation was Determined:		Not reported
Actual Return to Compliance Date:		Not reported
Return to Compliance Qualifier:		Not reported
Violation Responsible Agency:		Not reported
Scheduled Compliance Date: Enforcement Identifier:		Not reported
Date of Enforcement Action:		Not reported Not reported
Enforcement Responsible Agency:		Not reported
Enforcement Docket Number:		Not reported
Enforcement Attorney:		Not reported
Corrective Action Component:		Not reported
Appeal Initiated Date:		Not reported
Appeal Resolution Date:		Not reported
Disposition Status Date:		Not reported
Disposition Status:		Not reported
Disposition Status Description:		Not reported
Consent/Final Order Sequence Number:Not	reported	
Consent/Final Order Respondent Name:		Not reported
Consent/Final Order Lead Agency:		Not reported
Enforcement Type: Not re	ported	
Enforcement Responsible Person:		Not reported
Enforcement Responsible Sub-Organization		Not reported
•	reported	
SEP Expenditure Amount:		Not reported
SEP Scheduled Completion Date:		Not reported
SEP Actual Date:		Not reported
SEP Defaulted Date: SEP Type:		Not reported Not reported
SEP Type Description:		Not reported
Proposed Amount:		Not reported
Final Monetary Amount:		Not reported
Paid Amount:		Not reported
Final Count:		Not reported
Final Amount:		Not reported
		sportou

Distance Elevation Site EDR ID Number

Database(s) EPA ID Number

SUPERIOR TIE AND TIMBER (Continued)

1015734289

Agency Which Determined Violation: State

Violation Short Description: TSD IS-Ground-Water Monitoring

Date Violation was Determined: 1987-05-28 00:00:00.0 Actual Return to Compliance Date: 1995-06-28 00:00:00.0

Return to Compliance Qualifier:

Violation Responsible Agency:

Scheduled Compliance Date:

Not reported

Enforcement Identifier: 001

Date of Enforcement Action: 1987-09-09 00:00:00.0

Enforcement Responsible Agency: State
Enforcement Docket Number: Not reported
Enforcement Attorney: Not reported

Corrective Action Component: No

Appeal Initiated Date:

Appeal Resolution Date:

Disposition Status Date:

Disposition Status:

Not reported

Consent/Final Order Sequence Number:Not reported

Consent/Final Order Respondent Name: Not reported Consent/Final Order Lead Agency: Not reported

Enforcement Type: FINAL 3008(A) COMPLIANCE ORDER

Enforcement Responsible Person: Not reported

Enforcement Responsible Sub-Organization: NW

SEP Sequence Number: Not reported

SEP Expenditure Amount:

SEP Scheduled Completion Date:

Not reported
SEP Actual Date:

Not reported
SEP Defaulted Date:

Not reported
SEP Type:

Not reported
SEP Type Description:

Proposed Amount:

2000

Final Monetary Amount:

O treported
Do treport

 Final Monetary Amount:
 0

 Paid Amount:
 8000

 Final Count:
 1

 Final Amount:
 0

Found Violation: No Agency Which Determined Violation: Not

Not reported Violation Short Description: Not reported Date Violation was Determined: Not reported Actual Return to Compliance Date: Not reported Return to Compliance Qualifier: Not reported Violation Responsible Agency: Not reported Scheduled Compliance Date: Not reported Enforcement Identifier: Not reported Date of Enforcement Action: Not reported Enforcement Responsible Agency: Not reported **Enforcement Docket Number:** Not reported Not reported **Enforcement Attorney:** Corrective Action Component: Not reported Appeal Initiated Date: Not reported Appeal Resolution Date: Not reported Disposition Status Date: Not reported Disposition Status: Not reported Disposition Status Description: Not reported

Consent/Final Order Sequence Number:Not reported

MAP FINDINGS Map ID Direction

Distance Elevation

Site Database(s) **EPA ID Number**

SUPERIOR TIE AND TIMBER (Continued)

1015734289

EDR ID Number

Consent/Final Order Respondent Name: Not reported Not reported Consent/Final Order Lead Agency:

Enforcement Type: Not reported

Enforcement Responsible Person: Not reported Enforcement Responsible Sub-Organization: Not reported

SEP Sequence Number: Not reported

SEP Expenditure Amount: Not reported SEP Scheduled Completion Date: Not reported SEP Actual Date: Not reported SEP Defaulted Date: Not reported SEP Type: Not reported SEP Type Description: Not reported Proposed Amount: Not reported Final Monetary Amount: Not reported Paid Amount: Not reported Final Count: Not reported Final Amount: Not reported

Found Violation: Yes Agency Which Determined Violation: State

TSD IS-Ground-Water Monitoring Violation Short Description:

Date Violation was Determined: 1987-05-28 00:00:00.0 Actual Return to Compliance Date: 1995-06-28 00:00:00.0

Return to Compliance Qualifier: Observed Violation Responsible Agency: State Scheduled Compliance Date: Not reported

Enforcement Identifier: 001

Date of Enforcement Action: 1987-09-09 00:00:00.0

Enforcement Responsible Agency: State **Enforcement Docket Number:** Not reported **Enforcement Attorney:** Not reported Corrective Action Component: Nο

Appeal Initiated Date: Not reported Appeal Resolution Date: Not reported Not reported Disposition Status Date: Not reported **Disposition Status:** Not reported Disposition Status Description:

Consent/Final Order Sequence Number:Not reported

Consent/Final Order Respondent Name: Not reported Consent/Final Order Lead Agency: Not reported **Enforcement Type:** FINAL 3008(A) COMPLIANCE ORDER Enforcement Responsible Person: Not reported

Enforcement Responsible Sub-Organization: NW

SEP Sequence Number: Not reported

SEP Expenditure Amount: Not reported SEP Scheduled Completion Date: Not reported SEP Actual Date: Not reported SEP Defaulted Date: Not reported SEP Type: Not reported SEP Type Description: Not reported Proposed Amount: 2000 Final Monetary Amount: 8000 Paid Amount: Final Count: Final Amount: 0

Found Violation: No Map ID MAP FINDINGS Direction

Distance Elevation Site

Site Database(s) EPA ID Number

SUPERIOR TIE AND TIMBER (Continued)

1015734289

EDR ID Number

PERIOR TIE AND TIMBER (Continued)	
Agency Which Determined Violation:	Not reported
Violation Short Description:	Not reported
Date Violation was Determined:	Not reported
Actual Return to Compliance Date:	Not reported
Return to Compliance Qualifier:	Not reported
Violation Responsible Agency:	Not reported
Scheduled Compliance Date:	Not reported
Enforcement Identifier:	Not reported
Date of Enforcement Action:	Not reported
Enforcement Responsible Agency:	Not reported
Enforcement Docket Number:	Not reported
Enforcement Attorney:	Not reported
Corrective Action Component:	Not reported
Appeal Initiated Date:	Not reported
Appeal Resolution Date:	Not reported
Disposition Status Date:	Not reported
Disposition Status:	Not reported
Disposition Status Description:	Not reported
Consent/Final Order Sequence Number:Not reported	
Consent/Final Order Respondent Name:	Not reported
Consent/Final Order Lead Agency:	Not reported
Enforcement Type: Not reported	
Enforcement Responsible Person:	Not reported
Enforcement Responsible Sub-Organization:	Not reported
SEP Sequence Number: Not reported	
SEP Expenditure Amount:	Not reported
SEP Scheduled Completion Date:	Not reported
SEP Actual Date:	Not reported
SEP Defaulted Date:	Not reported
SEP Type:	Not reported
SEP Type Description:	Not reported
Proposed Amount:	Not reported
Final Monetary Amount:	Not reported
Paid Amount:	Not reported
Final Count:	Not reported
Final Amount:	Not reported
Found Violation:	No

Agency Which Determined Violation: Not reported Violation Short Description: Not reported Date Violation was Determined: Not reported Actual Return to Compliance Date: Not reported Return to Compliance Qualifier: Not reported Not reported Violation Responsible Agency: Scheduled Compliance Date: Not reported Enforcement Identifier: Not reported Date of Enforcement Action: Not reported Enforcement Responsible Agency: Not reported Enforcement Docket Number: Not reported Not reported Enforcement Attorney: Corrective Action Component: Not reported Appeal Initiated Date: Not reported Appeal Resolution Date: Not reported Disposition Status Date: Not reported Disposition Status: Not reported Disposition Status Description: Not reported

Distance Elevation

Site Database(s) EPA ID Number

SUPERIOR TIE AND TIMBER (Continued)

1015734289

EDR ID Number

Consent/Final Order Respondent Name: Not reported Consent/Final Order Lead Agency: Not reported

Enforcement Type: Not reported

Enforcement Responsible Person:

Not reported

Personable Sub Organization:

Not reported

Enforcement Responsible Sub-Organization: Not reported

SEP Sequence Number: Not reported

SEP Expenditure Amount: Not reported SEP Scheduled Completion Date: Not reported SEP Actual Date: Not reported SEP Defaulted Date: Not reported SEP Type: Not reported SEP Type Description: Not reported Proposed Amount: Not reported Final Monetary Amount: Not reported Paid Amount: Not reported Final Count: Not reported Final Amount: Not reported

Found Violation: Yes
Agency Which Determined Violation: State

Violation Short Description:Generators - GeneralDate Violation was Determined:2001-11-05 00:00:00:00Actual Return to Compliance Date:2002-11-26 00:00:00:00

Return to Compliance Qualifier: Documented

Violation Responsible Agency: State

Scheduled Compliance Date: 2002-07-04 00:00:00.0

Enforcement Identifier: 616

Date of Enforcement Action: 2002-04-30 00:00:00.0

Enforcement Responsible Agency: State
Enforcement Docket Number: HE-C-01-0616
Enforcement Attorney: Not reported

Corrective Action Component: No

Appeal Initiated Date:

Appeal Resolution Date:

Disposition Status Date:

Disposition Status:

Not reported

Consent/Final Order Sequence Number:Not reported

Consent/Final Order Respondent Name: Not reported
Consent/Final Order Lead Agency: Not reported
Enforcement Type: INITIAL 3008(A) COMPLIANCE
Enforcement Responsible Person: LAAED
Enforcement Responsible Sub-Organization: HQ

SEP Sequence Number: Not reported

SEP Expenditure Amount: Not reported SEP Scheduled Completion Date: Not reported SEP Actual Date: Not reported SEP Defaulted Date: Not reported SEP Type: Not reported SEP Type Description: Not reported Proposed Amount: Not reported Final Monetary Amount: Not reported Paid Amount: Not reported Final Count: Not reported Final Amount: Not reported

Found Violation: No

Distance Elevation Site EDR ID Number

Database(s) EPA ID Number

SUPERIOR TIE AND TIMBER (Continued)

1015734289

Agency Which Determined Violation: Not reported Not reported Violation Short Description: Date Violation was Determined: Not reported Actual Return to Compliance Date: Not reported Return to Compliance Qualifier: Not reported Violation Responsible Agency: Not reported Scheduled Compliance Date: Not reported Not reported Enforcement Identifier: Date of Enforcement Action: Not reported Enforcement Responsible Agency: Not reported **Enforcement Docket Number:** Not reported Enforcement Attorney: Not reported Corrective Action Component: Not reported Appeal Initiated Date: Not reported Appeal Resolution Date: Not reported Disposition Status Date: Not reported Not reported **Disposition Status:** Disposition Status Description: Not reported Consent/Final Order Sequence Number:Not reported

Consent/Final Order Respondent Name: Not reported Consent/Final Order Lead Agency: Not reported

Enforcement Type: Not reported

Enforcement Responsible Person: Not reported Enforcement Responsible Sub-Organization: Not reported

SEP Sequence Number: Not reported

SEP Expenditure Amount: Not reported SEP Scheduled Completion Date: Not reported SEP Actual Date: Not reported SEP Defaulted Date: Not reported Not reported SEP Type: SEP Type Description: Not reported Proposed Amount: Not reported Final Monetary Amount: Not reported Paid Amount: Not reported Final Count: Not reported Final Amount: Not reported

Found Violation: Yes
Agency Which Determined Violation: State

Violation Short Description:Generators - GeneralDate Violation was Determined:2001-11-05 00:00:00:00.Actual Return to Compliance Date:2002-11-26 00:00:00.

Return to Compliance Qualifier: Documented Violation Responsible Agency: State

Scheduled Compliance Date: 2002-07-04 00:00:00.0

Enforcement Identifier: 616

Date of Enforcement Action: 2002-04-30 00:00:00.0

Enforcement Responsible Agency:

Enforcement Docket Number:

Enforcement Attorney:

State

HE-C-01-0616

Not reported

Corrective Action Component: No

Appeal Initiated Date:

Appeal Resolution Date:

Disposition Status Date:

Disposition Status:

Not reported

Consent/Final Order Sequence Number:Not reported

MAP FINDINGS Map ID

Direction Distance

EDR ID Number Elevation Site Database(s) **EPA ID Number**

Not reported

SUPERIOR TIE AND TIMBER (Continued)

1015734289

Consent/Final Order Respondent Name: Not reported Consent/Final Order Lead Agency: Not reported INITIAL 3008(A) COMPLIANCE **Enforcement Type:** Enforcement Responsible Person: LAAED Enforcement Responsible Sub-Organization: HQ SEP Sequence Number: Not reported

SEP Expenditure Amount: Not reported SEP Scheduled Completion Date: Not reported Not reported SEP Actual Date: SEP Defaulted Date: Not reported SEP Type: Not reported SEP Type Description: Not reported Proposed Amount: Not reported Final Monetary Amount: Not reported Paid Amount: Not reported Final Count: Not reported Final Amount: Not reported

Found Violation: No

Agency Which Determined Violation:

Violation Short Description: Not reported Date Violation was Determined: Not reported Actual Return to Compliance Date: Not reported Return to Compliance Qualifier: Not reported Violation Responsible Agency: Not reported Scheduled Compliance Date: Not reported Enforcement Identifier: Not reported Date of Enforcement Action: Not reported Enforcement Responsible Agency: Not reported Not reported **Enforcement Docket Number: Enforcement Attorney:** Not reported Corrective Action Component: Not reported Appeal Initiated Date: Not reported Appeal Resolution Date: Not reported Disposition Status Date: Not reported Not reported **Disposition Status:** Disposition Status Description: Not reported

Consent/Final Order Sequence Number:Not reported

Consent/Final Order Respondent Name: Not reported Consent/Final Order Lead Agency: Not reported

Enforcement Type: Not reported

Enforcement Responsible Person: Not reported Enforcement Responsible Sub-Organization: Not reported

SEP Sequence Number: Not reported

SEP Expenditure Amount: Not reported SEP Scheduled Completion Date: Not reported SEP Actual Date: Not reported SEP Defaulted Date: Not reported SEP Type: Not reported SEP Type Description: Not reported Proposed Amount: Not reported Final Monetary Amount: Not reported Paid Amount: Not reported Final Count: Not reported Final Amount: Not reported

Found Violation: No

Distance Elevation Site EDR ID Number

Database(s) EPA ID Number

SUPERIOR TIE AND TIMBER (Continued)

1015734289

Agency Which Determined Violation: Not reported Not reported Violation Short Description: Date Violation was Determined: Not reported Actual Return to Compliance Date: Not reported Return to Compliance Qualifier: Not reported Violation Responsible Agency: Not reported Scheduled Compliance Date: Not reported Not reported Enforcement Identifier: Date of Enforcement Action: Not reported Enforcement Responsible Agency: Not reported **Enforcement Docket Number:** Not reported Enforcement Attorney: Not reported Corrective Action Component: Not reported Appeal Initiated Date: Not reported Appeal Resolution Date: Not reported Disposition Status Date: Not reported Not reported **Disposition Status:** Disposition Status Description: Not reported Consent/Final Order Sequence Number:Not reported

Consent/Final Order Respondent Name: Not reported Consent/Final Order Lead Agency: Not reported

Enforcement Type: Not reported

Enforcement Responsible Person: Not reported Enforcement Responsible Sub-Organization: Not reported

SEP Sequence Number: Not reported

SEP Expenditure Amount: Not reported SEP Scheduled Completion Date: Not reported SEP Actual Date: Not reported SEP Defaulted Date: Not reported Not reported SEP Type: SEP Type Description: Not reported Proposed Amount: Not reported Final Monetary Amount: Not reported Paid Amount: Not reported Final Count: Not reported Final Amount: Not reported

Found Violation: Yes
Agency Which Determined Violation: State

Violation Short Description:Generators - GeneralDate Violation was Determined:1992-07-16 00:00:00:00Actual Return to Compliance Date:1992-09-15 00:00:00:00

Return to Compliance Qualifier:

Observed
Violation Responsible Agency:

State

Scheduled Compliance Date: 1992-09-16 00:00:00.0

Enforcement Identifier: 389

Date of Enforcement Action: 1992-08-12 00:00:00.0

Enforcement Responsible Agency: State
Enforcement Docket Number: Not reported
Enforcement Attorney: Not reported
Corrective Action Component: No

Appeal Initiated Date:

Appeal Resolution Date:

Disposition Status Date:

Not reported

Consent/Final Order Sequence Number:Not reported

Distance Elevation

Site Database(s) EPA ID Number

SUPERIOR TIE AND TIMBER (Continued)

1015734289

EDR ID Number

Consent/Final Order Respondent Name: Not reported
Consent/Final Order Lead Agency: Not reported
Enforcement Type: WRITTEN INFORMAL
Enforcement Responsible Person: LAMGB
Enforcement Responsible Sub-Organization: NW
SEP Sequence Number: Not reported

SEP Expenditure Amount: Not reported SEP Scheduled Completion Date: Not reported SEP Actual Date: Not reported SEP Defaulted Date: Not reported SEP Type: Not reported SEP Type Description: Not reported Proposed Amount: Not reported Final Monetary Amount: Not reported Paid Amount: Not reported Final Count: Not reported Final Amount: Not reported

Found Violation: Yes
Agency Which Determined Violation: State

Violation Short Description:Generators - ManifestDate Violation was Determined:2000-05-17 00:00:00.0Actual Return to Compliance Date:2000-05-17 00:00:00.0

Return to Compliance Qualifier:

Violation Responsible Agency:

Scheduled Compliance Date:

Not reported

Enforcement Identifier: 286

Date of Enforcement Action: 2000-10-18 00:00:00.0

Enforcement Responsible Agency: State
Enforcement Docket Number: Not reported
Enforcement Attorney: Not reported
Corrective Action Component: No

Appeal Initiated Date:

Appeal Resolution Date:

Disposition Status Date:

Disposition Status:

Not reported

Consent/Final Order Sequence Number:Not reported

Consent/Final Order Respondent Name: Not reported Consent/Final Order Lead Agency: Not reported

Enforcement Type: WRITTEN INFORMAL

Enforcement Responsible Person:

Enforcement Responsible Sub-Organization:

Not reported

Not reported

SEP Sequence Number: Not reported

SEP Expenditure Amount: Not reported SEP Scheduled Completion Date: Not reported SEP Actual Date: Not reported SEP Defaulted Date: Not reported SEP Type: Not reported SEP Type Description: Not reported Proposed Amount: Not reported Final Monetary Amount: Not reported Paid Amount: Not reported Final Count: Not reported Final Amount: Not reported

Found Violation: Yes

Distance Elevation

Site Database(s) EPA ID Number

SUPERIOR TIE AND TIMBER (Continued)

1015734289

EDR ID Number

Agency Which Determined Violation: State

Violation Short Description:Generators - GeneralDate Violation was Determined:2001-11-05 00:00:00.0Actual Return to Compliance Date:2002-11-26 00:00:00.0

Return to Compliance Qualifier: Documented Violation Responsible Agency: State

Scheduled Compliance Date: 2002-07-04 00:00:00.0

Enforcement Identifier: 616

Date of Enforcement Action: 2002-04-30 00:00:00.0

Enforcement Responsible Agency: State
Enforcement Docket Number: HE-C-01-0616
Enforcement Attorney: Not reported

Corrective Action Component: No

Appeal Initiated Date:

Appeal Resolution Date:

Disposition Status Date:

Disposition Status:

Not reported

Consent/Final Order Sequence Number:Not reported

Consent/Final Order Respondent Name: Not reported
Consent/Final Order Lead Agency: Not reported
Enforcement Type: INITIAL 3008(A) COMPLIANCE
Enforcement Responsible Person: LAAED
Enforcement Responsible Sub-Organization: HQ

SEP Sequence Number: Not reported

SEP Expenditure Amount: Not reported SEP Scheduled Completion Date: Not reported SEP Actual Date: Not reported SEP Defaulted Date: Not reported SEP Type: Not reported SEP Type Description: Not reported Proposed Amount: Not reported Final Monetary Amount: Not reported Paid Amount: Not reported Final Count: Not reported Final Amount: Not reported

Found Violation: Yes
Agency Which Determined Violation: State

Violation Short Description:Used Oil - GeneratorsDate Violation was Determined:2009-08-18 00:00:00.0Actual Return to Compliance Date:2009-09-22 00:00:00.0

Return to Compliance Qualifier:

Violation Responsible Agency:

Scheduled Compliance Date:

Documented

State

Not reported

Enforcement Identifier: 378

Date of Enforcement Action: 2009-09-03 00:00:00.0

Not reported

Enforcement Responsible Agency: State
Enforcement Docket Number: Not reported
Enforcement Attorney: Not reported

Corrective Action Component:

Appeal Initiated Date:

Appeal Resolution Date:

Disposition Status Date:

Disposition Status:

Not reported

Not reported

Not reported

Consent/Final Order Sequence Number:Not reported

Disposition Status Description:

Direction Distance Elevation

tance EDR ID Number vation Site Database(s) EPA ID Number

NW

Not reported

Not reported

SUPERIOR TIE AND TIMBER (Continued)

Final Amount:

1015734289

Consent/Final Order Respondent Name: Not reported Consent/Final Order Lead Agency: Not reported Enforcement Type: WRITTEN INFORMAL Enforcement Responsible Person: LAJAS

SEP Sequence Number: Not reported

Enforcement Responsible Sub-Organization:

SEP Expenditure Amount: Not reported SEP Scheduled Completion Date: Not reported Not reported SEP Actual Date: SEP Defaulted Date: Not reported SEP Type: Not reported SEP Type Description: Not reported Proposed Amount: Not reported Final Monetary Amount: Not reported Paid Amount: Not reported Final Count: Not reported

Found Violation: No

Agency Which Determined Violation:

Violation Short Description: Not reported Date Violation was Determined: Not reported Actual Return to Compliance Date: Not reported Return to Compliance Qualifier: Not reported Violation Responsible Agency: Not reported Scheduled Compliance Date: Not reported Enforcement Identifier: Not reported Date of Enforcement Action: Not reported Enforcement Responsible Agency: Not reported Not reported **Enforcement Docket Number: Enforcement Attorney:** Not reported Corrective Action Component: Not reported Appeal Initiated Date: Not reported Appeal Resolution Date: Not reported Disposition Status Date: Not reported Not reported **Disposition Status:** Disposition Status Description: Not reported

Consent/Final Order Sequence Number:Not reported

Consent/Final Order Respondent Name: Not reported Consent/Final Order Lead Agency: Not reported

Enforcement Type: Not reported

Enforcement Responsible Person:

Enforcement Responsible Sub-Organization:

Not reported

Not reported

SEP Sequence Number: Not reported

SEP Expenditure Amount: Not reported SEP Scheduled Completion Date: Not reported SEP Actual Date: Not reported SEP Defaulted Date: Not reported SEP Type: Not reported SEP Type Description: Not reported Proposed Amount: Not reported Final Monetary Amount: Not reported Paid Amount: Not reported Final Count: Not reported Final Amount: Not reported

Found Violation: Yes

Distance Elevation

Site Database(s) EPA ID Number

SUPERIOR TIE AND TIMBER (Continued)

1015734289

EDR ID Number

Agency Which Determined Violation: State

Violation Short Description:Generators - GeneralDate Violation was Determined:2000-05-17 00:00:00.0Actual Return to Compliance Date:2000-05-17 00:00:00.0

Return to Compliance Qualifier:

Violation Responsible Agency:

Scheduled Compliance Date:

Enforcement Identifier:

Observed

State

Not reported

286

Date of Enforcement Action: 2000-10-18 00:00:00.0

Enforcement Responsible Agency: State
Enforcement Docket Number: Not reported
Enforcement Attorney: Not reported

Corrective Action Component: No

Appeal Initiated Date:

Appeal Resolution Date:

Disposition Status Date:

Disposition Status:

Not reported

Consent/Final Order Sequence Number:Not reported

Consent/Final Order Respondent Name: Not reported Consent/Final Order Lead Agency: Not reported

Enforcement Type: WRITTEN INFORMAL

Enforcement Responsible Person: Not reported Enforcement Responsible Sub-Organization: Not reported

SEP Sequence Number: Not reported

SEP Expenditure Amount: Not reported SEP Scheduled Completion Date: Not reported SEP Actual Date: Not reported SEP Defaulted Date: Not reported Not reported SEP Type: SEP Type Description: Not reported Proposed Amount: Not reported Final Monetary Amount: Not reported Paid Amount: Not reported Final Count: Not reported Not reported Final Amount:

Found Violation: No

Agency Which Determined Violation: Not reported Violation Short Description: Not reported Date Violation was Determined: Not reported Actual Return to Compliance Date: Not reported Return to Compliance Qualifier: Not reported Violation Responsible Agency: Not reported Scheduled Compliance Date: Not reported Enforcement Identifier: Not reported Date of Enforcement Action: Not reported Enforcement Responsible Agency: Not reported **Enforcement Docket Number:** Not reported Not reported **Enforcement Attorney:** Corrective Action Component: Not reported Appeal Initiated Date: Not reported Appeal Resolution Date: Not reported Disposition Status Date: Not reported Disposition Status: Not reported Disposition Status Description: Not reported

Consent/Final Order Sequence Number:Not reported

Distance Elevation S

on Site Database(s) EPA ID Number

SUPERIOR TIE AND TIMBER (Continued)

1015734289

EDR ID Number

Consent/Final Order Respondent Name: Not reported Consent/Final Order Lead Agency: Not reported

Enforcement Type: Not reported

Enforcement Responsible Person:

Not reported Enforcement Responsible Sub-Organization:

Not reported

SEP Sequence Number: Not reported

SEP Expenditure Amount: Not reported SEP Scheduled Completion Date: Not reported SEP Actual Date: Not reported SEP Defaulted Date: Not reported SEP Type: Not reported Not reported SEP Type Description: Proposed Amount: Not reported Final Monetary Amount: Not reported Paid Amount: Not reported Final Count: Not reported Final Amount: Not reported

Evaluation Action Summary:

Evaluation Date: 1992-09-15 00:00:00.0

Evaluation Responsible Agency: State Found Violation: Yes

Evaluation Type Description: COMPLIANCE SCHEDULE EVALUATION

Evaluation Responsible Person Identifier: LAMGB Evaluation Responsible Sub-Organization: NW

Actual Return to Compliance Date: 1992-09-15 00:00:00.0 Scheduled Compliance Date: 1992-09-16 00:00:00.0

Date of Request:

Date Response Received:

Request Agency:

Former Citation:

Not reported

Not reported

Not reported

Not reported

Evaluation Date: 2001-12-13 00:00:00.0

Evaluation Responsible Agency: State Found Violation: No

Evaluation Type Description: COMPLIANCE EVALUATION INSPECTION ON-SITE

Evaluation Responsible Person Identifier:

Evaluation Responsible Sub-Organization:

NW

Actual Return to Compliance Date:

Scheduled Compliance Date:

Not reported

Date of Request:

Date Response Received:

Not reported

Not reported

Not reported

Request Agency: Not reported Former Citation: Not reported

Evaluation Date: 2016-02-24 00:00:00.0

Evaluation Responsible Agency: State Found Violation: No

Evaluation Type Description: COMPLIANCE EVALUATION INSPECTION ON-SITE

Evaluation Responsible Person Identifier: LAKOB
Evaluation Responsible Sub-Organization: SW
Actual Return to Compliance Pate:

Actual Return to Compliance Date:

Scheduled Compliance Date:

Not reported

Not reported

Date of Request:

Not reported

Not reported

Not reported

Not reported

Not reported

Request Agency:

Not reported

Not reported

Not reported

Not reported

Not reported

Distance Elevation Site EDR ID Number

Database(s) EPA ID Number

SUPERIOR TIE AND TIMBER (Continued)

1015734289

Evaluation Date: 1996-04-30 00:00:00.0

Evaluation Responsible Agency: State Found Violation: No

Evaluation Type Description: FOCUSED COMPLIANCE INSPECTION

Evaluation Responsible Person Identifier:

Evaluation Responsible Sub-Organization:

GO

Actual Return to Compliance Date:

Not reported

Not reported

Date of Request:

Date Response Received:

Request Agency:

Former Citation:

Not reported

Evaluation Date: 1987-05-28 00:00:00.0

Evaluation Responsible Agency: State Found Violation: Yes

Evaluation Type Description: COMPLIANCE EVALUATION INSPECTION ON-SITE

Evaluation Responsible Person Identifier: LAMFP
Evaluation Responsible Sub-Organization: Not reported

Actual Return to Compliance Date: 1995-06-28 00:00:00.0

Scheduled Compliance Date:

Date of Request:

Not reported

Not reported

Not reported

Not reported

Not reported

Not reported

Request Agency:

Not reported

Former Citation:

Not reported

Evaluation Date: 2009-08-18 00:00:00.0

Evaluation Responsible Agency: State Found Violation: Yes

Evaluation Type Description: COMPLIANCE EVALUATION INSPECTION ON-SITE

Evaluation Responsible Person Identifier: LAJAS
Evaluation Responsible Sub-Organization: NW

Actual Return to Compliance Date: 2009-09-22 00:00:00.0

Scheduled Compliance Date:

Date of Request:

Not reported

Evaluation Date: 1992-09-15 00:00:00.0

Evaluation Responsible Agency: State Found Violation: Yes

Evaluation Type Description: COMPLIANCE SCHEDULE EVALUATION

Evaluation Responsible Person Identifier: LAMGB Evaluation Responsible Sub-Organization: NW

Actual Return to Compliance Date: 1992-09-15 00:00:00.0 Scheduled Compliance Date: 1992-09-16 00:00:00.0

Date of Request:

Date Response Received:

Request Agency:

Former Citation:

Not reported

Not reported

Not reported

Evaluation Date: 1992-07-16 00:00:00.0

Evaluation Responsible Agency: State Found Violation: Yes

Evaluation Type Description: COMPLIANCE EVALUATION INSPECTION ON-SITE

Evaluation Responsible Person Identifier: LAMGB

MAP FINDINGS Map ID Direction

Distance Elevation

EDR ID Number Site Database(s) **EPA ID Number**

SUPERIOR TIE AND TIMBER (Continued)

1015734289

Evaluation Responsible Sub-Organization: NW

Actual Return to Compliance Date: 1992-09-15 00:00:00.0 Scheduled Compliance Date: 1992-09-16 00:00:00.0

Date of Request: Not reported Date Response Received: Not reported Request Agency: Not reported Former Citation: Not reported

Evaluation Date: 2020-07-28 00:00:00.0

Evaluation Responsible Agency: State Found Violation: Nο

COMPLIANCE EVALUATION INSPECTION ON-SITE Evaluation Type Description:

Evaluation Responsible Person Identifier: **LAKOB** Evaluation Responsible Sub-Organization: NW Actual Return to Compliance Date: Not reported Scheduled Compliance Date: Not reported Date of Request: Not reported Date Response Received:

Not reported Request Agency: Not reported Former Citation: Not reported

Evaluation Date: 1995-06-28 00:00:00.0

Evaluation Responsible Agency: State Found Violation: Yes

COMPLIANCE SCHEDULE EVALUATION Evaluation Type Description:

Evaluation Responsible Person Identifier: LABJJ **Evaluation Responsible Sub-Organization:** NW

Actual Return to Compliance Date: 1995-06-28 00:00:00.0

Scheduled Compliance Date: Not reported Date of Request: Not reported Not reported Date Response Received: Request Agency: Not reported Former Citation: Not reported

Evaluation Date: 1988-06-22 00:00:00.0

Evaluation Responsible Agency: State Found Violation: No

COMPLIANCE EVALUATION INSPECTION ON-SITE **Evaluation Type Description:**

Evaluation Responsible Person Identifier: **LALVF** Evaluation Responsible Sub-Organization: Not reported Actual Return to Compliance Date: Not reported Scheduled Compliance Date: Not reported Date of Request: Not reported Not reported Date Response Received: Request Agency: Not reported Former Citation: Not reported

Evaluation Date: 2007-01-10 00:00:00.0

Evaluation Responsible Agency: State Found Violation: Nο

COMPLIANCE EVALUATION INSPECTION ON-SITE **Evaluation Type Description:**

Evaluation Responsible Person Identifier: **LAJAS** Evaluation Responsible Sub-Organization: NW

Actual Return to Compliance Date: Not reported Scheduled Compliance Date: Not reported Date of Request: Not reported Date Response Received: Not reported

Distance Elevation Site EDR ID Number

Database(s) EPA ID Number

SUPERIOR TIE AND TIMBER (Continued)

1015734289

Request Agency: Not reported Former Citation: Not reported

Evaluation Date: 1995-06-28 00:00:00.0

Evaluation Responsible Agency: State Found Violation: Yes

Evaluation Type Description: COMPLIANCE SCHEDULE EVALUATION

Evaluation Responsible Person Identifier: LABJJ
Evaluation Responsible Sub-Organization: NW

Actual Return to Compliance Date: 1995-06-28 00:00:00.0

Scheduled Compliance Date:

Date of Request:

Not reported

Not reported

Not reported

Not reported

Not reported

Not reported

Request Agency:

Not reported

Not reported

Not reported

Not reported

Evaluation Date: 1991-02-25 00:00:00.0

Evaluation Responsible Agency: State Found Violation: No

Evaluation Type Description: COMPLIANCE EVALUATION INSPECTION ON-SITE

Evaluation Responsible Person Identifier: LAABD Evaluation Responsible Sub-Organization: NW

Actual Return to Compliance Date:

Scheduled Compliance Date:

Not reported
Date of Request:

Not reported
Not reported
Not reported
Request Agency:

Former Citation:

Not reported
Not reported
Not reported
Not reported

Evaluation Date: 1987-05-28 00:00:00.0

Evaluation Responsible Agency: State Found Violation: Yes

Evaluation Type Description: GROUNDWATER MONITORING EVALUATION

Evaluation Responsible Person Identifier: LADPP
Evaluation Responsible Sub-Organization: Not reported

Actual Return to Compliance Date: 1995-06-28 00:00:00.0

Scheduled Compliance Date:

Date of Request:

Not reported

Not reported

Not reported

Not reported

Not reported

Not reported

Request Agency:

Not reported

Former Citation:

Not reported

Evaluation Date: 1990-03-12 00:00:00.0

Evaluation Responsible Agency: State Found Violation: No

Evaluation Type Description: COMPLIANCE EVALUATION INSPECTION ON-SITE

Evaluation Responsible Person Identifier: LAABD Evaluation Responsible Sub-Organization: Not reported Actual Return to Compliance Date: Not reported Scheduled Compliance Date: Not reported Date of Request: Not reported Date Response Received: Not reported Request Agency: Not reported Former Citation: Not reported

Evaluation Date: 2005-12-09 00:00:00.0

Evaluation Responsible Agency: State

Distance EDR ID Number
Elevation Site EPA ID Number

SUPERIOR TIE AND TIMBER (Continued)

1015734289

Found Violation: No

Evaluation Type Description: COMPLIANCE EVALUATION INSPECTION ON-SITE

Evaluation Responsible Person Identifier: Not reported

Evaluation Responsible Sub-Organization: NW

Actual Return to Compliance Date:

Scheduled Compliance Date:

Not reported

Request Agency:

Not reported

Not reported

Not reported

Not reported

Evaluation Date: 2001-11-05 00:00:00.0

Evaluation Responsible Agency: State Found Violation: Yes

Evaluation Type Description: FOCUSED COMPLIANCE INSPECTION

Evaluation Responsible Person Identifier: LAAED Evaluation Responsible Sub-Organization: HQ

Actual Return to Compliance Date: 2002-11-26 00:00:00.0 Scheduled Compliance Date: 2002-07-04 00:00:00.0

Date of Request:

Date Response Received:

Request Agency:

Former Citation:

Not reported

Not reported

Not reported

Not reported

Evaluation Date: 1997-05-28 00:00:00.0

Evaluation Responsible Agency: State Found Violation: No

Evaluation Type Description: FOCUSED COMPLIANCE INSPECTION

Evaluation Responsible Person Identifier: LABJJ Evaluation Responsible Sub-Organization: NW

Actual Return to Compliance Date:

Scheduled Compliance Date:

Not reported
Date of Request:

Not reported
Date Response Received:

Request Agency:

Former Citation:

Not reported
Not reported
Not reported
Not reported
Not reported

Evaluation Date: 2001-11-05 00:00:00.0

Evaluation Responsible Agency: State Found Violation: Yes

Evaluation Type Description: FOCUSED COMPLIANCE INSPECTION

Evaluation Responsible Person Identifier: LAAED Evaluation Responsible Sub-Organization: HQ

Actual Return to Compliance Date: 2002-11-26 00:00:00.0 Scheduled Compliance Date: 2002-07-04 00:00:00.0

Date of Request:

Date Response Received:

Request Agency:

Former Citation:

Not reported

Not reported

Not reported

Not reported

Evaluation Date: 2004-03-30 00:00:00.0

Evaluation Responsible Agency: State Found Violation: No

Evaluation Type Description: COMPLIANCE EVALUATION INSPECTION ON-SITE

Evaluation Responsible Person Identifier: LABJJ
Evaluation Responsible Sub-Organization: NW

Actual Return to Compliance Date: Not reported

Distance Elevation Site EDR ID Number

Database(s) EPA ID Number

SUPERIOR TIE AND TIMBER (Continued)

1015734289

Scheduled Compliance Date:

Date of Request:

Not reported

Request Agency:

Former Citation:

Not reported

Not reported

Evaluation Date: 1996-06-14 00:00:00.0

Evaluation Responsible Agency: State Found Violation: No

Evaluation Type Description: COMPLIANCE EVALUATION INSPECTION ON-SITE Evaluation Responsible Person Identifier: LABJJ

Evaluation Responsible Sub-Organization:

Actual Return to Compliance Date:

Scheduled Compliance Date:

Date of Request:

Not reported

Not reported

Not reported

Not reported

Not reported

Date of Request:

Date Response Received:

Request Agency:

Former Citation:

Not reported

Not reported

Not reported

Not reported

Evaluation Date: 1992-07-16 00:00:00.0

Evaluation Responsible Agency: State Found Violation: Yes

Evaluation Type Description: COMPLIANCE EVALUATION INSPECTION ON-SITE

Evaluation Responsible Person Identifier: LAMGB Evaluation Responsible Sub-Organization: NW

Actual Return to Compliance Date: 1992-09-15 00:00:00.0 Scheduled Compliance Date: 1992-09-16 00:00:00.0

Date of Request:

Date Response Received:

Request Agency:

Former Citation:

Not reported

Not reported

Not reported

Not reported

Evaluation Date: 2000-05-17 00:00:00.0

Evaluation Responsible Agency: State Found Violation: Yes

Evaluation Type Description: COMPLIANCE EVALUATION INSPECTION ON-SITE

Evaluation Responsible Person Identifier: LAABD Evaluation Responsible Sub-Organization: NW

Actual Return to Compliance Date: 2000-05-17 00:00:00.0

Scheduled Compliance Date:

Date of Request:

Not reported

Date Response Received:

Request Agency:

Not reported

Not reported

Not reported

Not reported

Not reported

Not reported

Evaluation Date: 2001-11-05 00:00:00.0

Evaluation Responsible Agency: State Found Violation: Yes

Evaluation Type Description: FOCUSED COMPLIANCE INSPECTION

Evaluation Responsible Person Identifier: LAAED Evaluation Responsible Sub-Organization: HQ

Actual Return to Compliance Date: 2002-11-26 00:00:00.0 Scheduled Compliance Date: 2002-07-04 00:00:00.0

Date of Request:

Date Response Received:

Request Agency:

Former Citation:

Not reported

Not reported

Not reported

Not reported

Distance Elevation Site

Site Database(s) EPA ID Number

SUPERIOR TIE AND TIMBER (Continued)

1015734289

EDR ID Number

Evaluation Date: 2009-08-18 00:00:00.0

Evaluation Responsible Agency: State Found Violation: Yes

Evaluation Type Description: COMPLIANCE EVALUATION INSPECTION ON-SITE

Evaluation Responsible Person Identifier: LAJAS Evaluation Responsible Sub-Organization: NW

Actual Return to Compliance Date: 2009-09-22 00:00:00.0

Scheduled Compliance Date:

Date of Request:

Date Response Received:

Request Agency:

Former Citation:

Not reported

Not reported

Not reported

Not reported

Evaluation Date: 2005-02-09 00:00:00.0

Evaluation Responsible Agency: State Found Violation: No

Evaluation Type Description: COMPLIANCE EVALUATION INSPECTION ON-SITE

Evaluation Responsible Person Identifier: LABJJ Evaluation Responsible Sub-Organization: NW

Actual Return to Compliance Date:

Scheduled Compliance Date:

Not reported
Date of Request:

Not reported
Not reported
Not reported
Request Agency:

Former Citation:

Not reported
Not reported
Not reported
Not reported

Evaluation Date: 2000-05-17 00:00:00.0

Evaluation Responsible Agency: State Found Violation: Yes

Evaluation Type Description: COMPLIANCE EVALUATION INSPECTION ON-SITE

Evaluation Responsible Person Identifier: LAABD Evaluation Responsible Sub-Organization: NW

Actual Return to Compliance Date: 2000-05-17 00:00:00.0

Scheduled Compliance Date:

Date of Request:

Not reported

Evaluation Date: 2012-06-28 00:00:00.0

Evaluation Responsible Agency: State Found Violation: No

Evaluation Type Description: COMPLIANCE EVALUATION INSPECTION ON-SITE

Evaluation Responsible Person Identifier: LAKOB Evaluation Responsible Sub-Organization: NW

Actual Return to Compliance Date:

Scheduled Compliance Date:

Not reported

Date of Request:

Not reported

Request Agency:

Not reported

Not reported

Not reported

MAP FINDINGS Map ID

Direction Distance

EDR ID Number Elevation Site Database(s) **EPA ID Number**

SUPERIOR TIE AND TIMBER (Continued)

1015734289

RCRA-LQG:

Operator Type:

Date Form Received by Agency: 2020-02-11 00:00:00.0

SUPERIOR TIE AND TIMBER Handler Name:

Handler Address: 14800 HIGHWAY 1 Handler City, State, Zip: **VIVIAN, LA 71082** LAD980622054 EPA ID:

Contact Name: MICHAEL J KONNOVITCH

Contact Address: HIGHWAY 1 Contact City, State, Zip: **VIVIAN, LA 71082** Contact Telephone: 318-572-3060 Contact Fax: Not reported

Contact Email: MKONNOVITCH@TISHAZMAT.COM

VICE PRESIDENT Contact Title:

EPA Region: 06 Land Type: Private

Federal Waste Generator Description: Large Quantity Generator

Non-Notifier: Not reported Biennial Report Cycle: 2019 Accessibility: Not reported Active Site Indicator: Handler Activities State District Owner: Not reported State District: Not reported Mailing Address: HIGHWAY 1 Mailing City, State, Zip: **VIVIAN, LA 71082**

Owner Name: KANSAS CITY SOUTHERN RAILWAY

Private

Owner Type: Private

Operator Name: SUPERIOR TIE AND TIMBER

Short-Term Generator Activity: No Importer Activity: No Mixed Waste Generator: Nο Transporter Activity: No Transfer Facility Activity: No Recycler Activity with Storage: No Small Quantity On-Site Burner Exemption: No Smelting Melting and Refining Furnace Exemption: Nο **Underground Injection Control:** No Off-Site Waste Receipt: No Universal Waste Indicator: No Universal Waste Destination Facility: No Federal Universal Waste: No

Active Site Fed-Reg Treatment Storage and Disposal Facility: Not reported Active Site Converter Treatment storage and Disposal Facility: Not reported Active Site State-Reg Treatment Storage and Disposal Facility: Not reported

Active Site State-Reg Handler:

Federal Facility Indicator: Not reported

Hazardous Secondary Material Indicator: Not reported Sub-Part K Indicator:

Commercial TSD Indicator: No

Treatment Storage and Disposal Type: Land Disposal 2018 GPRA Permit Baseline: Not on the Baseline 2018 GPRA Renewals Baseline: Not on the Baseline Permit Renewals Workload Universe: Not reported Permit Workload Universe: Not reported Permit Progress Universe: Land Disposal Post-Closure Workload Universe: Not reported Closure Workload Universe: Not reported

Distance Elevation Site

Site Database(s) EPA ID Number

SUPERIOR TIE AND TIMBER (Continued)

1015734289

EDR ID Number

202 GPRA Corrective Action Baseline: No Corrective Action Workload Universe: No Subject to Corrective Action Universe: Yes Non-TSDFs Where RCRA CA has Been Imposed Universe: No TSDFs Potentially Subject to CA Under 3004 (u)/(v) Universe: No TSDFs Only Subject to CA under Discretionary Auth Universe: Yes Corrective Action Priority Ranking: Medium **Environmental Control Indicator:** Nο Institutional Control Indicator: No Human Exposure Controls Indicator: N/A Groundwater Controls Indicator: N/A

Operating TSDF Universe:

Full Enforcement Universe:

Not reported
Not reported

Significant Non-Complier Universe:

Unaddressed Significant Non-Complier Universe:

No Addressed Significant Non-Complier Universe:

No Significant Non-Complier With a Compliance Schedule Universe:

No

Financial Assurance Required: Not reported

Handler Date of Last Change: 2020-11-30 09:30:54.0

Recognized Trader-Importer:

Recognized Trader-Exporter:

No
Importer of Spent Lead Acid Batteries:

No
Exporter of Spent Lead Acid Batteries:

No
Recycler Activity Without Storage:

No
Manifest Broker:

No
Sub-Part P Indicator:

No

Biennial: List of Years

Year: 2019

Click Here for Biennial Reporting System Data: Year: 2017

Click Here for Biennial Reporting System Data: Year: 2015

Click Here for Biennial Reporting System Data: Year: 2013

Click Here for Biennial Reporting System Data:
Year: 2011

Click Here for Biennial Reporting System Data: Year: 2009

Click Here for Biennial Reporting System Data: Year: 2007

Click Here for Biennial Reporting System Data: Year: 2005

Click Here for Biennial Reporting System Data: Year: 2003

Click Here for Biennial Reporting System Data: Year: 2001

MAP FINDINGS Map ID Direction

Distance Elevation

Site Database(s) **EPA ID Number**

SUPERIOR TIE AND TIMBER (Continued)

1015734289

EDR ID Number

Click Here for Biennial Reporting System Data:

Hazardous Waste Summary:

Waste Code: D001

IGNITABLE WASTE Waste Description:

Waste Code:

Waste Description: WASTEWATERS, PROCESS RESIDUALS, PRESERVATIVE DRIPPAGE, AND SPENT

> FORMULATIONS FROM WOOD PRESERVING PROCESSES GENERATED AT PLANTS THAT USE CREOSOTE FORMULATIONS. THIS LISTING DOES NOT INCLUDE K001 BOTTOM SEDIMENT SLUDGE FROM THE TREATMENT OF WASTEWATER FROM WOOD PRESERVING

PROCESSES THAT USE CREOSOTE AND/OR PENTACHLOROPHENOL.

Waste Code: K001

BOTTOM SEDIMENT SLUDGE FROM THE TREATMENT OF WASTEWATERS FROM WOOD Waste Description:

PRESERVING PROCESSES THAT USE CREOSOTE AND/OR PENTACHLOROPHENOL.

Waste Code: U051 **CREOSOTE** Waste Description:

Handler - Owner Operator:

Owner/Operator Indicator:

TRANS-SERVE SUP. TIE & TIMBER Owner/Operator Name:

Legal Status: Private Date Became Current: Not reported Date Ended Current: Not reported P O BOX 847 Owner/Operator Address:

UNKNOWN, LA 00000-0000 Owner/Operator City, State, Zip:

Owner/Operator Telephone: 318-375-4956 Owner/Operator Telephone Ext: Not reported Owner/Operator Fax: Not reported Owner/Operator Email: Not reported

Owner/Operator Indicator: Operator Owner/Operator Name: TRANS-SERVE

Legal Status: Private

Date Became Current: 1979-01-01 00:00:00. Date Ended Current: Not reported Owner/Operator Address: 14800 HIGHWAY 1 Owner/Operator City, State, Zip: **VIVIAN, LA 71082** Owner/Operator Telephone: 318-572-3060 Owner/Operator Telephone Ext: Not reported Owner/Operator Fax: Not reported Owner/Operator Email: Not reported

Owner/Operator Indicator: Owner

Owner/Operator Name: KANSAS CITY SOUTHERN RAILWAY

Legal Status: Private

Date Became Current: 1979-01-01 00:00:00.

Date Ended Current: Not reported

427 WEST 12TH STREET Owner/Operator Address: Owner/Operator City, State, Zip: KANSAS CITY, MO 64105

Owner/Operator Telephone: 816-983-1343 Owner/Operator Telephone Ext: Not reported Owner/Operator Fax: Not reported

Distance Elevation

Site Database(s) EPA ID Number

SUPERIOR TIE AND TIMBER (Continued)

1015734289

EDR ID Number

Owner/Operator Email: Not reported

Owner/Operator Indicator: Operator

Owner/Operator Name: KANSAS CITY SOUTHERN INDUSTRIES

Legal Status: Private

Date Became Current: 1979-01-01 00:00:00.

Date Ended Current:

Owner/Operator Address:

Not reported
Owner/Operator City, State, Zip:

Owner/Operator Telephone:

Owner/Operator Telephone Ext:

Owner/Operator Fax:

Owner/Operator Fax:

Not reported
Owner/Operator Email:

Not reported
Not reported

Owner/Operator Indicator: Owner

Owner/Operator Name: TRANS-SERVE INC

Legal Status: Private

Date Became Current: 1979-01-01 00:00:00.

Date Ended Current: Not reported
Owner/Operator Address: P.O. BOX 219335

Owner/Operator City, State, Zip: KANSAS CITY, MO 64121-9335

Owner/Operator Telephone:

Owner/Operator Telephone Ext:

Owner/Operator Fax:

Owner/Operator Email:

Not reported

Not reported

Not reported

Owner/Operator Indicator: Operator

Owner/Operator Name: KANSAS CITY SOUTHERN

Legal Status: Private

Date Became Current: 1979-01-01 00:00:00.

Date Ended Current: Not reported
Owner/Operator Address: P.O. BOX 219335
Owner/Operator City, State, Zip: KANSAS CITY, MO 64121

Owner/Operator Telephone:

Owner/Operator Telephone Ext:

Owner/Operator Fax:

Owner/Operator Email:

Not reported

Not reported

Not reported

Owner/Operator Indicator: Operator

Owner/Operator Name: SUPERIOR TIE AND TIMBER

Legal Status: Private

Date Became Current: 1979-01-01 00:00:00.

Date Ended Current:

Owner/Operator Address:

Owner/Operator City,State,Zip:
Owner/Operator Telephone:

Owner/Operator Telephone Ext:
Owner/Operator Telephone Ext:

Owner/Operator Fax:
Owner/Operator Fax:
Owner/Operator Email:

Not reported
Not reported

Owner/Operator Indicator: Owner

Owner/Operator Name: TRANS-SERVE

Legal Status: Private

Date Became Current: 1979-01-01 00:00:00.

Date Ended Current: Not reported
Owner/Operator Address: P.O. BOX 219335
Owner/Operator City, State, Zip: KANSAS CITY, MO 64121

Direction Distance Elevation

tance EDR ID Number vation Site Database(s) EPA ID Number

SUPERIOR TIE AND TIMBER (Continued)

1015734289

Owner/Operator Telephone:

Owner/Operator Telephone Ext:

Owner/Operator Fax:

Owner/Operator Email:

Not reported

Not reported

Not reported

Owner/Operator Indicator: Operator

Owner/Operator Name: SUPERIOR TIE AND TIMBER

Legal Status: Private

Date Became Current: 1979-01-01 00:00:00.

Date Ended Current: Not reported
Owner/Operator Address: HIGHWAY 1
Owner/Operator City, State, Zip: VIVIAN, LA 71082
Owner/Operator Telephone: 318-375-4956
Owner/Operator Telephone Ext: Not reported

Owner/Operator Fax: Not reported

Owner/Operator Email: MJKONNOVITCH@TISHAZMAT.COM

Owner/Operator Indicator: Operator

Owner/Operator Name: SUPERIOR TIE AND TIMBER

Legal Status: Private

Date Became Current: 1979-01-01 00:00:00. Date Ended Current: Not reported Owner/Operator Address: 14800 HIGHWAY 1 Owner/Operator City, State, Zip: **VIVIAN, LA 71082** Owner/Operator Telephone: 318-375-4956 Owner/Operator Telephone Ext: Not reported Owner/Operator Fax: Not reported Owner/Operator Email: Not reported

Owner/Operator Indicator: Owner

Owner/Operator Name: KANSAS CITY SOUTHERN INDUSTRIES

Legal Status: Private

Date Became Current: 1979-01-01 00:00:00.

Date Ended Current:

Owner/Operator Address:

Owner/Operator City,State,Zip:

Owner/Operator Telephone:

Owner/Operator Telephone Ext:

Owner/Operator Telephone Ext:

Owner/Operator Fax:

Owner/Operator Fax:

Owner/Operator Email:

Not reported

Not reported

Owner/Operator Indicator: Operator

Owner/Operator Name: KANSAS CITY SOUTHERN INDUSTRIES

Legal Status: Private

Date Became Current: 1979-01-01 00:00:00.

Date Ended Current:

Owner/Operator Address:

Not reported
Owner/Operator City, State, Zip:

Owner/Operator Telephone:

Owner/Operator Telephone Ext:

Owner/Operator Fax:

Owner/Operator Fax:

Not reported
Owner/Operator Email:

Not reported
Not reported
Not reported

Owner/Operator Indicator: Owner

Owner/Operator Name: TRANS-SERVE

Legal Status: Private

Date Became Current: 1979-01-01 00:00:00.

Distance Elevation

tion Site Database(s) EPA ID Number

SUPERIOR TIE AND TIMBER (Continued)

1015734289

EDR ID Number

Date Ended Current:

Owner/Operator Address:

Owner/Operator City,State,Zip:

Not reported

P.O. BOX 219335

KANSAS CITY, MO 64121

Owner/Operator Telephone:

Owner/Operator Telephone Ext:

Owner/Operator Fax:

Owner/Operator Email:

Not reported

Not reported

Not reported

Owner/Operator Indicator: Owner

Owner/Operator Name: TRANS-SERVE INC.

Legal Status: Private

Date Became Current: 1979-01-01 00:00:00.

Date Ended Current: Not reported

Owner/Operator Address: PO BOX219335

Owner/Operator City, State, Zip: KANSAS CITY, MO 64121-9335

Owner/Operator Telephone:

Owner/Operator Telephone Ext:

Owner/Operator Fax:

Owner/Operator Email:

Not reported

Not reported

Not reported

Owner/Operator Indicator: Owner

Owner/Operator Name: MICHAEL J KONNOVITCH

Legal Status: Private

Date Became Current: 1979-01-01 00:00:00.

Date Ended Current: Not reported
Owner/Operator Address: 14800 HIGHWAY 1
Owner/Operator City, State, Zip: VIVIAN, LA 71082

Owner/Operator Telephone: 318-572-3060
Owner/Operator Telephone Ext: Not reported
Owner/Operator Fax: Not reported

Owner/Operator Email: MKONNOVITCH@TISHAZMAT.COM

Owner/Operator Indicator: Owner

Owner/Operator Name: TRANS-SERVE INC

Legal Status: Private

Date Became Current: 1979-01-01 00:00:00.

Date Ended Current: Not reported

Owner/Operator Address: P.O. BOX 219335

Owner/Operator City, State, Zip: KANSAS CITY, MO 64121-9335

Owner/Operator Telephone:

Owner/Operator Telephone Ext:

Owner/Operator Fax:

Owner/Operator Fax:

Owner/Operator Email:

Not reported

Not reported

Not reported

Owner/Operator Indicator: Operator

Owner/Operator Name: TRANS-SERVE INC.

Legal Status: Private

Date Became Current: 1979-01-01 00:00:00.

Date Ended Current:

Owner/Operator Address:

Owner/Operator City, State, Zip:

Owner/Operator Telephone:

Owner/Operator Telephone Ext:

Owner/Operator Telephone Ext:

Owner/Operator Fax:

Owner/Operator Fax:

Owner/Operator Email:

Not reported

Not reported

Owner/Operator Indicator: Operator

Distance Elevation

Site Database(s) EPA ID Number

SUPERIOR TIE AND TIMBER (Continued)

1015734289

EDR ID Number

Owner/Operator Name: TRANS-SERVE

Legal Status: Private

Date Became Current: 1979-01-01 00:00:00.

Date Ended Current:

Owner/Operator Address:

Owner/Operator City,State,Zip:

Owner/Operator Telephone:

Owner/Operator Telephone Ext:

Owner/Operator Fax:

Owner/Operator Fax:

Owner/Operator Email:

Not reported

Not reported

Owner/Operator Indicator: Owner

Owner/Operator Name: KANSAS CITY SOUTHERN RAILWAY

Legal Status: Private

Date Became Current: 1979-01-01 00:00:00.

Date Ended Current: Not reported

Owner/Operator Address: 427 WEST 12TH STREET Owner/Operator City, State, Zip: KANSAS CITY, MO 64105

Owner/Operator Telephone: 816-983-1343
Owner/Operator Telephone Ext: Not reported
Owner/Operator Fax: Not reported
Owner/Operator Email: Not reported

Owner/Operator Indicator: Owner

Owner/Operator Name: KANSAS CITY SOUTHERN RAILWAY

Legal Status: Private

Date Became Current: 1979-01-01 00:00:00.

Date Ended Current: Not reported

Owner/Operator Address: 14800 HIGHWAY 1

Owner/Operator City, State, Zip: VIVIAN, LA 71082

Owner/Operator Telephone: 816-983-1343

Owner/Operator Telephone Ext: Not reported

Owner/Operator Telephone Ext:

Owner/Operator Fax:

Not reported

Not reported

Not reported

Not reported

Owner/Operator Indicator: Owner

Owner/Operator Name: KANSAS CITY SOUTHERN RAILWAY

Legal Status: Private

Date Became Current: 1979-01-01 00:00:00. Date Ended Current: Not reported Owner/Operator Address: 14800 HIGHWAY 1 Owner/Operator City, State, Zip: **VIVIAN, LA 71082** Owner/Operator Telephone: 816-983-1343 Owner/Operator Telephone Ext: Not reported Owner/Operator Fax: Not reported Owner/Operator Email: Not reported

Owner/Operator Indicator: Operator

Owner/Operator Name: KANSAS CITY SOUTHERN

Legal Status: Private

Date Became Current: 1979-01-01 00:00:00.

Date Ended Current: Not reported
Owner/Operator Address: P.O. BOX 219335
Owner/Operator City, State, Zip: KANSAS CITY, MO 64121

Owner/Operator Telephone:
Owner/Operator Telephone Ext:
Owner/Operator Telephone Ext:
Owner/Operator Fax:
Not reported
Not reported

MAP FINDINGS Map ID Direction

Distance

EDR ID Number Elevation Site Database(s) **EPA ID Number**

SUPERIOR TIE AND TIMBER (Continued)

1015734289

Owner/Operator Email: Not reported

Owner/Operator Indicator: Operator

Owner/Operator Name: KANSAS CITY SOUTHERN INDUSTRIES

Legal Status:

Date Became Current: 1979-01-01 00:00:00.

Date Ended Current: Not reported Owner/Operator Address: Not reported Owner/Operator City, State, Zip: Not reported Owner/Operator Telephone: Not reported Owner/Operator Telephone Ext: Not reported Owner/Operator Fax: Not reported Owner/Operator Email: Not reported

Owner/Operator Indicator: Owner

Owner/Operator Name: TRANS SERVE INC

Legal Status: Private Date Became Current: Not reported Date Ended Current: Not reported Owner/Operator Address: 114 W 11TH ST

Owner/Operator City, State, Zip: KANSAS CITY, MO 64105-1804

Owner/Operator Telephone: 816-983-1303 Owner/Operator Telephone Ext: Not reported Owner/Operator Fax: Not reported Owner/Operator Email: Not reported

Owner/Operator Indicator: Owner

Owner/Operator Name: KANSAS CITY SOUTHERN RAILWAY

Legal Status: Private

Date Became Current: 1979-01-01 00:00:00. Date Ended Current: Not reported Owner/Operator Address: P.O. BOX 219335 Owner/Operator City, State, Zip: KANSAS CITY, LA 64121

Owner/Operator Telephone: 816-983-1343 Owner/Operator Telephone Ext: Not reported Owner/Operator Fax: Not reported Owner/Operator Email: Not reported

Owner/Operator Indicator: Operator

Owner/Operator Name: SUPERIOR TIE AND TIMBER

Legal Status: Private

Date Became Current: 1979-01-01 00:00:00.

Date Ended Current: Not reported Not reported Owner/Operator Address: Owner/Operator City, State, Zip: Not reported Owner/Operator Telephone: Not reported Owner/Operator Telephone Ext: Not reported Owner/Operator Fax: Not reported Owner/Operator Email: Not reported

Historic Generators:

Receive Date: 1980-11-19 00:00:00.0

SUPERIOR TIE & TIMBER CO Handler Name:

Federal Waste Generator Description: Not a generator, verified

State District Owner: Large Quantity Handler of Universal Waste: No Recognized Trader Importer: No

Distance
Elevation Site

on Site Database(s) EPA ID Number

SUPERIOR TIE AND TIMBER (Continued)

1015734289

EDR ID Number

Recognized Trader Exporter:

No
Spent Lead Acid Battery Importer:

No
Spent Lead Acid Battery Exporter:

No
Current Record:

No

Non Storage Recycler Activity: Not reported Electronic Manifest Broker: Not reported

Receive Date: 2010-01-27 00:00:00.0

Handler Name: SUPERIOR TIE AND TIMBER

Federal Waste Generator Description: Large Quantity Generator

State District Owner: Not reported

Large Quantity Handler of Universal Waste: No Recognized Trader Importer: No Recognized Trader Exporter: No Spent Lead Acid Battery Importer: No Spent Lead Acid Battery Exporter: No Current Record: No

Non Storage Recycler Activity: Not reported Electronic Manifest Broker: Not reported

Receive Date: 2012-04-17 00:00:00.0

Handler Name: SUPERIOR TIE AND TIMBER

Federal Waste Generator Description: Large Quantity Generator

State District Owner: Not reported

Large Quantity Handler of Universal Waste: No Recognized Trader Importer: No Recognized Trader Exporter: No Spent Lead Acid Battery Importer: No Spent Lead Acid Battery Exporter: No Current Record: No

Non Storage Recycler Activity: Not reported Electronic Manifest Broker: Not reported

Receive Date: 2014-02-10 00:00:00.0

Handler Name: SUPERIOR TIE AND TIMBER

Federal Waste Generator Description: Large Quantity Generator

State District Owner: Not reported

Large Quantity Handler of Universal Waste: No Recognized Trader Importer: No Recognized Trader Exporter: No Spent Lead Acid Battery Importer: No Spent Lead Acid Battery Exporter: No Current Record: No

Non Storage Recycler Activity: Not reported Electronic Manifest Broker: Not reported

Receive Date: 2016-02-03 00:00:00.0

Handler Name: SUPERIOR TIE AND TIMBER

Federal Waste Generator Description: Large Quantity Generator

State District Owner: Not reported

Large Quantity Handler of Universal Waste:

Recognized Trader Importer:

No
Recognized Trader Exporter:

No
Spent Lead Acid Battery Importer:

No
Spent Lead Acid Battery Exporter:

No
Current Record:

No

Non Storage Recycler Activity: Not reported

Direction Distance

Elevation Site Database(s) EPA ID Number

SUPERIOR TIE AND TIMBER (Continued)

1015734289

EDR ID Number

Electronic Manifest Broker: Not reported

Receive Date: 2018-01-10 00:00:00.0

Handler Name: SUPERIOR TIE AND TIMBER

Federal Waste Generator Description: Large Quantity Generator

State District Owner: Not reported

Large Quantity Handler of Universal Waste: No Recognized Trader Importer: No Recognized Trader Exporter: No Spent Lead Acid Battery Importer: No Spent Lead Acid Battery Exporter: No Current Record: No Non Storage Recycler Activity: No Electronic Manifest Broker: No

Receive Date: 2020-02-11 00:00:00.0

Handler Name: SUPERIOR TIE AND TIMBER

Federal Waste Generator Description: Large Quantity Generator

State District Owner: Not reported

Large Quantity Handler of Universal Waste: No Recognized Trader Importer: No Recognized Trader Exporter: No Spent Lead Acid Battery Importer: No Spent Lead Acid Battery Exporter: No Current Record: Yes Non Storage Recycler Activity: No Electronic Manifest Broker: Nο

Receive Date: 2000-06-06 00:00:00.0

Handler Name: SUPERIOR TIE & TIMBER CO

Federal Waste Generator Description: Large Quantity Generator

State District Owner:

LA
Large Quantity Handler of Universal Waste:

No
Recognized Trader Importer:

No
Recognized Trader Exporter:

No
Spent Lead Acid Battery Importer:

No
Spent Lead Acid Battery Exporter:

No
Current Record:

No

Non Storage Recycler Activity: Not reported Electronic Manifest Broker: Not reported

Receive Date: 2002-03-05 00:00:00.0

Handler Name: SUPERIOR TIE & TIMBER CO

Federal Waste Generator Description: Large Quantity Generator

Non Storage Recycler Activity:

Electronic Manifest Broker:

Not reported

Not reported

Receive Date: 2008-02-22 00:00:00.0

Handler Name: SUPERIOR TIE & TIMBER

Federal Waste Generator Description: Large Quantity Generator

Direction Distance

Elevation Site Database(s) EPA ID Number

SUPERIOR TIE AND TIMBER (Continued)

1015734289

EDR ID Number

State District Owner:

LA

Large Quantity Handler of Universal Waste:

No

Recognized Trader Importer:

No

Recognized Trader Exporter:

No

Spent Lead Acid Battery Importer:

No

Spent Lead Acid Battery Exporter:

No

Current Record:

No

Non Storage Recycler Activity: Not reported Electronic Manifest Broker: Not reported

Receive Date: 2010-01-25 00:00:00.0

Handler Name: SUPERIOR TIE AND TIMBER

Federal Waste Generator Description: Large Quantity Generator

State District Owner:

LA

Large Quantity Handler of Universal Waste:

No

Recognized Trader Importer:

No

Recognized Trader Exporter:

No

Spent Lead Acid Battery Importer:

No

Spent Lead Acid Battery Exporter:

No

Current Record:

No

Non Storage Recycler Activity: Not reported Electronic Manifest Broker: Not reported

Receive Date: 1990-03-01 00:00:00.0

Handler Name: SUPERIOR TIE & TIMBER COMPANY

Federal Waste Generator Description: Large Quantity Generator

State District Owner: Not reported

Large Quantity Handler of Universal Waste:

Recognized Trader Importer:

No
Recognized Trader Exporter:

No
Spent Lead Acid Battery Importer:

No
Spent Lead Acid Battery Exporter:

No
Current Record:

No

Non Storage Recycler Activity: Not reported Electronic Manifest Broker: Not reported

Receive Date: 1992-02-24 00:00:00.0

Handler Name: SUPERIOR TIE AND TIMBER COMPANY

Federal Waste Generator Description: Large Quantity Generator

State District Owner: Not reported

Large Quantity Handler of Universal Waste:

Recognized Trader Importer:

No
Recognized Trader Exporter:

No
Spent Lead Acid Battery Importer:

No
Spent Lead Acid Battery Exporter:

No
Current Record:

No

Non Storage Recycler Activity: Not reported Electronic Manifest Broker: Not reported

Receive Date: 1994-02-17 00:00:00.0

Handler Name: SUPERIOR TIE & TIMBER CO

Federal Waste Generator Description: Large Quantity Generator

State District Owner: Not reported

Large Quantity Handler of Universal Waste: No Recognized Trader Importer: No Recognized Trader Exporter: No Spent Lead Acid Battery Importer: No

MAP FINDINGS Map ID

Direction Distance

EDR ID Number Elevation Site Database(s) **EPA ID Number**

SUPERIOR TIE AND TIMBER (Continued)

1015734289

Spent Lead Acid Battery Exporter: No Current Record: Nο

Non Storage Recycler Activity: Not reported Electronic Manifest Broker: Not reported

Receive Date: 1996-02-16 00:00:00.0

SUPERIOR TIE AND TIMBER COMPANY Handler Name:

Federal Waste Generator Description: Large Quantity Generator

State District Owner: Not reported

Large Quantity Handler of Universal Waste: No Recognized Trader Importer: No Recognized Trader Exporter: No Spent Lead Acid Battery Importer: No Spent Lead Acid Battery Exporter: No Current Record: No

Non Storage Recycler Activity: Not reported Electronic Manifest Broker: Not reported

Receive Date: 1998-01-28 00:00:00.0

SUPERIOR TIE &TIMBER COMPANY Handler Name:

Federal Waste Generator Description: Large Quantity Generator

State District Owner: Not reported

Large Quantity Handler of Universal Waste: No Recognized Trader Importer: No Recognized Trader Exporter: No Spent Lead Acid Battery Importer: Nο Spent Lead Acid Battery Exporter: Nο Current Record: No

Non Storage Recycler Activity: Not reported Electronic Manifest Broker: Not reported

Receive Date: 2000-02-29 00:00:00.0

Handler Name: SUPERIOR TIE AND TIMBER

Federal Waste Generator Description: Large Quantity Generator

Not reported State District Owner:

Large Quantity Handler of Universal Waste: No Recognized Trader Importer: No Recognized Trader Exporter: No Spent Lead Acid Battery Importer: No Spent Lead Acid Battery Exporter: No Current Record: No

Non Storage Recycler Activity: Not reported Electronic Manifest Broker: Not reported

2002-02-27 00:00:00.0 Receive Date:

SUPERIOR TIE & TIMBER Handler Name:

Federal Waste Generator Description: Large Quantity Generator

State District Owner: Not reported

Large Quantity Handler of Universal Waste: No Recognized Trader Importer: Nο Recognized Trader Exporter: No Spent Lead Acid Battery Importer: No Spent Lead Acid Battery Exporter: No Current Record: No

Non Storage Recycler Activity: Not reported Electronic Manifest Broker: Not reported

Direction Distance Elevation

on Site Database(s) EPA ID Number

SUPERIOR TIE AND TIMBER (Continued)

1015734289

EDR ID Number

Receive Date: 2004-02-27 00:00:00.0

Handler Name: SUPERIOR TIE & TIMBER

Federal Waste Generator Description: Large Quantity Generator

State District Owner: Not reported

Large Quantity Handler of Universal Waste: No Recognized Trader Importer: No Recognized Trader Exporter: No Spent Lead Acid Battery Importer: No Spent Lead Acid Battery Exporter: No Current Record: No

Non Storage Recycler Activity: Not reported Electronic Manifest Broker: Not reported

Receive Date: 2006-03-03 00:00:00.0

Handler Name: SUPERIOR TIE & TIMBER

Federal Waste Generator Description: Large Quantity Generator

State District Owner: Not reported

Large Quantity Handler of Universal Waste:

Recognized Trader Importer:

No
Recognized Trader Exporter:

No
Spent Lead Acid Battery Importer:

No
Spent Lead Acid Battery Exporter:

No
Current Record:

No

Non Storage Recycler Activity: Not reported Electronic Manifest Broker: Not reported

Receive Date: 2008-02-22 00:00:00.0

Handler Name: SUPERIOR TIE AND TIMBER

Federal Waste Generator Description: Large Quantity Generator

State District Owner: Not reported

Large Quantity Handler of Universal Waste: No Recognized Trader Importer: No Recognized Trader Exporter: No Spent Lead Acid Battery Importer: No Spent Lead Acid Battery Exporter: No Current Record: No

Non Storage Recycler Activity: Not reported Electronic Manifest Broker: Not reported

List of NAICS Codes and Descriptions:

NAICS Code: 321114

NAICS Description: WOOD PRESERVATION

Facility Has Received Notices of Violation:

Found Violation: Yes
Agency Which Determined Violation: State

Violation Short Description: Generators - Records/Reporting

Date Violation was Determined: 1992-07-16 00:00:00.0
Actual Return to Compliance Date: 1992-09-15 00:00:00.0

Return to Compliance Qualifier: Observed Violation Responsible Agency: State

Scheduled Compliance Date: 1992-09-16 00:00:00.0

Enforcement Identifier: 389

Date of Enforcement Action: 1992-08-12 00:00:00.0

Enforcement Responsible Agency: State
Enforcement Docket Number: Not reported

Distance Elevation Site

ite Database(s) EPA ID Number

SUPERIOR TIE AND TIMBER (Continued)

1015734289

EDR ID Number

Enforcement Attorney:	Not reported
Corrective Action Component:	No
Appeal Initiated Date:	Not reported
Appeal Resolution Date:	Not reported
Disposition Status Date:	Not reported
Disposition Status:	Not reported
Disposition Status Description:	Not reported

Consent/Final Order Sequence Number:Not reported

Consent/Final Order Respondent Name: Not reported Consent/Final Order Lead Agency: Not reported

Enforcement Type: WRITTEN INFORMAL
Enforcement Responsible Person: LAMGB
Enforcement Responsible Sub-Organization: NW

SEP Sequence Number: Not reported

SEP Expenditure Amount: Not reported SEP Scheduled Completion Date: Not reported SEP Actual Date: Not reported SEP Defaulted Date: Not reported SEP Type: Not reported SEP Type Description: Not reported Not reported Proposed Amount: Final Monetary Amount: Not reported Paid Amount: Not reported Final Count: Not reported Final Amount: Not reported

Found Violation: No

Agency Which Determined Violation: Not reported Violation Short Description: Not reported Date Violation was Determined: Not reported Actual Return to Compliance Date: Not reported Return to Compliance Qualifier: Not reported Violation Responsible Agency: Not reported Scheduled Compliance Date: Not reported Enforcement Identifier: Not reported Not reported Date of Enforcement Action: Enforcement Responsible Agency: Not reported **Enforcement Docket Number:** Not reported Enforcement Attorney: Not reported Corrective Action Component: Not reported Not reported Appeal Initiated Date: Appeal Resolution Date: Not reported Disposition Status Date: Not reported Disposition Status: Not reported Disposition Status Description: Not reported

Consent/Final Order Sequence Number:Not reported

Consent/Final Order Respondent Name: Not reported Consent/Final Order Lead Agency: Not reported

Enforcement Type: Not reported

Enforcement Responsible Person:

Enforcement Responsible Sub-Organization:

Not reported

Not reported

SEP Sequence Number: Not reported

SEP Expenditure Amount:

SEP Scheduled Completion Date:

SEP Actual Date:

SEP Defaulted Date:

SEP Type:

Not reported

Not reported

Not reported

Not reported

Not reported

Distance Elevation Site EDR ID Number

Database(s) EPA ID Number

SUPERIOR TIE AND TIMBER (Continued)

1015734289

SEP Type Description:

Proposed Amount:

Final Monetary Amount:

Paid Amount:

Not reported

Found Violation: No

Not reported Agency Which Determined Violation: Violation Short Description: Not reported Date Violation was Determined: Not reported Actual Return to Compliance Date: Not reported Return to Compliance Qualifier: Not reported Violation Responsible Agency: Not reported Scheduled Compliance Date: Not reported Enforcement Identifier: Not reported Not reported Date of Enforcement Action: Enforcement Responsible Agency: Not reported **Enforcement Docket Number:** Not reported **Enforcement Attorney:** Not reported Corrective Action Component: Not reported Appeal Initiated Date: Not reported Appeal Resolution Date: Not reported Disposition Status Date: Not reported Disposition Status: Not reported Disposition Status Description: Not reported

Consent/Final Order Sequence Number:Not reported

Consent/Final Order Respondent Name: Not reported Consent/Final Order Lead Agency: Not reported

Enforcement Type: Not reported

Enforcement Responsible Person: Not reported

Enforcement Responsible Sub-Organization: Not reported

SEP Sequence Number: Not reported

SEP Expenditure Amount: Not reported SEP Scheduled Completion Date: Not reported SEP Actual Date: Not reported SEP Defaulted Date: Not reported SEP Type: Not reported SEP Type Description: Not reported Proposed Amount: Not reported Final Monetary Amount: Not reported Paid Amount: Not reported Final Count: Not reported Final Amount: Not reported

Found Violation: No

Agency Which Determined Violation: Not reported Violation Short Description: Not reported Date Violation was Determined: Not reported Actual Return to Compliance Date: Not reported Return to Compliance Qualifier: Not reported Violation Responsible Agency: Not reported Scheduled Compliance Date: Not reported Enforcement Identifier: Not reported Date of Enforcement Action: Not reported Enforcement Responsible Agency: Not reported **Enforcement Docket Number:** Not reported

MAP FINDINGS Map ID Direction

Distance Elevation

Site Database(s) **EPA ID Number**

SUPERIOR TIE AND TIMBER (Continued)

1015734289

EDR ID Number

Enforcement Attorney: Not reported Not reported Corrective Action Component: Not reported Appeal Initiated Date: Appeal Resolution Date: Not reported Disposition Status Date: Not reported Not reported **Disposition Status:** Not reported Disposition Status Description:

Consent/Final Order Sequence Number:Not reported

Consent/Final Order Respondent Name: Not reported Consent/Final Order Lead Agency: Not reported

Enforcement Type: Not reported

Enforcement Responsible Person: Not reported Enforcement Responsible Sub-Organization: Not reported

SEP Sequence Number: Not reported

SEP Expenditure Amount: Not reported SEP Scheduled Completion Date: Not reported SEP Actual Date: Not reported SEP Defaulted Date: Not reported SEP Type: Not reported SEP Type Description: Not reported Proposed Amount: Not reported Final Monetary Amount: Not reported Not reported Paid Amount: Final Count: Not reported Final Amount: Not reported

Found Violation: Yes Agency Which Determined Violation: State

Violation Short Description: TSD IS-Ground-Water Monitoring

Date Violation was Determined: 1987-05-28 00:00:00.0 Actual Return to Compliance Date: 1995-06-28 00:00:00.0

Return to Compliance Qualifier: Observed Violation Responsible Agency: State Scheduled Compliance Date: Not reported Enforcement Identifier: 001

1987-09-09 00:00:00.0 Date of Enforcement Action:

Enforcement Responsible Agency: State **Enforcement Docket Number:** Not reported Enforcement Attorney: Not reported

Corrective Action Component: No

Not reported Appeal Initiated Date: Appeal Resolution Date: Not reported Disposition Status Date: Not reported Disposition Status: Not reported Disposition Status Description: Not reported

Consent/Final Order Sequence Number:Not reported

Consent/Final Order Respondent Name: Not reported Consent/Final Order Lead Agency: Not reported

Enforcement Type: FINAL 3008(A) COMPLIANCE ORDER

Enforcement Responsible Person: Not reported

Enforcement Responsible Sub-Organization: NW

SEP Sequence Number: Not reported

SEP Expenditure Amount: Not reported SEP Scheduled Completion Date: Not reported SEP Actual Date: Not reported SEP Defaulted Date: Not reported SEP Type: Not reported

Distance Elevation Site EDR ID Number

Database(s) EPA ID Number

SUPERIOR TIE AND TIMBER (Continued)

1015734289

SEP Type Description:

Proposed Amount:

Final Monetary Amount:

Paid Amount:

Final Count:

Final Amount:

Not reported
2000

8000

1

Final Count:

1

Final Amount:

0

Found Violation: Yes
Agency Which Determined Violation: State

Violation Short Description:Generators - Pre-transportDate Violation was Determined:2009-08-18 00:00:00.0Actual Return to Compliance Date:2009-09-22 00:00:00.0

Return to Compliance Qualifier:

Violation Responsible Agency:

Scheduled Compliance Date:

Documented

State

Not reported

Enforcement Identifier: 378

Date of Enforcement Action: 2009-09-03 00:00:00.0

Enforcement Responsible Agency: State
Enforcement Docket Number: Not reported
Enforcement Attorney: Not reported

Corrective Action Component: No

Appeal Initiated Date:

Appeal Resolution Date:

Disposition Status Date:

Disposition Status:

Not reported

Consent/Final Order Sequence Number:Not reported

Consent/Final Order Respondent Name: Not reported Consent/Final Order Lead Agency: Not reported

Enforcement Type: WRITTEN INFORMAL
Enforcement Responsible Person: LAJAS
Enforcement Responsible Sub-Organization: NW

SEP Sequence Number: Not reported

SEP Expenditure Amount: Not reported SEP Scheduled Completion Date: Not reported SEP Actual Date: Not reported SEP Defaulted Date: Not reported SEP Type: Not reported SEP Type Description: Not reported Proposed Amount: Not reported Final Monetary Amount: Not reported Paid Amount: Not reported Final Count: Not reported Final Amount: Not reported

Found Violation: Yes
Agency Which Determined Violation: State

Violation Short Description:Generators - GeneralDate Violation was Determined:1992-07-16 00:00:00.0Actual Return to Compliance Date:1992-09-15 00:00:00.0

Return to Compliance Qualifier: Observed Violation Responsible Agency: State

Scheduled Compliance Date: 1992-09-16 00:00:00.0

Enforcement Identifier: 389

Date of Enforcement Action: 1992-08-12 00:00:00.0

Enforcement Responsible Agency: State
Enforcement Docket Number: Not reported

MAP FINDINGS Map ID

Direction Distance

EDR ID Number Elevation Site Database(s) **EPA ID Number**

SUPERIOR TIE AND TIMBER (Continued)

1015734289

Enforcement Attorney: Not reported

Corrective Action Component: No

Appeal Initiated Date: Not reported Appeal Resolution Date: Not reported Disposition Status Date: Not reported **Disposition Status:** Not reported Disposition Status Description: Not reported

Consent/Final Order Sequence Number:Not reported

Consent/Final Order Respondent Name: Not reported Consent/Final Order Lead Agency: Not reported

WRITTEN INFORMAL **Enforcement Type:** Enforcement Responsible Person: **LAMGB** Enforcement Responsible Sub-Organization: NW

SEP Sequence Number: Not reported

SEP Expenditure Amount: Not reported SEP Scheduled Completion Date: Not reported SEP Actual Date: Not reported SEP Defaulted Date: Not reported SEP Type: Not reported SEP Type Description: Not reported Proposed Amount: Not reported Final Monetary Amount: Not reported Not reported Paid Amount: Final Count: Not reported Final Amount: Not reported

Found Violation: Yes Agency Which Determined Violation:

Violation Short Description: Generators - Records/Reporting Date Violation was Determined: 1992-07-16 00:00:00.0 Actual Return to Compliance Date: 1992-09-15 00:00:00.0

Return to Compliance Qualifier: Observed Violation Responsible Agency: State

Scheduled Compliance Date: 1992-09-16 00:00:00.0

Enforcement Identifier: 389

1992-08-12 00:00:00.0 Date of Enforcement Action:

Enforcement Responsible Agency: State **Enforcement Docket Number:** Not reported Enforcement Attorney: Not reported

Corrective Action Component: No

Not reported Appeal Initiated Date: Appeal Resolution Date: Not reported **Disposition Status Date:** Not reported Disposition Status: Not reported Disposition Status Description: Not reported

Consent/Final Order Sequence Number:Not reported

Consent/Final Order Respondent Name: Not reported Consent/Final Order Lead Agency: Not reported WRITTEN INFORMAL **Enforcement Type:** Enforcement Responsible Person: **LAMGB** Enforcement Responsible Sub-Organization: NW

SEP Sequence Number: Not reported

SEP Expenditure Amount: Not reported SEP Scheduled Completion Date: Not reported SEP Actual Date: Not reported SEP Defaulted Date: Not reported SEP Type: Not reported

Distance Elevation Site EDR ID Number

Database(s) EPA ID Number

SUPERIOR TIE AND TIMBER (Continued)

1015734289

SEP Type Description:

Proposed Amount:

Final Monetary Amount:

Paid Amount:

Not reported

Found Violation: No

Agency Which Determined Violation: Not reported Violation Short Description: Not reported Date Violation was Determined: Not reported Actual Return to Compliance Date: Not reported Return to Compliance Qualifier: Not reported Violation Responsible Agency: Not reported Scheduled Compliance Date: Not reported Enforcement Identifier: Not reported Not reported Date of Enforcement Action: Enforcement Responsible Agency: Not reported **Enforcement Docket Number:** Not reported **Enforcement Attorney:** Not reported Corrective Action Component: Not reported Appeal Initiated Date: Not reported Appeal Resolution Date: Not reported Disposition Status Date: Not reported Disposition Status: Not reported Disposition Status Description: Not reported

Consent/Final Order Sequence Number:Not reported

Consent/Final Order Respondent Name: Not reported Consent/Final Order Lead Agency: Not reported

Enforcement Type: Not reported

Enforcement Responsible Person: Not reported Enforcement Responsible Sub-Organization: Not reported

SEP Sequence Number: Not reported

SEP Expenditure Amount: Not reported SEP Scheduled Completion Date: Not reported SEP Actual Date: Not reported SEP Defaulted Date: Not reported SEP Type: Not reported SEP Type Description: Not reported Not reported Proposed Amount: Final Monetary Amount: Not reported Paid Amount: Not reported Final Count: Not reported Final Amount: Not reported

Found Violation: Yes
Agency Which Determined Violation: State

Violation Short Description: TSD IS-Ground-Water Monitoring

Date Violation was Determined: 1987-05-28 00:00:00.0 Actual Return to Compliance Date: 1995-06-28 00:00:00.0

Return to Compliance Qualifier:

Violation Responsible Agency:

Scheduled Compliance Date:

Enforcement Identifier:

Observed

State

Not reported

001

Date of Enforcement Action: 1987-09-09 00:00:00.0

Enforcement Responsible Agency: State
Enforcement Docket Number: Not reported

Distance Elevation

Site Database(s) EPA ID Number

SUPERIOR TIE AND TIMBER (Continued)

1015734289

EDR ID Number

Enforcement Attorney: Not reported Corrective Action Component: No

Appeal Initiated Date:

Appeal Resolution Date:

Disposition Status Date:

Disposition Status:

Not reported

Consent/Final Order Sequence Number:Not reported

Consent/Final Order Respondent Name: Not reported
Consent/Final Order Lead Agency: Not reported
Enforcement Type: FINAL 3008(A) COMPLIANCE ORDER

Enforcement Responsible Person: Not reported

Enforcement Responsible Sub-Organization: NW

SEP Sequence Number: Not reported

SEP Expenditure Amount: Not reported SEP Scheduled Completion Date: Not reported SEP Actual Date: Not reported SEP Defaulted Date: Not reported SEP Type: Not reported SEP Type Description: Not reported 2000 Proposed Amount: Final Monetary Amount: 8000 Paid Amount:

Paid Amount: 80
Final Count: 1
Final Amount: 0

Found Violation:

Agency Which Determined Violation:

No
Not reported

Violation Short Description: Not reported Date Violation was Determined: Not reported Actual Return to Compliance Date: Not reported Return to Compliance Qualifier: Not reported Violation Responsible Agency: Not reported Scheduled Compliance Date: Not reported Enforcement Identifier: Not reported Not reported Date of Enforcement Action: Enforcement Responsible Agency: Not reported **Enforcement Docket Number:** Not reported Enforcement Attorney: Not reported Corrective Action Component: Not reported Not reported Appeal Initiated Date: Appeal Resolution Date: Not reported Disposition Status Date: Not reported Disposition Status: Not reported Disposition Status Description: Not reported

Consent/Final Order Sequence Number:Not reported

Consent/Final Order Respondent Name: Not reported Consent/Final Order Lead Agency: Not reported

Enforcement Type: Not reported

Enforcement Responsible Person:

Not reported
Enforcement Responsible Sub-Organization:

Not reported

SEP Sequence Number: Not reported

SEP Expenditure Amount:
SEP Scheduled Completion Date:
SEP Actual Date:
SEP Defaulted Date:
SEP Type:
Not reported
Not reported
Not reported
Not reported
Not reported
Not reported

Distance Elevation Site EDR ID Number

Database(s) EPA ID Number

SUPERIOR TIE AND TIMBER (Continued)

1015734289

SEP Type Description:

Proposed Amount:

Not reported
Final Monetary Amount:

Paid Amount:

Not reported
Not reported
Not reported
Not reported
Final Count:

Not reported
Not reported
Not reported
Not reported
Not reported

Found Violation: No

Agency Which Determined Violation: Not reported Violation Short Description: Not reported Date Violation was Determined: Not reported Actual Return to Compliance Date: Not reported Return to Compliance Qualifier: Not reported Violation Responsible Agency: Not reported Scheduled Compliance Date: Not reported Enforcement Identifier: Not reported Not reported Date of Enforcement Action: Enforcement Responsible Agency: Not reported **Enforcement Docket Number:** Not reported **Enforcement Attorney:** Not reported Corrective Action Component: Not reported Appeal Initiated Date: Not reported Appeal Resolution Date: Not reported Disposition Status Date: Not reported Disposition Status: Not reported Disposition Status Description: Not reported

Consent/Final Order Sequence Number:Not reported

Consent/Final Order Respondent Name: Not reported Consent/Final Order Lead Agency: Not reported

Enforcement Type: Not reported

Enforcement Responsible Person:

Enforcement Responsible Sub-Organization:

Not reported

Not reported

SEP Sequence Number: Not reported

SEP Expenditure Amount: Not reported SEP Scheduled Completion Date: Not reported SEP Actual Date: Not reported SEP Defaulted Date: Not reported SEP Type: Not reported SEP Type Description: Not reported Proposed Amount: Not reported Final Monetary Amount: Not reported Paid Amount: Not reported Final Count: Not reported Final Amount: Not reported

Found Violation: Yes
Agency Which Determined Violation: State

Violation Short Description: TSD IS-Ground-Water Monitoring

Date Violation was Determined: 1987-05-28 00:00:00.0 Actual Return to Compliance Date: 1995-06-28 00:00:00.0

Return to Compliance Qualifier:

Violation Responsible Agency:

Scheduled Compliance Date:

Enforcement Identifier:

Observed

State

Not reported

001

Date of Enforcement Action: 1987-09-09 00:00:00.0

Enforcement Responsible Agency: State
Enforcement Docket Number: Not reported

Distance Elevation

n Site Database(s) EPA ID Number

Not reported

SUPERIOR TIE AND TIMBER (Continued)

Disposition Status Description:

1015734289

EDR ID Number

Enforcement Attorney: Not reported Corrective Action Component: No

Appeal Initiated Date:

Appeal Resolution Date:

Disposition Status Date:

Not reported

Consent/Final Order Sequence Number:Not reported

Consent/Final Order Respondent Name: Not reported
Consent/Final Order Lead Agency: Not reported
Enforcement Type: FINAL 3008(A) COMPLIANCE ORDER

Enforcement Responsible Person: Not reported

Enforcement Responsible Sub-Organization: NW

SEP Sequence Number: Not reported

SEP Expenditure Amount: Not reported SEP Scheduled Completion Date: Not reported SEP Actual Date: Not reported SEP Defaulted Date: Not reported SEP Type: Not reported SEP Type Description: Not reported 2000 Proposed Amount: Final Monetary Amount: 8000 Paid Amount: Final Count: Final Amount: 0

Found Violation: No

Agency Which Determined Violation: Not reported Violation Short Description: Not reported Date Violation was Determined: Not reported Actual Return to Compliance Date: Not reported Return to Compliance Qualifier: Not reported Violation Responsible Agency: Not reported Scheduled Compliance Date: Not reported Enforcement Identifier: Not reported Not reported Date of Enforcement Action: Enforcement Responsible Agency: Not reported **Enforcement Docket Number:** Not reported Enforcement Attorney: Not reported Corrective Action Component: Not reported Not reported Appeal Initiated Date: Appeal Resolution Date: Not reported Disposition Status Date: Not reported Disposition Status: Not reported Disposition Status Description: Not reported

Consent/Final Order Sequence Number:Not reported

Consent/Final Order Respondent Name: Not reported Consent/Final Order Lead Agency: Not reported

Enforcement Type: Not reported

Enforcement Responsible Person:

Not reported Enforcement Responsible Sub-Organization:

Not reported

SEP Sequence Number: Not reported

SEP Expenditure Amount:
SEP Scheduled Completion Date:
SEP Actual Date:
SEP Defaulted Date:
SEP Type:
Not reported
Not reported
Not reported
Not reported
Not reported
Not reported

Distance
Elevation Site Database(s)

SUPERIOR TIE AND TIMBER (Continued)

SEP Type Description:

Proposed Amount: Final Monetary Amount:

Paid Amount:

Final Amount:

Final Count:

1015734289

EDR ID Number

EPA ID Number

Found Violation: Yes
Agency Which Determined Violation: State

Violation Short Description: TSD IS-Ground-Water Monitoring

Not reported Not reported

Not reported

Not reported

Not reported

Not reported

Date Violation was Determined: 1987-05-28 00:00:00.0 Actual Return to Compliance Date: 1995-06-28 00:00:00.0

Return to Compliance Qualifier:

Violation Responsible Agency:

Scheduled Compliance Date:

Not reported

Enforcement Identifier: 001

Date of Enforcement Action: 1987-09-09 00:00:00.0

Enforcement Responsible Agency: State
Enforcement Docket Number: Not reported
Enforcement Attorney: Not reported

Corrective Action Component: No

Appeal Initiated Date:

Appeal Resolution Date:

Disposition Status Date:

Disposition Status:

Not reported

Consent/Final Order Sequence Number:Not reported

Consent/Final Order Respondent Name: Not reported
Consent/Final Order Lead Agency: Not reported
Enforcement Type: FINAL 3008(A) COMPLIANCE ORDER

Enforcement Responsible Person: Not reported

Enforcement Responsible Sub-Organization: NW

SEP Sequence Number: Not reported

SEP Expenditure Amount: Not reported SEP Scheduled Completion Date: Not reported SEP Actual Date: Not reported SEP Defaulted Date: Not reported SEP Type: Not reported SEP Type Description: Not reported Proposed Amount: 2000 Final Monetary Amount: 0 Paid Amount: 8000 Final Count: Final Amount: 0

Found Violation: No

Agency Which Determined Violation: Not reported Violation Short Description: Not reported Date Violation was Determined: Not reported Actual Return to Compliance Date: Not reported Return to Compliance Qualifier: Not reported Violation Responsible Agency: Not reported Not reported Scheduled Compliance Date: Enforcement Identifier: Not reported Date of Enforcement Action: Not reported Enforcement Responsible Agency: Not reported **Enforcement Docket Number:** Not reported

Distance Elevation Site EDR ID Number

Database(s) EPA ID Number

Not reported

SUPERIOR TIE AND TIMBER (Continued)

SEP Type:

1015734289

Enforcement Attorney: Not reported Corrective Action Component: Not reported Not reported Appeal Initiated Date: Appeal Resolution Date: Not reported Disposition Status Date: Not reported **Disposition Status:** Not reported Disposition Status Description: Not reported Consent/Final Order Sequence Number:Not reported Consent/Final Order Respondent Name: Not reported Consent/Final Order Lead Agency: Not reported **Enforcement Type:** Not reported Enforcement Responsible Person: Not reported Enforcement Responsible Sub-Organization: Not reported SEP Sequence Number: Not reported SEP Expenditure Amount: Not reported SEP Scheduled Completion Date: Not reported Not reported SEP Actual Date: SEP Defaulted Date: Not reported SEP Type: Not reported SEP Type Description: Not reported Not reported Proposed Amount: Final Monetary Amount: Not reported Paid Amount: Not reported Final Count: Not reported Final Amount: Not reported Found Violation: No Agency Which Determined Violation: Not reported Violation Short Description: Not reported Date Violation was Determined: Not reported Actual Return to Compliance Date: Not reported Return to Compliance Qualifier: Not reported Violation Responsible Agency: Not reported Scheduled Compliance Date: Not reported Enforcement Identifier: Not reported Date of Enforcement Action: Not reported Enforcement Responsible Agency: Not reported **Enforcement Docket Number:** Not reported Enforcement Attorney: Not reported Corrective Action Component: Not reported Not reported Appeal Initiated Date: Appeal Resolution Date: Not reported Disposition Status Date: Not reported Disposition Status: Not reported Disposition Status Description: Not reported Consent/Final Order Sequence Number:Not reported Consent/Final Order Respondent Name: Not reported Consent/Final Order Lead Agency: Not reported **Enforcement Type:** Not reported Enforcement Responsible Person: Not reported Enforcement Responsible Sub-Organization: Not reported SEP Sequence Number: Not reported SEP Expenditure Amount: Not reported SEP Scheduled Completion Date: Not reported SEP Actual Date: Not reported SEP Defaulted Date: Not reported

Distance
Elevation Site Database(s)

SUPERIOR TIE AND TIMBER (Continued)

1015734289

EDR ID Number

EPA ID Number

SEP Type Description:

Proposed Amount:

Final Monetary Amount:

Paid Amount:

Final Count:

Final Amount:

Not reported

Found Violation: Yes
Agency Which Determined Violation: State

Violation Short Description:Generators - GeneralDate Violation was Determined:2001-11-05 00:00:00.0Actual Return to Compliance Date:2002-11-26 00:00:00.0

Return to Compliance Qualifier: Documented Violation Responsible Agency: State

Scheduled Compliance Date: 2002-07-04 00:00:00.0

Enforcement Identifier: 616

Date of Enforcement Action: 2002-04-30 00:00:00.0

Enforcement Responsible Agency: State

Enforcement Docket Number: HE-C-01-0616
Enforcement Attorney: Not reported

Corrective Action Component: No

Appeal Initiated Date:

Appeal Resolution Date:

Disposition Status Date:

Disposition Status:

Not reported

Consent/Final Order Sequence Number:Not reported

Consent/Final Order Respondent Name: Not reported
Consent/Final Order Lead Agency: Not reported
Enforcement Type: INITIAL 3008(A) COMPLIANCE
Enforcement Responsible Person: LAAED
Enforcement Responsible Sub-Organization: HQ
SEP Sequence Number: Not reported

Not reported SEP Expenditure Amount: Not reported SEP Scheduled Completion Date: Not reported SEP Actual Date: Not reported SEP Defaulted Date: Not reported SEP Type: Not reported SEP Type Description: Not reported Not reported Proposed Amount: Final Monetary Amount: Not reported Paid Amount: Not reported Final Count: Not reported

Not reported

Found Violation: No

Final Amount:

Agency Which Determined Violation: Not reported Violation Short Description: Not reported Date Violation was Determined: Not reported Actual Return to Compliance Date: Not reported Return to Compliance Qualifier: Not reported Violation Responsible Agency: Not reported Not reported Scheduled Compliance Date: Enforcement Identifier: Not reported Date of Enforcement Action: Not reported Enforcement Responsible Agency: Not reported **Enforcement Docket Number:** Not reported

Distance Elevation

Site Database(s) EPA ID Number

SUPERIOR TIE AND TIMBER (Continued)

1015734289

EDR ID Number

Enforcement Attorney:

Corrective Action Component:

Appeal Initiated Date:

Appeal Resolution Date:

Disposition Status Date:

Disposition Status:

Not reported

Consent/Final Order Sequence Number:Not reported

Consent/Final Order Respondent Name: Not reported Consent/Final Order Lead Agency: Not reported

Enforcement Type: Not reported

Enforcement Responsible Person:

Enforcement Responsible Sub-Organization:

Not reported

Not reported

SEP Sequence Number: Not reported

SEP Expenditure Amount: Not reported SEP Scheduled Completion Date: Not reported SEP Actual Date: Not reported SEP Defaulted Date: Not reported SEP Type: Not reported SEP Type Description: Not reported Not reported Proposed Amount: Final Monetary Amount: Not reported Paid Amount: Not reported Final Count: Not reported Final Amount: Not reported

Found Violation: Yes
Agency Which Determined Violation: State

Violation Short Description:Generators - GeneralDate Violation was Determined:2001-11-05 00:00:00.0Actual Return to Compliance Date:2002-11-26 00:00:00.0

Return to Compliance Qualifier: Documented Violation Responsible Agency: State

Scheduled Compliance Date: 2002-07-04 00:00:00.0

Enforcement Identifier: 616

Date of Enforcement Action: 2002-04-30 00:00:00.0

Enforcement Responsible Agency: State
Enforcement Docket Number: HE-C-01-0616
Enforcement Attorney: Not reported
Corrective Action Component: No

Appeal Initiated Date:

Appeal Resolution Date:

Disposition Status Date:

Not reported
Not reported
Not reported

Disposition Status Date: Not reported Disposition Status: Not reported Disposition Status Description: Not reported

Consent/Final Order Respondent Name: Not reported
Consent/Final Order Lead Agency: Not reported
Enforcement Type: INITIAL 3008(A) COMPLIANCE
Enforcement Responsible Person: LAAED

Enforcement Responsible Sub-Organization: HQ SEP Sequence Number: Not reported

Consent/Final Order Sequence Number:Not reported

SEP Expenditure Amount:

SEP Scheduled Completion Date:

SEP Actual Date:

SEP Defaulted Date:

SEP Type:

Not reported

Not reported

Not reported

Not reported

Not reported

Distance Elevation Site EDR ID Number

Database(s) EPA ID Number

SUPERIOR TIE AND TIMBER (Continued)

1015734289

SEP Type Description:	Not reported
Proposed Amount:	Not reported
Final Monetary Amount:	Not reported
Paid Amount:	Not reported
Final Count:	Not reported
Final Amount:	Not reported

Found Violation: No

Agency Which Determined Violation: Not reported Violation Short Description: Not reported Date Violation was Determined: Not reported Actual Return to Compliance Date: Not reported Return to Compliance Qualifier: Not reported Violation Responsible Agency: Not reported Scheduled Compliance Date: Not reported Enforcement Identifier: Not reported Not reported Date of Enforcement Action: Enforcement Responsible Agency: Not reported **Enforcement Docket Number:** Not reported Enforcement Attorney: Not reported Corrective Action Component: Not reported Appeal Initiated Date: Not reported Appeal Resolution Date: Not reported Disposition Status Date: Not reported Disposition Status: Not reported Disposition Status Description: Not reported

Consent/Final Order Sequence Number:Not reported

Consent/Final Order Respondent Name: Not reported Consent/Final Order Lead Agency: Not reported

Enforcement Type: Not reported

Enforcement Responsible Person: Not reported

Enforcement Responsible Sub-Organization: Not reported

SEP Sequence Number: Not reported

SEP Expenditure Amount: Not reported SEP Scheduled Completion Date: Not reported SEP Actual Date: Not reported SEP Defaulted Date: Not reported SEP Type: Not reported SEP Type Description: Not reported Proposed Amount: Not reported Final Monetary Amount: Not reported Paid Amount: Not reported Final Count: Not reported Final Amount: Not reported

Found Violation: No

Agency Which Determined Violation: Not reported Violation Short Description: Not reported Date Violation was Determined: Not reported Actual Return to Compliance Date: Not reported Return to Compliance Qualifier: Not reported Violation Responsible Agency: Not reported Scheduled Compliance Date: Not reported Enforcement Identifier: Not reported Date of Enforcement Action: Not reported Enforcement Responsible Agency: Not reported **Enforcement Docket Number:** Not reported

Distance Elevation Site EDR ID Number

Database(s) EPA ID Number

SUPERIOR TIE AND TIMBER (Continued)

1015734289

Enforcement Attorney:

Corrective Action Component:

Appeal Initiated Date:

Appeal Resolution Date:

Disposition Status Date:

Disposition Status Description:

Not reported

Consent/Final Order Sequence Number:Not reported

Consent/Final Order Respondent Name: Not reported Consent/Final Order Lead Agency: Not reported

Enforcement Type: Not reported

Enforcement Responsible Person:

Enforcement Responsible Sub-Organization:

Not reported

Not reported

SEP Sequence Number: Not reported

SEP Expenditure Amount: Not reported SEP Scheduled Completion Date: Not reported SEP Actual Date: Not reported SEP Defaulted Date: Not reported SEP Type: Not reported SEP Type Description: Not reported Not reported Proposed Amount: Final Monetary Amount: Not reported Paid Amount: Not reported Final Count: Not reported Final Amount: Not reported

Found Violation: Yes
Agency Which Determined Violation: State

Violation Short Description: Generators - General
Date Violation was Determined: 1992-07-16 00:00:00.0
Actual Return to Compliance Date: 1992-09-15 00:00:00.0

Return to Compliance Qualifier: Observed Violation Responsible Agency: State

Scheduled Compliance Date: 1992-09-16 00:00:00.0

Enforcement Identifier: 389

Date of Enforcement Action: 1992-08-12 00:00:00.0

Enforcement Responsible Agency: State

Enforcement Docket Number: Not reported
Enforcement Attorney: Not reported

Corrective Action Component: No

Appeal Initiated Date:

Appeal Resolution Date:

Disposition Status Date:

Disposition Status:

Not reported

Consent/Final Order Sequence Number:Not reported

Consent/Final Order Respondent Name: Not reported Consent/Final Order Lead Agency: Not reported Enforcement Type: WRITTEN INFORMAL

Enforcement Responsible Person:

Enforcement Responsible Sub-Organization:

NW

SEP Sequence Number: Not reported

SEP Expenditure Amount:

SEP Scheduled Completion Date:

SEP Actual Date:

SEP Defaulted Date:

SEP Type:

Not reported

Not reported

Not reported

Not reported

Not reported

Not reported

Distance EDR ID Number
Elevation Site EDR ID Number
Database(s) EPA ID Number

SUPERIOR TIE AND TIMBER (Continued)

1015734289

SEP Type Description:

Proposed Amount:

Final Monetary Amount:

Paid Amount:

Final Count:

Not reported

Found Violation: Yes
Agency Which Determined Violation: State

Violation Short Description:Generators - ManifestDate Violation was Determined:2000-05-17 00:00:00.0Actual Return to Compliance Date:2000-05-17 00:00:00.0

Return to Compliance Qualifier:

Violation Responsible Agency:

Scheduled Compliance Date:

Not reported

Enforcement Identifier: 286

Date of Enforcement Action: 2000-10-18 00:00:00.0

Enforcement Responsible Agency: State
Enforcement Docket Number: Not reported
Enforcement Attorney: Not reported

Corrective Action Component: No

Appeal Initiated Date:

Appeal Resolution Date:

Disposition Status Date:

Disposition Status:

Not reported

Consent/Final Order Sequence Number:Not reported

Consent/Final Order Respondent Name: Not reported Consent/Final Order Lead Agency: Not reported

Enforcement Type: WRITTEN INFORMAL

Enforcement Responsible Person: Not reported Enforcement Responsible Sub-Organization: Not reported

SEP Sequence Number: Not reported

SEP Expenditure Amount: Not reported SEP Scheduled Completion Date: Not reported SEP Actual Date: Not reported SEP Defaulted Date: Not reported SEP Type: Not reported SEP Type Description: Not reported Proposed Amount: Not reported Final Monetary Amount: Not reported Paid Amount: Not reported Final Count: Not reported Final Amount: Not reported

Found Violation: Yes
Agency Which Determined Violation: State

Violation Short Description:Generators - GeneralDate Violation was Determined:2001-11-05 00:00:00.0Actual Return to Compliance Date:2002-11-26 00:00:00.0

Return to Compliance Qualifier: Documented Violation Responsible Agency: State

Scheduled Compliance Date: 2002-07-04 00:00:00.0

Enforcement Identifier: 616

Date of Enforcement Action: 2002-04-30 00:00:00.0

Enforcement Responsible Agency: State

Enforcement Docket Number: HE-C-01-0616

MAP FINDINGS Map ID Direction

Distance Elevation

Site Database(s) **EPA ID Number**

SUPERIOR TIE AND TIMBER (Continued)

Final Amount:

1015734289

EDR ID Number

Enforcement Attorney: Not reported

Corrective Action Component: No

Appeal Initiated Date: Not reported Not reported Appeal Resolution Date: Disposition Status Date: Not reported **Disposition Status:** Not reported Disposition Status Description: Not reported

Consent/Final Order Sequence Number:Not reported

Consent/Final Order Respondent Name: Not reported Consent/Final Order Lead Agency: Not reported INITIAL 3008(A) COMPLIANCE **Enforcement Type:** Enforcement Responsible Person: LAAED Enforcement Responsible Sub-Organization: HQ

SEP Sequence Number: Not reported SEP Expenditure Amount: Not reported SEP Scheduled Completion Date: Not reported SEP Actual Date: Not reported SEP Defaulted Date: Not reported SEP Type: Not reported SEP Type Description: Not reported Proposed Amount: Not reported Final Monetary Amount: Not reported Paid Amount: Not reported Final Count: Not reported Not reported

Found Violation: Yes Agency Which Determined Violation: State

Violation Short Description: Used Oil - Generators Date Violation was Determined: 2009-08-18 00:00:00.0 Actual Return to Compliance Date: 2009-09-22 00:00:00.0

Return to Compliance Qualifier: Documented Violation Responsible Agency: State Scheduled Compliance Date: Not reported

Enforcement Identifier: 378

2009-09-03 00:00:00.0 Date of Enforcement Action:

Enforcement Responsible Agency: State **Enforcement Docket Number:** Not reported Enforcement Attorney: Not reported

Corrective Action Component: No

Not reported Appeal Initiated Date: Appeal Resolution Date: Not reported **Disposition Status Date:** Not reported Disposition Status: Not reported Disposition Status Description: Not reported

Consent/Final Order Sequence Number:Not reported

Consent/Final Order Respondent Name: Not reported Consent/Final Order Lead Agency: Not reported WRITTEN INFORMAL **Enforcement Type:**

Enforcement Responsible Person: **LAJAS** Enforcement Responsible Sub-Organization: NW

SEP Sequence Number: Not reported

SEP Expenditure Amount: Not reported SEP Scheduled Completion Date: Not reported SEP Actual Date: Not reported SEP Defaulted Date: Not reported SEP Type: Not reported

Distance Elevation Site EDR ID Number

Database(s) EPA ID Number

SUPERIOR TIE AND TIMBER (Continued)

1015734289

SEP Type Description:

Proposed Amount:

Final Monetary Amount:

Paid Amount:

Not reported

Found Violation: No

Agency Which Determined Violation: Not reported Violation Short Description: Not reported Date Violation was Determined: Not reported Actual Return to Compliance Date: Not reported Return to Compliance Qualifier: Not reported Violation Responsible Agency: Not reported Scheduled Compliance Date: Not reported Enforcement Identifier: Not reported Not reported Date of Enforcement Action: Enforcement Responsible Agency: Not reported **Enforcement Docket Number:** Not reported **Enforcement Attorney:** Not reported Corrective Action Component: Not reported Appeal Initiated Date: Not reported Appeal Resolution Date: Not reported Disposition Status Date: Not reported Disposition Status: Not reported Disposition Status Description: Not reported

Consent/Final Order Sequence Number:Not reported

Consent/Final Order Respondent Name: Not reported Consent/Final Order Lead Agency: Not reported

Enforcement Type: Not reported

Enforcement Responsible Person: Not reported

Enforcement Responsible Sub-Organization: Not reported

SEP Sequence Number: Not reported

SEP Expenditure Amount: Not reported SEP Scheduled Completion Date: Not reported SEP Actual Date: Not reported SEP Defaulted Date: Not reported SEP Type: Not reported SEP Type Description: Not reported Proposed Amount: Not reported Final Monetary Amount: Not reported Paid Amount: Not reported Final Count: Not reported Final Amount: Not reported

Found Violation: Yes Agency Which Determined Violation: State

Violation Short Description:Generators - GeneralDate Violation was Determined:2000-05-17 00:00:00.0Actual Return to Compliance Date:2000-05-17 00:00:00.0

Return to Compliance Qualifier:

Violation Responsible Agency:

Scheduled Compliance Date:

Enforcement Identifier:

Observed

State

Not reported

286

Date of Enforcement Action: 2000-10-18 00:00:00.0

Enforcement Responsible Agency: State
Enforcement Docket Number: Not reported

Map ID MAP FINDINGS Direction

Distance Elevation Site

SEP Type:

Database(s)

Not reported

SUPERIOR TIE AND TIMBER (Continued)

1015734289

EDR ID Number

EPA ID Number

UPERIOR TIE AND TIMBER (Continued)	
Enforcement Attorney:	Not reported
Corrective Action Component:	No
Appeal Initiated Date:	Not reported
Appeal Resolution Date:	Not reported
Disposition Status Date:	Not reported
Disposition Status:	Not reported
Disposition Status Description:	Not reported
Consent/Final Order Sequence Number:Not reported	l
Consent/Final Order Respondent Name:	Not reported
Consent/Final Order Lead Agency:	Not reported
Enforcement Type: WRITTEN INFO	
Enforcement Responsible Person:	Not reported
Enforcement Responsible Sub-Organization:	Not reported
SEP Sequence Number: Not reported	
SEP Expenditure Amount: SEP Scheduled Completion Date:	Not reported Not reported
SEP Actual Date:	Not reported
SEP Defaulted Date:	Not reported
SEP Type:	Not reported
SEP Type Description:	Not reported
Proposed Amount:	Not reported
Final Monetary Amount:	Not reported
Paid Amount:	Not reported
Final Count:	Not reported
Final Amount:	Not reported
Found Violation:	No
Agency Which Determined Violation:	Not reported
Violation Short Description:	Not reported
Date Violation was Determined:	Not reported
Actual Return to Compliance Date:	Not reported
Return to Compliance Qualifier:	Not reported
Violation Responsible Agency:	Not reported
Scheduled Compliance Date:	Not reported
Enforcement Identifier:	Not reported
Date of Enforcement Action:	Not reported
Enforcement Responsible Agency:	Not reported
Enforcement Docket Number:	Not reported
Enforcement Attorney:	Not reported
Corrective Action Component:	Not reported
Appeal Initiated Date:	Not reported
Appeal Resolution Date:	Not reported
Disposition Status Date:	Not reported
Disposition Status:	Not reported
Disposition Status Description:	Not reported
Consent/Final Order Sequence Number:Not reported	
Consent/Final Order Respondent Name:	Not reported
Consent/Final Order Lead Agency:	Not reported
Enforcement Type: Not reported	Not reserted
Enforcement Responsible Person:	Not reported
Enforcement Responsible Sub-Organization:	Not reported
SEP Sequence Number: Not reported	
SEP Expenditure Amount: SEP Scheduled Completion Date:	Not reported
SEP Scheduled Completion Date. SEP Actual Date:	Not reported Not reported
SEP Defaulted Date:	Not reported
SEP Type:	Not reported

Distance Elevation Site EDR ID Number

Database(s) EPA ID Number

SUPERIOR TIE AND TIMBER (Continued)

1015734289

SEP Type Description:

Proposed Amount:

Not reported
Prinal Monetary Amount:

Paid Amount:

Not reported
Not reported
Not reported
Final Count:

Not reported
Not reported
Not reported
Not reported
Not reported

Evaluation Action Summary:

Evaluation Date: 1992-09-15 00:00:00.0

Evaluation Responsible Agency: State Found Violation: Yes

Evaluation Type Description: COMPLIANCE SCHEDULE EVALUATION

Evaluation Responsible Person Identifier: LAMGB Evaluation Responsible Sub-Organization: NW

Actual Return to Compliance Date: 1992-09-15 00:00:00.0 Scheduled Compliance Date: 1992-09-16 00:00:00.0

Date of Request:

Date Response Received:

Request Agency:

Former Citation:

Not reported

Not reported

Not reported

Not reported

Evaluation Date: 2001-12-13 00:00:00.0

Evaluation Responsible Agency: State Found Violation: No

Evaluation Type Description: COMPLIANCE EVALUATION INSPECTION ON-SITE

Evaluation Responsible Person Identifier: LABJJ
Evaluation Responsible Sub-Organization: NW
Actual Return to Compliance Date: Not rep

Actual Return to Compliance Date:

Scheduled Compliance Date:

Not reported
Date of Request:

Not reported
Date Response Received:

Request Agency:

Former Citation:

Not reported
Not reported
Not reported
Not reported

Evaluation Date: 2016-02-24 00:00:00.0

Evaluation Responsible Agency: State Found Violation: No

Evaluation Type Description: COMPLIANCE EVALUATION INSPECTION ON-SITE

Evaluation Responsible Person Identifier: LAKOB Evaluation Responsible Sub-Organization: SW

Actual Return to Compliance Date:

Scheduled Compliance Date:

Not reported
Date of Request:

Not reported
Date Response Received:

Request Agency:

Former Citation:

Not reported
Not reported
Not reported
Not reported

Evaluation Date: 1996-04-30 00:00:00.0

Evaluation Responsible Agency: State Found Violation: No

Evaluation Type Description: FOCUSED COMPLIANCE INSPECTION

Evaluation Responsible Person Identifier:

Evaluation Responsible Sub-Organization:

GO

Actual Return to Compliance Date:

Scheduled Compliance Date:

Not reported

Not reported

Date of Request: Not reported Date Response Received: Not reported

Distance Elevation Site EDR ID Number

Database(s) EPA ID Number

SUPERIOR TIE AND TIMBER (Continued)

1015734289

Request Agency: Not reported Former Citation: Not reported

Evaluation Date: 1987-05-28 00:00:00.0

Evaluation Responsible Agency: State Found Violation: Yes

Evaluation Type Description: COMPLIANCE EVALUATION INSPECTION ON-SITE

Evaluation Responsible Person Identifier: LAMFP
Evaluation Responsible Sub-Organization: Not reported

Actual Return to Compliance Date: 1995-06-28 00:00:00.0

Scheduled Compliance Date:

Date of Request:

Not reported

Date Response Received:

Request Agency:

Former Citation:

Not reported

Not reported

Not reported

Not reported

Evaluation Date: 2009-08-18 00:00:00.0

Evaluation Responsible Agency: State Found Violation: Yes

Evaluation Type Description: COMPLIANCE EVALUATION INSPECTION ON-SITE

Evaluation Responsible Person Identifier: LAJAS
Evaluation Responsible Sub-Organization: NW

Actual Return to Compliance Date: 2009-09-22 00:00:00.0

Scheduled Compliance Date:

Date of Request:

Not reported

Not reported

Not reported

Not reported

Not reported

Not reported

Request Agency:

Former Citation:

Not reported

Not reported

Evaluation Date: 1992-09-15 00:00:00.0

Evaluation Responsible Agency: State Found Violation: Yes

Evaluation Type Description: COMPLIANCE SCHEDULE EVALUATION

Evaluation Responsible Person Identifier: LAMGB Evaluation Responsible Sub-Organization: NW

Actual Return to Compliance Date: 1992-09-15 00:00:00.0 Scheduled Compliance Date: 1992-09-16 00:00:00.0

Date of Request:

Date Response Received:

Request Agency:

Former Citation:

Not reported

Not reported

Not reported

Not reported

Evaluation Date: 1992-07-16 00:00:00.0

Evaluation Responsible Agency: State Found Violation: Yes

Evaluation Type Description: COMPLIANCE EVALUATION INSPECTION ON-SITE

Evaluation Responsible Person Identifier: LAMGB Evaluation Responsible Sub-Organization: NW

Actual Return to Compliance Date: 1992-09-15 00:00:00.0 Scheduled Compliance Date: 1992-09-16 00:00:00.0

Date of Request:

Date Response Received:

Request Agency:

Former Citation:

Not reported

Not reported

Not reported

Evaluation Date: 2020-07-28 00:00:00.0

Evaluation Responsible Agency: State

Distance Elevation Site EDR ID Number

Database(s) EPA ID Number

SUPERIOR TIE AND TIMBER (Continued)

1015734289

Found Violation: No

Evaluation Type Description: COMPLIANCE EVALUATION INSPECTION ON-SITE

Evaluation Responsible Person Identifier: LAKOB
Evaluation Responsible Sub-Organization: NW
Actual Return to Compliance Date: Not reported

Scheduled Compliance Date:

Date of Request:

Not reported

Request Agency:

Former Citation:

Not reported

Not reported

Evaluation Date: 1995-06-28 00:00:00.0

Evaluation Responsible Agency: State Found Violation: Yes

Evaluation Type Description: COMPLIANCE SCHEDULE EVALUATION

Evaluation Responsible Person Identifier: LABJJ
Evaluation Responsible Sub-Organization: NW

Actual Return to Compliance Date: 1995-06-28 00:00:00.0

Scheduled Compliance Date:

Date of Request:

Not reported

Not reported

Not reported

Not reported

Not reported

Not reported

Request Agency:

Not reported

Former Citation:

Not reported

Evaluation Date: 1988-06-22 00:00:00.0

Evaluation Responsible Agency: State Found Violation: No

Evaluation Type Description: COMPLIANCE EVALUATION INSPECTION ON-SITE

Evaluation Responsible Person Identifier: **LALVF** Evaluation Responsible Sub-Organization: Not reported Actual Return to Compliance Date: Not reported Scheduled Compliance Date: Not reported Date of Request: Not reported Date Response Received: Not reported Request Agency: Not reported Former Citation: Not reported

Evaluation Date: 2007-01-10 00:00:00.0

Evaluation Responsible Agency: State Found Violation: No

Evaluation Type Description: COMPLIANCE EVALUATION INSPECTION ON-SITE

Evaluation Responsible Person Identifier:

LAJAS

Evaluation Responsible Sub-Organization:

NW

Actual Return to Compliance Date:

Not reported

Scheduled Compliance Date:

Date of Request:

Date Response Received:

Request Agency:

Former Citation:

Not reported

Not reported

Not reported

Not reported

Evaluation Date: 1995-06-28 00:00:00.0

Evaluation Responsible Agency: State Found Violation: Yes

Evaluation Type Description: COMPLIANCE SCHEDULE EVALUATION

Evaluation Responsible Person Identifier: LABJJ
Evaluation Responsible Sub-Organization: NW

Actual Return to Compliance Date: 1995-06-28 00:00:00.0

MAP FINDINGS Map ID Direction

Distance

EDR ID Number Elevation Site Database(s) **EPA ID Number**

SUPERIOR TIE AND TIMBER (Continued)

1015734289

Scheduled Compliance Date: Not reported Not reported Date of Request: Date Response Received: Not reported Request Agency: Not reported Former Citation: Not reported

Evaluation Date: 1991-02-25 00:00:00.0

Evaluation Responsible Agency: State Found Violation:

Evaluation Type Description: COMPLIANCE EVALUATION INSPECTION ON-SITE

LAABD Evaluation Responsible Person Identifier: Evaluation Responsible Sub-Organization: NW Actual Return to Compliance Date: Not reported Scheduled Compliance Date: Not reported Date of Request:

Not reported Date Response Received: Not reported Request Agency: Not reported Former Citation: Not reported

Evaluation Date: 1987-05-28 00:00:00.0

Evaluation Responsible Agency: State Found Violation: Yes

Evaluation Type Description: GROUNDWATER MONITORING EVALUATION

Evaluation Responsible Person Identifier: **LADPP** Evaluation Responsible Sub-Organization: Not reported

Actual Return to Compliance Date: 1995-06-28 00:00:00.0

Scheduled Compliance Date: Not reported Date of Request: Not reported Date Response Received: Not reported Request Agency: Not reported Former Citation: Not reported

Evaluation Date: 1990-03-12 00:00:00.0

Evaluation Responsible Agency: State Found Violation: Nο

Evaluation Type Description: COMPLIANCE EVALUATION INSPECTION ON-SITE

Evaluation Responsible Person Identifier: LAABD Evaluation Responsible Sub-Organization: Not reported Actual Return to Compliance Date: Not reported Scheduled Compliance Date: Not reported Date of Request: Not reported Date Response Received: Not reported Request Agency: Not reported Former Citation: Not reported

2005-12-09 00:00:00.0 **Evaluation Date:**

Evaluation Responsible Agency: State

Found Violation:

COMPLIANCE EVALUATION INSPECTION ON-SITE Evaluation Type Description:

Evaluation Responsible Person Identifier: Not reported

Evaluation Responsible Sub-Organization: NW

Actual Return to Compliance Date: Not reported Scheduled Compliance Date: Not reported Date of Request: Not reported Date Response Received: Not reported Request Agency: Not reported Former Citation: Not reported

MAP FINDINGS Map ID Direction

Distance Elevation

EDR ID Number Site Database(s) **EPA ID Number**

SUPERIOR TIE AND TIMBER (Continued)

1015734289

Evaluation Date: 2001-11-05 00:00:00.0

Evaluation Responsible Agency: State Found Violation: Yes

Evaluation Type Description: FOCUSED COMPLIANCE INSPECTION

Evaluation Responsible Person Identifier: LAAED Evaluation Responsible Sub-Organization: HQ

Actual Return to Compliance Date: 2002-11-26 00:00:00.0 Scheduled Compliance Date: 2002-07-04 00:00:00.0

Date of Request: Not reported Date Response Received: Not reported Request Agency: Not reported Former Citation: Not reported

Evaluation Date: 1997-05-28 00:00:00.0

Evaluation Responsible Agency: State Found Violation: Nο

Evaluation Type Description: FOCUSED COMPLIANCE INSPECTION

Evaluation Responsible Person Identifier: LABJJ Evaluation Responsible Sub-Organization: NW

Actual Return to Compliance Date: Not reported Scheduled Compliance Date: Not reported Date of Request: Not reported Date Response Received: Not reported Request Agency: Not reported Former Citation: Not reported

Evaluation Date: 2001-11-05 00:00:00.0

Evaluation Responsible Agency: State Found Violation: Yes

FOCUSED COMPLIANCE INSPECTION Evaluation Type Description:

Evaluation Responsible Person Identifier: LAAED Evaluation Responsible Sub-Organization: HQ

Actual Return to Compliance Date: 2002-11-26 00:00:00.0 2002-07-04 00:00:00.0 Scheduled Compliance Date:

Date of Request: Not reported Date Response Received: Not reported Request Agency: Not reported Former Citation: Not reported

2004-03-30 00:00:00.0 **Evaluation Date:**

Evaluation Responsible Agency: State Found Violation:

Evaluation Type Description: COMPLIANCE EVALUATION INSPECTION ON-SITE

Evaluation Responsible Person Identifier: LABJJ Evaluation Responsible Sub-Organization: NW

Actual Return to Compliance Date: Not reported Scheduled Compliance Date: Not reported Date of Request: Not reported Date Response Received: Not reported Request Agency: Not reported Former Citation: Not reported

1996-06-14 00:00:00.0 **Evaluation Date:**

Evaluation Responsible Agency: State Found Violation:

Evaluation Type Description: COMPLIANCE EVALUATION INSPECTION ON-SITE

Evaluation Responsible Person Identifier: LABJJ

Distance
Elevation Site

Site Database(s) EPA ID Number

SUPERIOR TIE AND TIMBER (Continued)

1015734289

EDR ID Number

Evaluation Responsible Sub-Organization: NW
Actual Return to Compliance Date: Not reported

Scheduled Compliance Date:

Not reported
Date of Request:

Not reported
Not reported
Not reported
Request Agency:

Not reported

Evaluation Date: 1992-07-16 00:00:00.0

Evaluation Responsible Agency: State Found Violation: Yes

Evaluation Type Description: COMPLIANCE EVALUATION INSPECTION ON-SITE

Evaluation Responsible Person Identifier: LAMGB Evaluation Responsible Sub-Organization: NW

Actual Return to Compliance Date: 1992-09-15 00:00:00.0 Scheduled Compliance Date: 1992-09-16 00:00:00.0

Date of Request:

Date Response Received:

Request Agency:

Former Citation:

Not reported

Not reported

Not reported

Not reported

Evaluation Date: 2000-05-17 00:00:00.0

Evaluation Responsible Agency: State Found Violation: Yes

Evaluation Type Description: COMPLIANCE EVALUATION INSPECTION ON-SITE

Evaluation Responsible Person Identifier: LAABD Evaluation Responsible Sub-Organization: NW

Actual Return to Compliance Date: 2000-05-17 00:00:00.0

Scheduled Compliance Date:

Date of Request:

Not reported

Not reported

Not reported

Not reported

Not reported

Not reported

Request Agency:

Not reported

Former Citation:

Not reported

Evaluation Date: 2001-11-05 00:00:00.0

Evaluation Responsible Agency: State Found Violation: Yes

Evaluation Type Description: FOCUSED COMPLIANCE INSPECTION

Evaluation Responsible Person Identifier: LAAED Evaluation Responsible Sub-Organization: HQ

Actual Return to Compliance Date: 2002-11-26 00:00:00.0 Scheduled Compliance Date: 2002-07-04 00:00:00.0

Date of Request:Not reportedDate Response Received:Not reportedRequest Agency:Not reportedFormer Citation:Not reported

Evaluation Date: 2009-08-18 00:00:00.0

Evaluation Responsible Agency: State Found Violation: Yes

Evaluation Type Description: COMPLIANCE EVALUATION INSPECTION ON-SITE

Evaluation Responsible Person Identifier: LAJAS Evaluation Responsible Sub-Organization: NW

Actual Return to Compliance Date: 2009-09-22 00:00:00.0

Scheduled Compliance Date:

Date of Request:

Not reported

Not reported

Not reported

Not reported

Not reported

Distance Elevation Site

Site Database(s) EPA ID Number

SUPERIOR TIE AND TIMBER (Continued)

1015734289

EDR ID Number

Request Agency: Not reported Former Citation: Not reported

Evaluation Date: 2005-02-09 00:00:00.0

Evaluation Responsible Agency: State Found Violation: No

Evaluation Type Description: COMPLIANCE EVALUATION INSPECTION ON-SITE

Evaluation Responsible Person Identifier: LABJJ
Evaluation Responsible Sub-Organization: NW
Actual Return to Compliance Date: Not reported

Scheduled Compliance Date:

Date of Request:

Date Response Received:

Request Agency:

Not reported

Evaluation Date: 2000-05-17 00:00:00.0

Evaluation Responsible Agency: State Found Violation: Yes

Evaluation Type Description: COMPLIANCE EVALUATION INSPECTION ON-SITE

Evaluation Responsible Person Identifier: LAABD Evaluation Responsible Sub-Organization: NW

Actual Return to Compliance Date: 2000-05-17 00:00:00.0

Scheduled Compliance Date:

Date of Request:

Date Response Received:

Request Agency:

Former Citation:

Not reported

Not reported

Not reported

Not reported

Evaluation Date: 2012-06-28 00:00:00.0

Evaluation Responsible Agency: State Found Violation: No

Evaluation Type Description: COMPLIANCE EVALUATION INSPECTION ON-SITE

Evaluation Responsible Person Identifier: LAKOB
Evaluation Responsible Sub-Organization: NW
Actual Return to Compliance Date: Not reported

Scheduled Compliance Date:

Date of Request:

Date Response Received:

Request Agency:

Former Citation:

Not reported

Not reported

Not reported

Not reported

Count: 6 records ORPHAN SUMMARY

City	EDR ID	Site Name	Site Address	Zip	Database(s)
CADDO COUNTY	S111701796		ROY ROAD NEXT TO DEAN SEPTIC SERVICES.		SPILLS
CADDO COUNTY	S109561246		ROY RD.		SPILLS
VIVIAN	S111928349		HIGHWAY 170, EAST OF VIVIAN		SPILLS
VIVIAN	1016141704	ALLEN'S ELECTRIC MOTOR SERVICE INC	400 ROY HOPPY HOPKINS RD	71082	RCRA NonGen / NLR, FINDS, ECHO
VIVIAN	1024023026	CHEVRON USA INC 7H-1	ROY HOPPY DR	71082	2 FINDS, ECHO
VIVIAN	S122445809	BENTON & BROWN LLC - ROY "HOPPY" HOPKINS	ROY "HOPPY" HOPKINS DR	71082	2 NPDES
		DR EXTENSION			

To maintain currency of the following federal and state databases, EDR contacts the appropriate governmental agency on a monthly or quarterly basis, as required.

Number of Days to Update: Provides confirmation that EDR is reporting records that have been updated within 90 days from the date the government agency made the information available to the public.

STANDARD ENVIRONMENTAL RECORDS

Federal NPL site list

NPL: National Priority List

National Priorities List (Superfund). The NPL is a subset of CERCLIS and identifies over 1,200 sites for priority cleanup under the Superfund Program. NPL sites may encompass relatively large areas. As such, EDR provides polygon coverage for over 1,000 NPL site boundaries produced by EPA's Environmental Photographic Interpretation Center (EPIC) and regional EPA offices.

Date of Government Version: 04/27/2021 Source: EPA
Date Data Arrived at EDR: 05/03/2021 Telephone: N/A

Date Made Active in Reports: 05/19/2021 Last EDR Contact: 06/29/2021

Number of Days to Update: 16 Next Scheduled EDR Contact: 10/11/2021
Data Release Frequency: Quarterly

NPL Site Boundaries

Sources

EPA's Environmental Photographic Interpretation Center (EPIC)

Telephone: 202-564-7333

EPA Region 1 EPA Region 6

Telephone 617-918-1143 Telephone: 214-655-6659

EPA Region 3 EPA Region 7

Telephone 215-814-5418 Telephone: 913-551-7247

EPA Region 4 EPA Region 8

Telephone 404-562-8033 Telephone: 303-312-6774

EPA Region 5 EPA Region 9

Telephone 312-886-6686 Telephone: 415-947-4246

EPA Region 10

Telephone 206-553-8665

Proposed NPL: Proposed National Priority List Sites

A site that has been proposed for listing on the National Priorities List through the issuance of a proposed rule in the Federal Register. EPA then accepts public comments on the site, responds to the comments, and places on the NPL those sites that continue to meet the requirements for listing.

Date of Government Version: 04/27/2021 Source: EPA
Date Data Arrived at EDR: 05/03/2021 Telephone: N/A

Next Scheduled EDR Contact: 10/11/2021 Data Release Frequency: Quarterly

NPL LIENS: Federal Superfund Liens

Federal Superfund Liens. Under the authority granted the USEPA by CERCLA of 1980, the USEPA has the authority to file liens against real property in order to recover remedial action expenditures or when the property owner received notification of potential liability. USEPA compiles a listing of filed notices of Superfund Liens.

Date of Government Version: 10/15/1991 Date Data Arrived at EDR: 02/02/1994 Date Made Active in Reports: 03/30/1994

Number of Days to Update: 56

Source: EPA

Telephone: 202-564-4267 Last EDR Contact: 08/15/2011

Next Scheduled EDR Contact: 11/28/2011 Data Release Frequency: No Update Planned

Federal Delisted NPL site list

Delisted NPL: National Priority List Deletions

The National Oil and Hazardous Substances Pollution Contingency Plan (NCP) establishes the criteria that the EPA uses to delete sites from the NPL. In accordance with 40 CFR 300.425.(e), sites may be deleted from the NPL where no further response is appropriate.

Date of Government Version: 04/27/2021 Date Data Arrived at EDR: 05/03/2021 Date Made Active in Reports: 05/19/2021

Number of Days to Update: 16

Source: EPA Telephone: N/A

Last EDR Contact: 06/29/2021

Next Scheduled EDR Contact: 10/11/2021 Data Release Frequency: Quarterly

Federal CERCLIS list

FEDERAL FACILITY: Federal Facility Site Information listing

A listing of National Priority List (NPL) and Base Realignment and Closure (BRAC) sites found in the Comprehensive Environmental Response, Compensation and Liability Information System (CERCLIS) Database where EPA Federal Facilities Restoration and Reuse Office is involved in cleanup activities.

Date of Government Version: 02/22/2021 Date Data Arrived at EDR: 03/30/2021 Date Made Active in Reports: 06/17/2021

Number of Days to Update: 79

Source: Environmental Protection Agency Telephone: 703-603-8704

Last EDR Contact: 06/23/2021

Next Scheduled EDR Contact: 10/11/2021 Data Release Frequency: Varies

SEMS: Superfund Enterprise Management System

SEMS (Superfund Enterprise Management System) tracks hazardous waste sites, potentially hazardous waste sites, and remedial activities performed in support of EPA's Superfund Program across the United States. The list was formerly know as CERCLIS, renamed to SEMS by the EPA in 2015. The list contains data on potentially hazardous waste sites that have been reported to the USEPA by states, municipalities, private companies and private persons, pursuant to Section 103 of the Comprehensive Environmental Response, Compensation, and Liability Act (CERCLA). This dataset also contains sites which are either proposed to or on the National Priorities List (NPL) and the sites which are in the screening and assessment phase for possible inclusion on the NPL.

Date of Government Version: 04/27/2021 Date Data Arrived at EDR: 05/03/2021 Date Made Active in Reports: 05/19/2021

Number of Days to Update: 16

Source: EPA

Telephone: 800-424-9346 Last EDR Contact: 06/29/2021

Next Scheduled EDR Contact: 10/25/2021 Data Release Frequency: Quarterly

Federal CERCLIS NFRAP site list

SEMS-ARCHIVE: Superfund Enterprise Management System Archive

SEMS-ARCHIVE (Superfund Enterprise Management System Archive) tracks sites that have no further interest under the Federal Superfund Program based on available information. The list was formerly known as the CERCLIS-NFRAP, renamed to SEMS ARCHIVE by the EPA in 2015. EPA may perform a minimal level of assessment work at a site while it is archived if site conditions change and/or new information becomes available. Archived sites have been removed and archived from the inventory of SEMS sites. Archived status indicates that, to the best of EPA's knowledge, assessment at a site has been completed and that EPA has determined no further steps will be taken to list the site on the National Priorities List (NPL), unless information indicates this decision was not appropriate or other considerations require a recommendation for listing at a later time. The decision does not necessarily mean that there is no hazard associated with a given site; it only means that based upon available information, the location is not judged to be potential NPL site.

Date of Government Version: 04/27/2021 Date Data Arrived at EDR: 05/03/2021 Date Made Active in Reports: 05/19/2021

Number of Days to Update: 16

Source: EPA

Telephone: 800-424-9346 Last EDR Contact: 06/29/2021

Next Scheduled EDR Contact: 10/25/2021 Data Release Frequency: Quarterly

Federal RCRA CORRACTS facilities list

CORRACTS: Corrective Action Report

CORRACTS identifies hazardous waste handlers with RCRA corrective action activity.

Date of Government Version: 03/22/2021 Date Data Arrived at EDR: 03/23/2021 Date Made Active in Reports: 05/19/2021

Number of Days to Update: 57

Source: EPA

Telephone: 800-424-9346 Last EDR Contact: 06/21/2021

Next Scheduled EDR Contact: 10/04/2021 Data Release Frequency: Quarterly

Federal RCRA non-CORRACTS TSD facilities list

RCRA-TSDF: RCRA - Treatment, Storage and Disposal

RCRAInfo is EPA's comprehensive information system, providing access to data supporting the Resource Conservation and Recovery Act (RCRA) of 1976 and the Hazardous and Solid Waste Amendments (HSWA) of 1984. The database includes selective information on sites which generate, transport, store, treat and/or dispose of hazardous waste as defined by the Resource Conservation and Recovery Act (RCRA). Transporters are individuals or entities that move hazardous waste from the generator offsite to a facility that can recycle, treat, store, or dispose of the waste. TSDFs treat, store, or dispose of the waste.

Date of Government Version: 03/22/2021 Date Data Arrived at EDR: 03/23/2021 Date Made Active in Reports: 05/19/2021

Number of Days to Update: 57

Source: Environmental Protection Agency

Telephone: 214-665-6444 Last EDR Contact: 06/21/2021

Next Scheduled EDR Contact: 10/04/2021 Data Release Frequency: Quarterly

Federal RCRA generators list

RCRA-LQG: RCRA - Large Quantity Generators

RCRAInfo is EPA's comprehensive information system, providing access to data supporting the Resource Conservation and Recovery Act (RCRA) of 1976 and the Hazardous and Solid Waste Amendments (HSWA) of 1984. The database includes selective information on sites which generate, transport, store, treat and/or dispose of hazardous waste as defined by the Resource Conservation and Recovery Act (RCRA). Large quantity generators (LQGs) generate over 1,000 kilograms (kg) of hazardous waste, or over 1 kg of acutely hazardous waste per month.

Date of Government Version: 03/22/2021 Date Data Arrived at EDR: 03/23/2021 Date Made Active in Reports: 05/19/2021

Number of Days to Update: 57

Source: Environmental Protection Agency Telephone: 214-665-6444

Last EDR Contact: 06/21/2021

Next Scheduled EDR Contact: 10/04/2021 Data Release Frequency: Quarterly

RCRA-SQG: RCRA - Small Quantity Generators

RCRAInfo is EPA's comprehensive information system, providing access to data supporting the Resource Conservation and Recovery Act (RCRA) of 1976 and the Hazardous and Solid Waste Amendments (HSWA) of 1984. The database includes selective information on sites which generate, transport, store, treat and/or dispose of hazardous waste as defined by the Resource Conservation and Recovery Act (RCRA). Small quantity generators (SQGs) generate between 100 kg and 1,000 kg of hazardous waste per month.

Date of Government Version: 03/22/2021 Date Data Arrived at EDR: 03/23/2021 Date Made Active in Reports: 05/19/2021

Number of Days to Update: 57

Source: Environmental Protection Agency

Telephone: 214-665-6444 Last EDR Contact: 06/21/2021

Next Scheduled EDR Contact: 10/04/2021 Data Release Frequency: Quarterly

RCRA-VSQG: RCRA - Very Small Quantity Generators (Formerly Conditionally Exempt Small Quantity Generators)
RCRAInfo is EPA's comprehensive information system, providing access to data supporting the Resource Conservation
and Recovery Act (RCRA) of 1976 and the Hazardous and Solid Waste Amendments (HSWA) of 1984. The database
includes selective information on sites which generate, transport, store, treat and/or dispose of hazardous waste
as defined by the Resource Conservation and Recovery Act (RCRA). Very small quantity generators (VSQGs) generate
less than 100 kg of hazardous waste, or less than 1 kg of acutely hazardous waste per month.

Date of Government Version: 03/22/2021 Date Data Arrived at EDR: 03/23/2021 Date Made Active in Reports: 05/19/2021

Number of Days to Update: 57

Source: Environmental Protection Agency

Telephone: 214-665-6444 Last EDR Contact: 06/21/2021

Next Scheduled EDR Contact: 10/04/2021 Data Release Frequency: Quarterly

Federal institutional controls / engineering controls registries

LUCIS: Land Use Control Information System

LUCIS contains records of land use control information pertaining to the former Navy Base Realignment and Closure properties.

Date of Government Version: 02/09/2021 Date Data Arrived at EDR: 02/11/2021 Date Made Active in Reports: 03/22/2021

Number of Days to Update: 39

Source: Department of the Navy Telephone: 843-820-7326 Last EDR Contact: 05/05/2021

Next Scheduled EDR Contact: 08/23/2021 Data Release Frequency: Varies

US ENG CONTROLS: Engineering Controls Sites List

A listing of sites with engineering controls in place. Engineering controls include various forms of caps, building foundations, liners, and treatment methods to create pathway elimination for regulated substances to enter environmental media or effect human health.

Date of Government Version: 02/22/2021 Date Data Arrived at EDR: 02/23/2021 Date Made Active in Reports: 05/19/2021

Number of Days to Update: 85

Source: Environmental Protection Agency

Telephone: 703-603-0695 Last EDR Contact: 05/21/2021

Next Scheduled EDR Contact: 09/06/2021 Data Release Frequency: Varies

US INST CONTROLS: Institutional Controls Sites List

A listing of sites with institutional controls in place. Institutional controls include administrative measures, such as groundwater use restrictions, construction restrictions, property use restrictions, and post remediation care requirements intended to prevent exposure to contaminants remaining on site. Deed restrictions are generally required as part of the institutional controls.

Date of Government Version: 02/22/2021 Date Data Arrived at EDR: 02/23/2021 Date Made Active in Reports: 05/19/2021

Number of Days to Update: 85

Source: Environmental Protection Agency

Telephone: 703-603-0695 Last EDR Contact: 05/21/2021

Next Scheduled EDR Contact: 09/06/2021

Data Release Frequency: Varies

Federal ERNS list

ERNS: Emergency Response Notification System

Emergency Response Notification System. ERNS records and stores information on reported releases of oil and hazardous

substances.

Date of Government Version: 03/22/2021 Date Data Arrived at EDR: 03/24/2021 Date Made Active in Reports: 06/17/2021

Number of Days to Update: 85

Source: National Response Center, United States Coast Guard

Telephone: 202-267-2180 Last EDR Contact: 06/17/2021

Next Scheduled EDR Contact: 10/04/2021 Data Release Frequency: Quarterly

State- and tribal - equivalent CERCLIS

SHWS: Potential and Confirmed Sites List

Confirmed status denotes that assessments have been performed and a determination made that (1) hazardous waste(s) or substance(s) are present at the site and (2) these sites are under the jurisdiction of the LDEQ/RSD. Potential status is an indicator that sites are either waiting to be assessed or the assessment is in progress.

Date of Government Version: 04/08/2021 Date Data Arrived at EDR: 04/09/2021 Date Made Active in Reports: 06/25/2021

Number of Days to Update: 77

Source: Department of Environmental Quality

Telephone: 225-219-3181 Last EDR Contact: 06/28/2021

Next Scheduled EDR Contact: 10/25/2021 Data Release Frequency: Quarterly

State and tribal landfill and/or solid waste disposal site lists

SWF/LF: Landfill List

Solid Waste Facilities/Landfill Sites. SWF/LF type records typically contain an inventory of solid waste disposal facilities or landfills in a particular state. Depending on the state, these may be active or inactive facilities or open dumps that failed to meet RCRA Subtitle D Section 4004 criteria for solid waste landfills or disposal sites.

Date of Government Version: 12/14/2020 Date Data Arrived at EDR: 12/14/2020 Date Made Active in Reports: 03/05/2021

Number of Days to Update: 81

Source: Department of Environmental Quality

Telephone: 225-219-3181 Last EDR Contact: 06/02/2021

Next Scheduled EDR Contact: 09/20/2021 Data Release Frequency: Annually

DEBRIS: LDEQ Approved Debris Sites

A listing of LDEQ Approved Debris Sites where hurricane debris is dumped.

Date of Government Version: 03/09/2021 Date Data Arrived at EDR: 03/10/2021 Date Made Active in Reports: 05/26/2021

Number of Days to Update: 77

Source: Department of Environmental Quality

Telephone: 225-219-3953 Last EDR Contact: 06/07/2021

Next Scheduled EDR Contact: 09/20/2021 Data Release Frequency: Varies

HIST DEBRIS: LDEQ Approved Debris Sites

A listing of LDEQ Approved Debris Sites where hurricane debris is dumped.

Date of Government Version: 02/07/2007 Date Data Arrived at EDR: 11/14/2008 Date Made Active in Reports: 11/21/2008

Number of Days to Update: 7

Source: Department of Environmental Quality

Telephone: 225-219-3070 Last EDR Contact: 03/23/2009

Next Scheduled EDR Contact: 06/22/2009 Data Release Frequency: No Update Planned

State and tribal leaking storage tank lists

LUST: Leaking Underground Storage Tanks

Leaking Underground Storage Tank Incident Reports. LUST records contain an inventory of reported leaking underground storage tank incidents. Not all states maintain these records, and the information stored varies by state.

Date of Government Version: 04/08/2021 Date Data Arrived at EDR: 04/09/2021 Date Made Active in Reports: 06/25/2021

Number of Days to Update: 77

Source: Department of Environmental Quality

Telephone: 225-219-3181 Last EDR Contact: 06/28/2021

Next Scheduled EDR Contact: 10/25/2021 Data Release Frequency: Quarterly

INDIAN LUST R1: Leaking Underground Storage Tanks on Indian Land
A listing of leaking underground storage tank locations on Indian Land.

Date of Government Version: 10/01/2020 Date Data Arrived at EDR: 12/16/2020 Date Made Active in Reports: 03/12/2021

Number of Days to Update: 86

Source: EPA Region 1 Telephone: 617-918-1313 Last EDR Contact: 06/11/2021

Next Scheduled EDR Contact: 11/01/2021 Data Release Frequency: Varies

INDIAN LUST R6: Leaking Underground Storage Tanks on Indian Land

LUSTs on Indian land in New Mexico and Oklahoma.

Date of Government Version: 04/08/2020 Date Data Arrived at EDR: 05/20/2020 Date Made Active in Reports: 08/12/2020

Number of Days to Update: 84

Source: EPA Region 6 Telephone: 214-665-6597 Last EDR Contact: 06/11/2021

Next Scheduled EDR Contact: 11/01/2021 Data Release Frequency: Varies

INDIAN LUST R4: Leaking Underground Storage Tanks on Indian Land LUSTs on Indian land in Florida, Mississippi and North Carolina.

Date of Government Version: 10/02/2020 Date Data Arrived at EDR: 12/18/2020 Date Made Active in Reports: 03/12/2021

Number of Days to Update: 84

Source: EPA Region 4 Telephone: 404-562-8677 Last EDR Contact: 06/17/2021

Next Scheduled EDR Contact: 11/01/2021 Data Release Frequency: Varies

INDIAN LUST R8: Leaking Underground Storage Tanks on Indian Land

LUSTs on Indian land in Colorado, Montana, North Dakota, South Dakota, Utah and Wyoming.

Date of Government Version: 10/09/2020 Date Data Arrived at EDR: 12/16/2020 Date Made Active in Reports: 03/12/2021

Number of Days to Update: 86

Source: EPA Region 8 Telephone: 303-312-6271 Last EDR Contact: 06/11/2021

Next Scheduled EDR Contact: 11/01/2021 Data Release Frequency: Varies

INDIAN LUST R9: Leaking Underground Storage Tanks on Indian Land LUSTs on Indian land in Arizona, California, New Mexico and Nevada

Date of Government Version: 10/01/2020 Date Data Arrived at EDR: 12/16/2020 Date Made Active in Reports: 03/12/2021

Number of Days to Update: 86

Source: Environmental Protection Agency

Telephone: 415-972-3372 Last EDR Contact: 06/11/2021

Next Scheduled EDR Contact: 11/01/2021 Data Release Frequency: Varies

INDIAN LUST R10: Leaking Underground Storage Tanks on Indian Land LUSTs on Indian land in Alaska, Idaho, Oregon and Washington.

Date of Government Version: 11/12/2020 Date Data Arrived at EDR: 12/16/2020 Date Made Active in Reports: 03/12/2021

Number of Days to Update: 86

Source: EPA Region 10 Telephone: 206-553-2857 Last EDR Contact: 06/11/2021

Next Scheduled EDR Contact: 11/01/2021 Data Release Frequency: Varies

INDIAN LUST R5: Leaking Underground Storage Tanks on Indian Land

Leaking underground storage tanks located on Indian Land in Michigan, Minnesota and Wisconsin.

Date of Government Version: 10/07/2020 Date Data Arrived at EDR: 12/16/2020 Date Made Active in Reports: 03/12/2021

Number of Days to Update: 86

Source: EPA, Region 5 Telephone: 312-886-7439 Last EDR Contact: 06/11/2021

Next Scheduled EDR Contact: 11/01/2021 Data Release Frequency: Varies

INDIAN LUST R7: Leaking Underground Storage Tanks on Indian Land

LUSTs on Indian land in Iowa, Kansas, and Nebraska

Date of Government Version: 09/30/2020 Date Data Arrived at EDR: 12/22/2020 Date Made Active in Reports: 03/12/2021

Number of Days to Update: 80

Source: EPA Region 7 Telephone: 913-551-7003 Last EDR Contact: 06/11/2021

Next Scheduled EDR Contact: 11/01/2021

Data Release Frequency: Varies

HIST LUST: Underground Storage Tank Case History Incidents

This listing includes detailed information for Leaking Underground Storage Tanks reported through November 1999. It is no longer updated. Current LUST incidents, without detail, can be found in the Leaking Underground Storage

Tank Database

Date of Government Version: 11/01/1999 Date Data Arrived at EDR: 02/16/2000 Date Made Active in Reports: 05/01/2000

Number of Days to Update: 75

Source: Department of Environmental Quality

Telephone: N/A

Last EDR Contact: 12/04/2001 Next Scheduled EDR Contact: N/A

Data Release Frequency: No Update Planned

State and tribal registered storage tank lists

FEMA UST: Underground Storage Tank Listing

A listing of all FEMA owned underground storage tanks.

Date of Government Version: 01/29/2021 Date Data Arrived at EDR: 02/17/2021 Date Made Active in Reports: 03/22/2021

Number of Days to Update: 33

Source: FEMA

Telephone: 202-646-5797 Last EDR Contact: 06/29/2021

Next Scheduled EDR Contact: 10/18/2021 Data Release Frequency: Varies

UST: Louisiana Underground Storage Tank Database

Registered Underground Storage Tanks. UST's are regulated under Subtitle I of the Resource Conservation and Recovery Act (RCRA) and must be registered with the state department responsible for administering the UST program. Available information varies by state program.

Date of Government Version: 04/08/2021 Date Data Arrived at EDR: 04/09/2021 Date Made Active in Reports: 06/25/2021

Number of Days to Update: 77

Source: Department of Environmental Quality

Telephone: 225-219-3181 Last EDR Contact: 07/07/2021

Next Scheduled EDR Contact: 10/25/2021 Data Release Frequency: Quarterly

INDIAN UST R7: Underground Storage Tanks on Indian Land

The Indian Underground Storage Tank (UST) database provides information about underground storage tanks on Indian land in EPA Region 7 (Iowa, Kansas, Missouri, Nebraska, and 9 Tribal Nations).

Date of Government Version: 09/30/2020 Date Data Arrived at EDR: 12/22/2020 Date Made Active in Reports: 03/12/2021

Number of Days to Update: 80

Source: EPA Region 7 Telephone: 913-551-7003 Last EDR Contact: 06/11/2021

Next Scheduled EDR Contact: 11/01/2021 Data Release Frequency: Varies

INDIAN UST R10: Underground Storage Tanks on Indian Land

The Indian Underground Storage Tank (UST) database provides information about underground storage tanks on Indian land in EPA Region 10 (Alaska, Idaho, Oregon, Washington, and Tribal Nations).

Date of Government Version: 11/12/2020 Date Data Arrived at EDR: 12/16/2020 Date Made Active in Reports: 03/12/2021

Number of Days to Update: 86

Source: EPA Region 10 Telephone: 206-553-2857 Last EDR Contact: 06/11/2021

Next Scheduled EDR Contact: 11/01/2021 Data Release Frequency: Varies

INDIAN UST R1: Underground Storage Tanks on Indian Land

The Indian Underground Storage Tank (UST) database provides information about underground storage tanks on Indian land in EPA Region 1 (Connecticut, Maine, Massachusetts, New Hampshire, Rhode Island, Vermont and ten Tribal Nations).

Date of Government Version: 10/01/2020 Date Data Arrived at EDR: 12/16/2020 Date Made Active in Reports: 03/12/2021

Number of Days to Update: 86

Source: EPA, Region 1 Telephone: 617-918-1313 Last EDR Contact: 06/11/2021

Next Scheduled EDR Contact: 11/01/2021 Data Release Frequency: Varies

INDIAN UST R6: Underground Storage Tanks on Indian Land

The Indian Underground Storage Tank (UST) database provides information about underground storage tanks on Indian land in EPA Region 6 (Louisiana, Arkansas, Oklahoma, New Mexico, Texas and 65 Tribes).

Date of Government Version: 04/08/2020 Date Data Arrived at EDR: 05/20/2020 Date Made Active in Reports: 08/12/2020

Number of Days to Update: 84

Source: EPA Region 6 Telephone: 214-665-7591 Last EDR Contact: 06/11/2021

Next Scheduled EDR Contact: 11/01/2021 Data Release Frequency: Varies

INDIAN UST R5: Underground Storage Tanks on Indian Land

The Indian Underground Storage Tank (UST) database provides information about underground storage tanks on Indian land in EPA Region 5 (Michigan, Minnesota and Wisconsin and Tribal Nations).

Date of Government Version: 10/07/2020 Date Data Arrived at EDR: 12/16/2020 Date Made Active in Reports: 03/12/2021

Number of Days to Update: 86

Source: EPA Region 5 Telephone: 312-886-6136 Last EDR Contact: 06/11/2021

Next Scheduled EDR Contact: 11/01/2021 Data Release Frequency: Varies

INDIAN UST R4: Underground Storage Tanks on Indian Land

The Indian Underground Storage Tank (UST) database provides information about underground storage tanks on Indian land in EPA Region 4 (Alabama, Florida, Georgia, Kentucky, Mississippi, North Carolina, South Carolina, Tennessee and Tribal Nations)

Date of Government Version: 10/02/2020 Date Data Arrived at EDR: 12/18/2020 Date Made Active in Reports: 03/12/2021

Number of Days to Update: 84

Source: EPA Region 4 Telephone: 404-562-9424 Last EDR Contact: 06/17/2021

Next Scheduled EDR Contact: 11/01/2021 Data Release Frequency: Varies

INDIAN UST R9: Underground Storage Tanks on Indian Land

The Indian Underground Storage Tank (UST) database provides information about underground storage tanks on Indian land in EPA Region 9 (Arizona, California, Hawaii, Nevada, the Pacific Islands, and Tribal Nations).

Date of Government Version: 10/01/2020 Date Data Arrived at EDR: 12/16/2020 Date Made Active in Reports: 03/12/2021

Number of Days to Update: 86

Source: EPA Region 9 Telephone: 415-972-3368 Last EDR Contact: 06/11/2021

Next Scheduled EDR Contact: 11/01/2021 Data Release Frequency: Varies

INDIAN UST R8: Underground Storage Tanks on Indian Land

The Indian Underground Storage Tank (UST) database provides information about underground storage tanks on Indian land in EPA Region 8 (Colorado, Montana, North Dakota, South Dakota, Utah, Wyoming and 27 Tribal Nations).

Date of Government Version: 10/09/2020 Date Data Arrived at EDR: 12/16/2020 Date Made Active in Reports: 03/12/2021

Number of Days to Update: 86

Source: EPA Region 8 Telephone: 303-312-6137 Last EDR Contact: 06/11/2021

Next Scheduled EDR Contact: 11/01/2021 Data Release Frequency: Varies

State and tribal institutional control / engineering control registries

AUL: Listing of Institutional and/or Enginnering Controls

A notice of contamination (nature and levels of contaminants) and restriction of property to non-residential use are placed in the conveyance records for the property.

Date of Government Version: 03/18/2021 Date Data Arrived at EDR: 03/19/2021 Date Made Active in Reports: 03/22/2021

Number of Days to Update: 3

Source: Department of Environmental Quality

Telephone: 225-219-3168 Last EDR Contact: 06/29/2021

Next Scheduled EDR Contact: 10/18/2021 Data Release Frequency: Varies

State and tribal voluntary cleanup sites

INDIAN VCP R1: Voluntary Cleanup Priority Listing

A listing of voluntary cleanup priority sites located on Indian Land located in Region 1.

Date of Government Version: 07/27/2015 Date Data Arrived at EDR: 09/29/2015 Date Made Active in Reports: 02/18/2016

Number of Days to Update: 142

Source: EPA, Region 1 Telephone: 617-918-1102 Last EDR Contact: 06/15/2021

Next Scheduled EDR Contact: 10/04/2021 Data Release Frequency: No Update Planned

INDIAN VCP R7: Voluntary Cleanup Priority Lisitng

A listing of voluntary cleanup priority sites located on Indian Land located in Region 7.

Date of Government Version: 03/20/2008 Date Data Arrived at EDR: 04/22/2008 Date Made Active in Reports: 05/19/2008

Number of Days to Update: 27

Source: EPA, Region 7 Telephone: 913-551-7365 Last EDR Contact: 07/08/2021

Next Scheduled EDR Contact: 07/20/2009 Data Release Frequency: No Update Planned

VCP: Voluntary Remediation Program Sites

Sites that have entered the Department of Environmental Quality's Voluntary Remediation Program

Date of Government Version: 04/12/2021 Date Data Arrived at EDR: 04/13/2021 Date Made Active in Reports: 06/30/2021

Number of Days to Update: 78

Source: Department of Environmental Quality

Telephone: 225-219-3181 Last EDR Contact: 07/13/2021

Next Scheduled EDR Contact: 10/25/2021 Data Release Frequency: Quarterly

State and tribal Brownfields sites

BROWNFIELDS: Brownfields Inventory

Brownfields are abandoned, idled, or underused industrial or commercial real property, the expansion, redevelopment or reuse of which may be complicated by the presence of or potential presence of a hazardous substance, pollutant, or contaminant.

Date of Government Version: 04/08/2021 Date Data Arrived at EDR: 04/09/2021 Date Made Active in Reports: 06/25/2021

Number of Days to Update: 77

Source: Department of Environmental Quality

Telephone: 225-219-3167 Last EDR Contact: 06/28/2021

Next Scheduled EDR Contact: 10/25/2021 Data Release Frequency: Quarterly

ADDITIONAL ENVIRONMENTAL RECORDS

Local Brownfield lists

US BROWNFIELDS: A Listing of Brownfields Sites

Brownfields are real property, the expansion, redevelopment, or reuse of which may be complicated by the presence or potential presence of a hazardous substance, pollutant, or contaminant. Cleaning up and reinvesting in these properties takes development pressures off of undeveloped, open land, and both improves and protects the environment. Assessment, Cleanup and Redevelopment Exchange System (ACRES) stores information reported by EPA Brownfields grant recipients on brownfields properties assessed or cleaned up with grant funding as well as information on Targeted Brownfields Assessments performed by EPA Regions. A listing of ACRES Brownfield sites is obtained from Cleanups in My Community. Cleanups in My Community provides information on Brownfields properties for which information is reported back to EPA, as well as areas served by Brownfields grant programs.

Date of Government Version: 03/15/2021 Date Data Arrived at EDR: 03/16/2021 Date Made Active in Reports: 06/10/2021

Number of Days to Update: 86

Source: Environmental Protection Agency Telephone: 202-566-2777

Last EDR Contact: 06/10/2021

Next Scheduled EDR Contact: 09/27/2021 Data Release Frequency: Semi-Annually

Local Lists of Landfill / Solid Waste Disposal Sites

SWRCY: Recycling Directory
A listing of recycling facilities.

Date of Government Version: 03/24/2021 Date Data Arrived at EDR: 03/25/2021 Date Made Active in Reports: 06/16/2021

Number of Days to Update: 83

Source: Department of Environmental Quality

Telephone: 225-219-3181 Last EDR Contact: 06/15/2021

Next Scheduled EDR Contact: 10/04/2021 Data Release Frequency: Varies

INDIAN ODI: Report on the Status of Open Dumps on Indian Lands

Location of open dumps on Indian land.

Date of Government Version: 12/31/1998 Date Data Arrived at EDR: 12/03/2007 Date Made Active in Reports: 01/24/2008

Number of Days to Update: 52

Source: Environmental Protection Agency

Telephone: 703-308-8245 Last EDR Contact: 07/20/2021

Next Scheduled EDR Contact: 11/08/2021 Data Release Frequency: No Update Planned

ODI: Open Dump Inventory

An open dump is defined as a disposal facility that does not comply with one or more of the Part 257 or Part 258 Subtitle D Criteria.

Date of Government Version: 06/30/1985 Date Data Arrived at EDR: 08/09/2004 Date Made Active in Reports: 09/17/2004

Number of Days to Update: 39

Source: Environmental Protection Agency

Telephone: 800-424-9346 Last EDR Contact: 06/09/2004 Next Scheduled EDR Contact: N/A

Data Release Frequency: No Update Planned

DEBRIS REGION 9: Torres Martinez Reservation Illegal Dump Site Locations

A listing of illegal dump sites location on the Torres Martinez Indian Reservation located in eastern Riverside County and northern Imperial County, California.

Date of Government Version: 01/12/2009 Date Data Arrived at EDR: 05/07/2009 Date Made Active in Reports: 09/21/2009

Number of Days to Update: 137

Source: EPA, Region 9 Telephone: 415-947-4219 Last EDR Contact: 07/13/2021

Next Scheduled EDR Contact: 11/01/2021 Data Release Frequency: No Update Planned

IHS OPEN DUMPS: Open Dumps on Indian Land

A listing of all open dumps located on Indian Land in the United States

Date of Government Version: 04/01/2014 Date Data Arrived at EDR: 08/06/2014 Date Made Active in Reports: 01/29/2015

Telephone: 301-443-1452 Last EDR Contact: 07/20/2021

Number of Days to Update: 176

Next Scheduled EDR Contact: 11/08/2021 Data Release Frequency: Varies

Source: Department of Health & Human Serivces, Indian Health Service

Local Lists of Hazardous waste / Contaminated Sites

US HIST CDL: National Clandestine Laboratory Register

A listing of clandestine drug lab locations that have been removed from the DEAs National Clandestine Laboratory Register.

Date of Government Version: 12/07/2020 Date Data Arrived at EDR: 12/09/2020 Date Made Active in Reports: 03/02/2021

Source: Drug Enforcement Administration

Telephone: 202-307-1000 Last EDR Contact: 05/22/2021

Number of Days to Update: 83

Next Scheduled EDR Contact: 09/06/2021 Data Release Frequency: No Update Planned

CDL: Clandestine Drug Lab

A list of residential real properties that have been reported as potentially contaminated.

Date of Government Version: 02/23/2021 Date Data Arrived at EDR: 02/24/2021 Date Made Active in Reports: 05/17/2021 Source: Department of Environmental Quality Telephone: 225-219-5337

Number of Days to Update: 82

Last EDR Contact: 05/25/2021 Next Scheduled EDR Contact: 09/06/2021 Data Release Frequency: Semi-Annually

DEL SHWS: Deleted Potential & Confirmed Sites

A listing of sites removed from the Potential and Confirmed Listing.

Date of Government Version: 04/08/2021 Date Data Arrived at EDR: 04/09/2021

Source: Department of Environmental Quality

Date Made Active in Reports: 06/25/2021

Telephone: 225-219-3168 Last EDR Contact: 06/28/2021

Number of Days to Update: 77

Next Scheduled EDR Contact: 10/25/2021 Data Release Frequency: Quarterly

US CDL: Clandestine Drug Labs

A listing of clandestine drug lab locations. The U.S. Department of Justice ("the Department") provides this web site as a public service. It contains addresses of some locations where law enforcement agencies reported they found chemicals or other items that indicated the presence of either clandestine drug laboratories or dumpsites. In most cases, the source of the entries is not the Department, and the Department has not verified the entry and does not guarantee its accuracy. Members of the public must verify the accuracy of all entries by, for example, contacting local law enforcement and local health departments.

Date of Government Version: 12/07/2020 Date Data Arrived at EDR: 12/09/2020 Date Made Active in Reports: 03/02/2021 Source: Drug Enforcement Administration

Telephone: 202-307-1000 Last EDR Contact: 05/18/2021

Number of Days to Update: 83

Next Scheduled EDR Contact: 09/06/2021 Data Release Frequency: Quarterly

PFAS: Per- and Polyfluoroalkyl Substances (PFAS) Data

Site locations where pfas contamination, that have impacted to soil and groundwater have been confirmed.

Date of Government Version: 04/28/2021 Date Data Arrived at EDR: 04/29/2021

Telephone: 225-219-3168

Date Made Active in Reports: 07/16/2021

Last EDR Contact: 04/28/2021

Number of Days to Update: 78

Next Scheduled EDR Contact: 08/16/2021

Source: Department of Environmental Quality

Data Release Frequency: Varies

Local Land Records

LIENS: Environmental Liens

An Environmental Lien is a charge, security, or encumbrance upon title to a property to secure the payment of a cost, damage, debt, obligation, or duty arising out of response actions, cleanup, or other remediation of hazardous substances or petroleum products upon a property, including (but not limited to) liens imposed pursuant to CERCLA 42 USC ? 9607(1) and similar state or local laws. In other words: a lien placed upon a property's title due to an environmental condition.

Date of Government Version: 04/08/2021 Date Data Arrived at EDR: 04/08/2021 Date Made Active in Reports: 06/25/2021

Number of Days to Update: 78

Source: Department of Environmental Quality

Telephone: N/A

Last EDR Contact: 07/07/2021

Next Scheduled EDR Contact: 10/25/2021 Data Release Frequency: Varies

LIENS 2: CERCLA Lien Information

A Federal CERCLA ('Superfund') lien can exist by operation of law at any site or property at which EPA has spent Superfund monies. These monies are spent to investigate and address releases and threatened releases of contamination. CERCLIS provides information as to the identity of these sites and properties.

Date of Government Version: 04/27/2021 Date Data Arrived at EDR: 05/03/2021 Date Made Active in Reports: 05/19/2021

Number of Days to Update: 16

Source: Environmental Protection Agency

Telephone: 202-564-6023 Last EDR Contact: 06/29/2021

Next Scheduled EDR Contact: 10/11/2021 Data Release Frequency: Semi-Annually

Records of Emergency Release Reports

HMIRS: Hazardous Materials Information Reporting System

Hazardous Materials Incident Report System. HMIRS contains hazardous material spill incidents reported to DOT.

Date of Government Version: 03/22/2021 Date Data Arrived at EDR: 03/24/2021 Date Made Active in Reports: 06/17/2021

Number of Days to Update: 85

Source: U.S. Department of Transportation

Telephone: 202-366-4555 Last EDR Contact: 06/17/2021

Next Scheduled EDR Contact: 10/04/2021 Data Release Frequency: Quarterly

SPILLS: Emergency Response Section Incidents

Spills and/or releases, to land, reported to the Emergency Response Section.

Date of Government Version: 02/12/2021 Date Data Arrived at EDR: 02/12/2021 Date Made Active in Reports: 05/06/2021

Number of Days to Update: 83

Source: Department of Environmental Quality

Telephone: 225-219-3620 Last EDR Contact: 05/05/2021

Next Scheduled EDR Contact: 08/23/2021 Data Release Frequency: Varies

SPILLS 90: SPILLS90 data from FirstSearch

Spills 90 includes those spill and release records available exclusively from FirstSearch databases. Typically, they may include chemical, oil and/or hazardous substance spills recorded after 1990. Duplicate records that are already included in EDR incident and release records are not included in Spills 90.

Date of Government Version: 10/30/2012 Date Data Arrived at EDR: 01/03/2013 Date Made Active in Reports: 03/07/2013

Number of Days to Update: 63

Source: FirstSearch Telephone: N/A

Last EDR Contact: 01/03/2013 Next Scheduled EDR Contact: N/A

Data Release Frequency: No Update Planned

Other Ascertainable Records

RCRA NonGen / NLR: RCRA - Non Generators / No Longer Regulated

RCRAInfo is EPA's comprehensive information system, providing access to data supporting the Resource Conservation and Recovery Act (RCRA) of 1976 and the Hazardous and Solid Waste Amendments (HSWA) of 1984. The database includes selective information on sites which generate, transport, store, treat and/or dispose of hazardous waste as defined by the Resource Conservation and Recovery Act (RCRA). Non-Generators do not presently generate hazardous waste.

Date of Government Version: 03/22/2021 Date Data Arrived at EDR: 03/23/2021 Date Made Active in Reports: 05/19/2021

Number of Days to Update: 57

Source: Environmental Protection Agency

Telephone: 214-665-6444 Last EDR Contact: 06/21/2021

Next Scheduled EDR Contact: 10/04/2021 Data Release Frequency: Quarterly

FUDS: Formerly Used Defense Sites

The listing includes locations of Formerly Used Defense Sites properties where the US Army Corps of Engineers is actively working or will take necessary cleanup actions.

Date of Government Version: 02/11/2021 Date Data Arrived at EDR: 02/17/2021 Date Made Active in Reports: 04/05/2021

Number of Days to Update: 47

Source: U.S. Army Corps of Engineers

Telephone: 202-528-4285 Last EDR Contact: 05/18/2021

Next Scheduled EDR Contact: 08/30/2021 Data Release Frequency: Varies

DOD: Department of Defense Sites

This data set consists of federally owned or administered lands, administered by the Department of Defense, that have any area equal to or greater than 640 acres of the United States, Puerto Rico, and the U.S. Virgin Islands.

Date of Government Version: 12/31/2005 Date Data Arrived at EDR: 11/10/2006 Date Made Active in Reports: 01/11/2007

Number of Days to Update: 62

Source: USGS

Telephone: 888-275-8747 Last EDR Contact: 07/13/2021

Next Scheduled EDR Contact: 10/25/2021 Data Release Frequency: Varies

FEDLAND: Federal and Indian Lands

Federally and Indian administrated lands of the United States. Lands included are administrated by: Army Corps of Engineers, Bureau of Reclamation, National Wild and Scenic River, National Wildlife Refuge, Public Domain Land, Wilderness, Wilderness Study Area, Wildlife Management Area, Bureau of Indian Affairs, Bureau of Land Management, Department of Justice, Forest Service, Fish and Wildlife Service, National Park Service.

Date of Government Version: 04/02/2018 Date Data Arrived at EDR: 04/11/2018 Date Made Active in Reports: 11/06/2019

Number of Days to Update: 574

Source: U.S. Geological Survey Telephone: 888-275-8747 Last EDR Contact: 07/09/2021

Next Scheduled EDR Contact: 10/18/2021

Data Release Frequency: N/A

SCRD DRYCLEANERS: State Coalition for Remediation of Drycleaners Listing

The State Coalition for Remediation of Drycleaners was established in 1998, with support from the U.S. EPA Office of Superfund Remediation and Technology Innovation. It is comprised of representatives of states with established drycleaner remediation programs. Currently the member states are Alabama, Connecticut, Florida, Illinois, Kansas, Minnesota, Missouri, North Carolina, Oregon, South Carolina, Tennessee, Texas, and Wisconsin.

Date of Government Version: 01/01/2017 Date Data Arrived at EDR: 02/03/2017 Date Made Active in Reports: 04/07/2017

Number of Days to Update: 63

Source: Environmental Protection Agency

Telephone: 615-532-8599 Last EDR Contact: 05/18/2021

Next Scheduled EDR Contact: 08/23/2021

Data Release Frequency: Varies

US FIN ASSUR: Financial Assurance Information

All owners and operators of facilities that treat, store, or dispose of hazardous waste are required to provide proof that they will have sufficient funds to pay for the clean up, closure, and post-closure care of their facilities.

Date of Government Version: 03/22/2021 Date Data Arrived at EDR: 03/23/2021 Date Made Active in Reports: 06/17/2021

Number of Days to Update: 86

Source: Environmental Protection Agency

Telephone: 202-566-1917 Last EDR Contact: 06/21/2021

Next Scheduled EDR Contact: 10/04/2021 Data Release Frequency: Quarterly

EPA WATCH LIST: EPA WATCH LIST

EPA maintains a "Watch List" to facilitate dialogue between EPA, state and local environmental agencies on enforcement matters relating to facilities with alleged violations identified as either significant or high priority. Being on the Watch List does not mean that the facility has actually violated the law only that an investigation by EPA or a state or local environmental agency has led those organizations to allege that an unproven violation has in fact occurred. Being on the Watch List does not represent a higher level of concern regarding the alleged violations that were detected, but instead indicates cases requiring additional dialogue between EPA, state and local agencies - primarily because of the length of time the alleged violation has gone unaddressed or unresolved.

Date of Government Version: 08/30/2013 Date Data Arrived at EDR: 03/21/2014 Date Made Active in Reports: 06/17/2014

Number of Days to Update: 88

Source: Environmental Protection Agency

Telephone: 617-520-3000 Last EDR Contact: 04/30/2021

Next Scheduled EDR Contact: 08/16/2021 Data Release Frequency: No Update Planned

2020 COR ACTION: 2020 Corrective Action Program List

The EPA has set ambitious goals for the RCRA Corrective Action program by creating the 2020 Corrective Action Universe. This RCRA cleanup baseline includes facilities expected to need corrective action. The 2020 universe contains a wide variety of sites. Some properties are heavily contaminated while others were contaminated but have since been cleaned up. Still others have not been fully investigated yet, and may require little or no remediation. Inclusion in the 2020 Universe does not necessarily imply failure on the part of a facility to meet its RCRA obligations.

Date of Government Version: 09/30/2017
Date Data Arrived at EDR: 05/08/2018
Date Made Active in Reports: 07/20/2018

Number of Days to Update: 73

Source: Environmental Protection Agency

Telephone: 703-308-4044 Last EDR Contact: 05/07/2021

Next Scheduled EDR Contact: 08/16/2021 Data Release Frequency: Varies

TSCA: Toxic Substances Control Act

Toxic Substances Control Act. TSCA identifies manufacturers and importers of chemical substances included on the TSCA Chemical Substance Inventory list. It includes data on the production volume of these substances by plant site.

Date of Government Version: 12/31/2016 Date Data Arrived at EDR: 06/17/2020 Date Made Active in Reports: 09/10/2020

Number of Days to Update: 85

Source: EPA

Telephone: 202-260-5521 Last EDR Contact: 06/17/2021

Next Scheduled EDR Contact: 09/27/2021 Data Release Frequency: Every 4 Years

TRIS: Toxic Chemical Release Inventory System

Toxic Release Inventory System. TRIS identifies facilities which release toxic chemicals to the air, water and land in reportable quantities under SARA Title III Section 313.

Date of Government Version: 12/31/2018 Date Data Arrived at EDR: 08/14/2020 Date Made Active in Reports: 11/04/2020

Number of Days to Update: 82

Source: EPA

Telephone: 202-566-0250 Last EDR Contact: 05/17/2021

Next Scheduled EDR Contact: 08/30/2021 Data Release Frequency: Annually

SSTS: Section 7 Tracking Systems

Section 7 of the Federal Insecticide, Fungicide and Rodenticide Act, as amended (92 Stat. 829) requires all registered pesticide-producing establishments to submit a report to the Environmental Protection Agency by March 1st each year. Each establishment must report the types and amounts of pesticides, active ingredients and devices being produced, and those having been produced and sold or distributed in the past year.

Date of Government Version: 04/19/2021 Date Data Arrived at EDR: 04/20/2021 Date Made Active in Reports: 07/16/2021

Number of Days to Update: 87

Source: EPA

Telephone: 202-564-4203 Last EDR Contact: 07/19/2021

Next Scheduled EDR Contact: 11/01/2021 Data Release Frequency: Annually

ROD: Records Of Decision

Record of Decision. ROD documents mandate a permanent remedy at an NPL (Superfund) site containing technical and health information to aid in the cleanup.

Date of Government Version: 04/27/2021 Date Data Arrived at EDR: 05/03/2021 Date Made Active in Reports: 05/19/2021

Number of Days to Update: 16

Source: EPA

Telephone: 703-416-0223 Last EDR Contact: 06/29/2021

Next Scheduled EDR Contact: 09/13/2021 Data Release Frequency: Annually

RMP: Risk Management Plans

When Congress passed the Clean Air Act Amendments of 1990, it required EPA to publish regulations and guidance for chemical accident prevention at facilities using extremely hazardous substances. The Risk Management Program Rule (RMP Rule) was written to implement Section 112(r) of these amendments. The rule, which built upon existing industry codes and standards, requires companies of all sizes that use certain flammable and toxic substances to develop a Risk Management Program, which includes a(n): Hazard assessment that details the potential effects of an accidental release, an accident history of the last five years, and an evaluation of worst-case and alternative accidental releases; Prevention program that includes safety precautions and maintenance, monitoring, and employee training measures; and Emergency response program that spells out emergency health care, employee training measures and procedures for informing the public and response agencies (e.g the fire department) should an accident occur.

Date of Government Version: 01/22/2021 Date Data Arrived at EDR: 02/18/2021 Date Made Active in Reports: 05/11/2021

Number of Days to Update: 82

Source: Environmental Protection Agency

Telephone: 202-564-8600 Last EDR Contact: 07/14/2021

Next Scheduled EDR Contact: 11/01/2021 Data Release Frequency: Varies

RAATS: RCRA Administrative Action Tracking System

RCRA Administration Action Tracking System. RAATS contains records based on enforcement actions issued under RCRA pertaining to major violators and includes administrative and civil actions brought by the EPA. For administration actions after September 30, 1995, data entry in the RAATS database was discontinued. EPA will retain a copy of the database for historical records. It was necessary to terminate RAATS because a decrease in agency resources made it impossible to continue to update the information contained in the database.

Date of Government Version: 04/17/1995 Date Data Arrived at EDR: 07/03/1995 Date Made Active in Reports: 08/07/1995

Number of Days to Update: 35

Source: EPA

Telephone: 202-564-4104 Last EDR Contact: 06/02/2008

Next Scheduled EDR Contact: 09/01/2008 Data Release Frequency: No Update Planned

PRP: Potentially Responsible Parties

A listing of verified Potentially Responsible Parties

Date of Government Version: 12/30/2020 Date Data Arrived at EDR: 01/14/2021 Date Made Active in Reports: 03/05/2021

Number of Days to Update: 50

Source: EPA

Telephone: 202-564-6023 Last EDR Contact: 06/29/2021

Next Scheduled EDR Contact: 08/16/2021 Data Release Frequency: Quarterly

PADS: PCB Activity Database System

PCB Activity Database. PADS Identifies generators, transporters, commercial storers and/or brokers and disposers of PCB's who are required to notify the EPA of such activities.

Date of Government Version: 11/19/2020 Date Data Arrived at EDR: 01/08/2021 Date Made Active in Reports: 03/22/2021

Number of Days to Update: 73

Source: EPA

Telephone: 202-566-0500 Last EDR Contact: 07/09/2021

Next Scheduled EDR Contact: 10/18/2021 Data Release Frequency: Annually

ICIS: Integrated Compliance Information System

The Integrated Compliance Information System (ICIS) supports the information needs of the national enforcement and compliance program as well as the unique needs of the National Pollutant Discharge Elimination System (NPDES) program.

Date of Government Version: 11/18/2016 Date Data Arrived at EDR: 11/23/2016 Date Made Active in Reports: 02/10/2017

Number of Days to Update: 79

Source: Environmental Protection Agency

Telephone: 202-564-2501 Last EDR Contact: 06/29/2021

Next Scheduled EDR Contact: 10/18/2021 Data Release Frequency: No Update Planned

FTTS: FIFRA/ TSCA Tracking System - FIFRA (Federal Insecticide, Fungicide, & Rodenticide Act)/TSCA (Toxic Substances Control Act)

FTTS tracks administrative cases and pesticide enforcement actions and compliance activities related to FIFRA, TSCA and EPCRA (Emergency Planning and Community Right-to-Know Act). To maintain currency, EDR contacts the Agency on a quarterly basis.

Date of Government Version: 04/09/2009 Date Data Arrived at EDR: 04/16/2009 Date Made Active in Reports: 05/11/2009

Number of Days to Update: 25

Source: EPA/Office of Prevention, Pesticides and Toxic Substances

Telephone: 202-566-1667 Last EDR Contact: 08/18/2017

Next Scheduled EDR Contact: 12/04/2017
Data Release Frequency: No Update Planned

FTTS INSP: FIFRA/ TSCA Tracking System - FIFRA (Federal Insecticide, Fungicide, & Rodenticide Act)/TSCA (Toxic Substances Control Act)
A listing of FIFRA/TSCA Tracking System (FTTS) inspections and enforcements.

Date of Government Version: 04/09/2009 Date Data Arrived at EDR: 04/16/2009 Date Made Active in Reports: 05/11/2009

Number of Days to Update: 25

Source: EPA

Telephone: 202-566-1667 Last EDR Contact: 08/18/2017

Next Scheduled EDR Contact: 12/04/2017 Data Release Frequency: No Update Planned

MLTS: Material Licensing Tracking System

MLTS is maintained by the Nuclear Regulatory Commission and contains a list of approximately 8,100 sites which possess or use radioactive materials and which are subject to NRC licensing requirements. To maintain currency, EDR contacts the Agency on a quarterly basis.

Date of Government Version: 03/08/2021 Date Data Arrived at EDR: 03/11/2021 Date Made Active in Reports: 05/11/2021

Number of Days to Update: 61

Source: Nuclear Regulatory Commission

Telephone: 301-415-7169 Last EDR Contact: 07/14/2021

Next Scheduled EDR Contact: 11/01/2021 Data Release Frequency: Quarterly

COAL ASH DOE: Steam-Electric Plant Operation Data

A listing of power plants that store ash in surface ponds.

Date of Government Version: 12/31/2019
Date Data Arrived at EDR: 12/01/2020
Date Made Active in Reports: 02/09/2021

Number of Days to Update: 70

Source: Department of Energy Telephone: 202-586-8719 Last EDR Contact: 05/27/2021

Next Scheduled EDR Contact: 09/13/2021 Data Release Frequency: Varies

COAL ASH EPA: Coal Combustion Residues Surface Impoundments List

A listing of coal combustion residues surface impoundments with high hazard potential ratings.

Date of Government Version: 01/12/2017 Date Data Arrived at EDR: 03/05/2019 Date Made Active in Reports: 11/11/2019

Number of Days to Update: 251

Source: Environmental Protection Agency

Telephone: N/A

Last EDR Contact: 05/27/2021

Next Scheduled EDR Contact: 09/13/2021 Data Release Frequency: Varies

PCB TRANSFORMER: PCB Transformer Registration Database

The database of PCB transformer registrations that includes all PCB registration submittals.

Date of Government Version: 09/13/2019 Date Data Arrived at EDR: 11/06/2019 Date Made Active in Reports: 02/10/2020

Number of Days to Update: 96

Source: Environmental Protection Agency

Telephone: 202-566-0517 Last EDR Contact: 05/07/2021

Next Scheduled EDR Contact: 08/16/2021 Data Release Frequency: Varies

RADINFO: Radiation Information Database

The Radiation Information Database (RADINFO) contains information about facilities that are regulated by U.S.

Environmental Protection Agency (EPA) regulations for radiation and radioactivity.

Date of Government Version: 07/01/2019 Date Data Arrived at EDR: 07/01/2019 Date Made Active in Reports: 09/23/2019

Number of Days to Update: 84

Source: Environmental Protection Agency

Telephone: 202-343-9775 Last EDR Contact: 06/22/2021

Next Scheduled EDR Contact: 10/11/2021 Data Release Frequency: No Update Planned

HIST FTTS: FIFRA/TSCA Tracking System Administrative Case Listing

A complete administrative case listing from the FIFRA/TSCA Tracking System (FTTS) for all ten EPA regions. The information was obtained from the National Compliance Database (NCDB). NCDB supports the implementation of FIFRA (Federal Insecticide, Fungicide, and Rodenticide Act) and TSCA (Toxic Substances Control Act). Some EPA regions are now closing out records. Because of that, and the fact that some EPA regions are not providing EPA Headquarters with updated records, it was decided to create a HIST FTTS database. It included records that may not be included in the newer FTTS database updates. This database is no longer updated.

Date of Government Version: 10/19/2006 Date Data Arrived at EDR: 03/01/2007 Date Made Active in Reports: 04/10/2007

Number of Days to Update: 40

Source: Environmental Protection Agency

Telephone: 202-564-2501 Last EDR Contact: 12/17/2007

Next Scheduled EDR Contact: 03/17/2008 Data Release Frequency: No Update Planned

HIST FTTS INSP: FIFRA/TSCA Tracking System Inspection & Enforcement Case Listing

A complete inspection and enforcement case listing from the FIFRA/TSCA Tracking System (FTTS) for all ten EPA regions. The information was obtained from the National Compliance Database (NCDB). NCDB supports the implementation of FIFRA (Federal Insecticide, Fungicide, and Rodenticide Act) and TSCA (Toxic Substances Control Act). Some EPA regions are now closing out records. Because of that, and the fact that some EPA regions are not providing EPA Headquarters with updated records, it was decided to create a HIST FTTS database. It included records that may not be included in the newer FTTS database updates. This database is no longer updated.

Date of Government Version: 10/19/2006 Date Data Arrived at EDR: 03/01/2007 Date Made Active in Reports: 04/10/2007

Number of Days to Update: 40

Source: Environmental Protection Agency

Telephone: 202-564-2501 Last EDR Contact: 12/17/2008

Next Scheduled EDR Contact: 03/17/2008 Data Release Frequency: No Update Planned

DOT OPS: Incident and Accident Data

Department of Transporation, Office of Pipeline Safety Incident and Accident data.

Date of Government Version: 01/02/2020 Date Data Arrived at EDR: 01/28/2020 Date Made Active in Reports: 04/17/2020

Number of Days to Update: 80

Source: Department of Transporation, Office of Pipeline Safety

Telephone: 202-366-4595 Last EDR Contact: 04/27/2021

Next Scheduled EDR Contact: 08/09/2021 Data Release Frequency: Quarterly

CONSENT: Superfund (CERCLA) Consent Decrees

Major legal settlements that establish responsibility and standards for cleanup at NPL (Superfund) sites. Released periodically by United States District Courts after settlement by parties to litigation matters.

Date of Government Version: 06/30/2021 Date Data Arrived at EDR: 07/14/2021 Date Made Active in Reports: 07/16/2021

Number of Days to Update: 2

Source: Department of Justice, Consent Decree Library

Telephone: Varies

Last EDR Contact: 07/02/2021

Next Scheduled EDR Contact: 10/18/2021 Data Release Frequency: Varies

BRS: Biennial Reporting System

The Biennial Reporting System is a national system administered by the EPA that collects data on the generation and management of hazardous waste. BRS captures detailed data from two groups: Large Quantity Generators (LQG) and Treatment, Storage, and Disposal Facilities.

Date of Government Version: 12/31/2017 Date Data Arrived at EDR: 06/22/2020 Date Made Active in Reports: 11/20/2020

Number of Days to Update: 151

Source: EPA/NTIS Telephone: 800-424-9346 Last EDR Contact: 06/21/2021

Next Scheduled EDR Contact: 10/04/2021 Data Release Frequency: Biennially

INDIAN RESERV: Indian Reservations

This map layer portrays Indian administered lands of the United States that have any area equal to or greater

than 640 acres.

Date of Government Version: 12/31/2014
Date Data Arrived at EDR: 07/14/2015
Date Made Active in Reports: 01/10/2017

Number of Days to Update: 546

Source: USGS

Telephone: 202-208-3710 Last EDR Contact: 07/02/2021

Next Scheduled EDR Contact: 10/18/2021 Data Release Frequency: Varies

FUSRAP: Formerly Utilized Sites Remedial Action Program

DOE established the Formerly Utilized Sites Remedial Action Program (FUSRAP) in 1974 to remediate sites where radioactive contamination remained from Manhattan Project and early U.S. Atomic Energy Commission (AEC) operations.

Date of Government Version: 08/08/2017 Date Data Arrived at EDR: 09/11/2018 Date Made Active in Reports: 09/14/2018

Number of Days to Update: 3

Source: Department of Energy Telephone: 202-586-3559 Last EDR Contact: 04/28/2021

Next Scheduled EDR Contact: 08/16/2021 Data Release Frequency: Varies

UMTRA: Uranium Mill Tailings Sites

Uranium ore was mined by private companies for federal government use in national defense programs. When the mills shut down, large piles of the sand-like material (mill tailings) remain after uranium has been extracted from the ore. Levels of human exposure to radioactive materials from the piles are low; however, in some cases tailings were used as construction materials before the potential health hazards of the tailings were recognized.

Date of Government Version: 08/30/2019 Date Data Arrived at EDR: 11/15/2019 Date Made Active in Reports: 01/28/2020

Number of Days to Update: 74

Source: Department of Energy Telephone: 505-845-0011 Last EDR Contact: 05/21/2021

Next Scheduled EDR Contact: 08/30/2021 Data Release Frequency: Varies

LEAD SMELTER 1: Lead Smelter Sites

A listing of former lead smelter site locations.

Date of Government Version: 04/27/2021 Date Data Arrived at EDR: 05/03/2021 Date Made Active in Reports: 05/19/2021

Number of Days to Update: 16

Source: Environmental Protection Agency

Telephone: 703-603-8787 Last EDR Contact: 06/29/2021

Next Scheduled EDR Contact: 10/11/2021 Data Release Frequency: Varies

LEAD SMELTER 2: Lead Smelter Sites

A list of several hundred sites in the U.S. where secondary lead smelting was done from 1931and 1964. These sites may pose a threat to public health through ingestion or inhalation of contaminated soil or dust

Date of Government Version: 04/05/2001 Date Data Arrived at EDR: 10/27/2010 Date Made Active in Reports: 12/02/2010

Number of Days to Update: 36

Source: American Journal of Public Health

Telephone: 703-305-6451 Last EDR Contact: 12/02/2009 Next Scheduled EDR Contact: N/A

Data Release Frequency: No Update Planned

US AIRS (AFS): Aerometric Information Retrieval System Facility Subsystem (AFS)

The database is a sub-system of Aerometric Information Retrieval System (AIRS). AFS contains compliance data on air pollution point sources regulated by the U.S. EPA and/or state and local air regulatory agencies. This information comes from source reports by various stationary sources of air pollution, such as electric power plants, steel mills, factories, and universities, and provides information about the air pollutants they produce. Action, air program, air program pollutant, and general level plant data. It is used to track emissions and compliance data from industrial plants.

Date of Government Version: 10/12/2016 Date Data Arrived at EDR: 10/26/2016 Date Made Active in Reports: 02/03/2017

Number of Days to Update: 100

Source: EPA

Telephone: 202-564-2496 Last EDR Contact: 09/26/2017

Next Scheduled EDR Contact: 01/08/2018
Data Release Frequency: No Update Planned

US AIRS MINOR: Air Facility System Data A listing of minor source facilities.

Date of Government Version: 10/12/2016 Date Data Arrived at EDR: 10/26/2016 Date Made Active in Reports: 02/03/2017

Number of Days to Update: 100

Source: EPA

Telephone: 202-564-2496 Last EDR Contact: 09/26/2017

Next Scheduled EDR Contact: 01/08/2018

Data Release Frequency: No Update Planned

US MINES: Mines Master Index File

Contains all mine identification numbers issued for mines active or opened since 1971. The data also includes violation information.

Date of Government Version: 02/01/2021 Date Data Arrived at EDR: 02/24/2021 Date Made Active in Reports: 05/19/2021

Number of Days to Update: 84

Source: Department of Labor, Mine Safety and Health Administration

Telephone: 303-231-5959 Last EDR Contact: 05/25/2021

Next Scheduled EDR Contact: 09/06/2021 Data Release Frequency: Semi-Annually

MINES VIOLATIONS: MSHA Violation Assessment Data

Mines violation and assessment information. Department of Labor, Mine Safety & Health Administration.

Date of Government Version: 05/27/2021 Date Data Arrived at EDR: 05/27/2021 Date Made Active in Reports: 06/10/2021

Number of Days to Update: 14

Source: DOL, Mine Safety & Health Admi

Telephone: 202-693-9424 Last EDR Contact: 07/01/2021

Next Scheduled EDR Contact: 09/13/2021 Data Release Frequency: Quarterly

US MINES 2: Ferrous and Nonferrous Metal Mines Database Listing

This map layer includes ferrous (ferrous metal mines are facilities that extract ferrous metals, such as iron ore or molybdenum) and nonferrous (Nonferrous metal mines are facilities that extract nonferrous metals, such as gold, silver, copper, zinc, and lead) metal mines in the United States.

Date of Government Version: 05/06/2020 Date Data Arrived at EDR: 05/27/2020 Date Made Active in Reports: 08/13/2020

Number of Days to Update: 78

Source: USGS Telephone: 703-648-7709

Telephone: 703-648-7709 Last EDR Contact: 05/27/2021

Next Scheduled EDR Contact: 09/06/2021 Data Release Frequency: Varies

US MINES 3: Active Mines & Mineral Plants Database Listing

Active Mines and Mineral Processing Plant operations for commodities monitored by the Minerals Information Team of the USGS.

Date of Government Version: 04/14/2011 Date Data Arrived at EDR: 06/08/2011 Date Made Active in Reports: 09/13/2011

Number of Days to Update: 97

Source: USGS

Telephone: 703-648-7709 Last EDR Contact: 05/27/2021

Next Scheduled EDR Contact: 09/06/2021 Data Release Frequency: Varies

ABANDONED MINES: Abandoned Mines

An inventory of land and water impacted by past mining (primarily coal mining) is maintained by OSMRE to provide information needed to implement the Surface Mining Control and Reclamation Act of 1977 (SMCRA). The inventory contains information on the location, type, and extent of AML impacts, as well as, information on the cost associated with the reclamation of those problems. The inventory is based upon field surveys by State, Tribal, and OSMRE program officials. It is dynamic to the extent that it is modified as new problems are identified and existing problems are reclaimed.

Date of Government Version: 03/23/2021 Date Data Arrived at EDR: 03/25/2021 Date Made Active in Reports: 06/17/2021

Number of Days to Update: 84

Source: Department of Interior Telephone: 202-208-2609 Last EDR Contact: 06/14/2021

Next Scheduled EDR Contact: 09/20/2021 Data Release Frequency: Quarterly

FINDS: Facility Index System/Facility Registry System

Facility Index System. FINDS contains both facility information and 'pointers' to other sources that contain more detail. EDR includes the following FINDS databases in this report: PCS (Permit Compliance System), AIRS (Aerometric Information Retrieval System), DOCKET (Enforcement Docket used to manage and track information on civil judicial enforcement cases for all environmental statutes), FURS (Federal Underground Injection Control), C-DOCKET (Criminal Docket System used to track criminal enforcement actions for all environmental statutes), FFIS (Federal Facilities Information System), STATE (State Environmental Laws and Statutes), and PADS (PCB Activity Data System).

Date of Government Version: 02/03/2021 Date Data Arrived at EDR: 03/03/2021 Date Made Active in Reports: 04/05/2021

Number of Days to Update: 33

Source: EPA

Telephone: (214) 665-2200 Last EDR Contact: 05/18/2021

Next Scheduled EDR Contact: 09/13/2021 Data Release Frequency: Quarterly

ECHO: Enforcement & Compliance History Information

ECHO provides integrated compliance and enforcement information for about 800,000 regulated facilities nationwide.

Date of Government Version: 04/04/2021 Date Data Arrived at EDR: 04/06/2021 Date Made Active in Reports: 06/25/2021

Number of Days to Update: 80

Source: Environmental Protection Agency

Telephone: 202-564-2280 Last EDR Contact: 07/01/2021

Next Scheduled EDR Contact: 10/18/2021 Data Release Frequency: Quarterly

UXO: Unexploded Ordnance Sites

A listing of unexploded ordnance site locations

Date of Government Version: 12/31/2018 Date Data Arrived at EDR: 07/02/2020 Date Made Active in Reports: 09/17/2020

Number of Days to Update: 77

Source: Department of Defense Telephone: 703-704-1564 Last EDR Contact: 07/07/2021

Next Scheduled EDR Contact: 10/25/2021 Data Release Frequency: Varies

DOCKET HWC: Hazardous Waste Compliance Docket Listing

A complete list of the Federal Agency Hazardous Waste Compliance Docket Facilities.

Date of Government Version: 11/03/2020 Date Data Arrived at EDR: 11/17/2020 Date Made Active in Reports: 02/09/2021

Number of Days to Update: 84

Source: Environmental Protection Agency

Telephone: 202-564-0527 Last EDR Contact: 05/21/2021

Next Scheduled EDR Contact: 09/06/2021 Data Release Frequency: Varies

FUELS PROGRAM: EPA Fuels Program Registered Listing

This listing includes facilities that are registered under the Part 80 (Code of Federal Regulations) EPA Fuels

Programs. All companies now are required to submit new and updated registrations.

Date of Government Version: 02/17/2021 Date Data Arrived at EDR: 02/17/2021 Date Made Active in Reports: 03/22/2021

Number of Days to Update: 33

Source: EPA

Telephone: 800-385-6164 Last EDR Contact: 05/14/2021

Next Scheduled EDR Contact: 08/30/2021 Data Release Frequency: Quarterly

AIRS: Air Permit List

A listing of facilities with air permits issued by the Air Permits Division

Date of Government Version: 01/08/2021 Date Data Arrived at EDR: 02/09/2021 Date Made Active in Reports: 05/05/2021

Number of Days to Update: 85

Source: Department of Environmental Quality

Telephone: 225-219-3417 Last EDR Contact: 05/05/2021

Next Scheduled EDR Contact: 08/23/2021 Data Release Frequency: Varies

ASBESTOS: Asbestos Projects List

Asbestos demolition and renovation notification projects locations in the state.

Date of Government Version: 12/31/2020 Date Data Arrived at EDR: 04/13/2021 Date Made Active in Reports: 06/30/2021

Number of Days to Update: 78

Source: Department of Environmental Quality

Telephone: 225-219-3181 Last EDR Contact: 07/07/2021

Next Scheduled EDR Contact: 10/25/2021 Data Release Frequency: Annually

COAL ASH: Coal Ash Disposal Sites
A listing of coal ash impoundments.

Date of Government Version: 04/10/2018 Date Data Arrived at EDR: 04/12/2018 Date Made Active in Reports: 04/26/2018

Number of Days to Update: 14

Source: Department of Environmental Quality

Telephone: 225-219-3168 Last EDR Contact: 06/29/2021

Next Scheduled EDR Contact: 10/18/2021

Data Release Frequency: Varies

DRYCLEANERS: Drycleaner Facility Listing A listing of drycleaner facilities.

Date of Government Version: 04/05/2021 Date Data Arrived at EDR: 04/06/2021 Date Made Active in Reports: 06/23/2021

Number of Days to Update: 78

Source: Department of Environmental Quality

Telephone: 225-219-3168 Last EDR Contact: 07/07/2021

Next Scheduled EDR Contact: 10/25/2021 Data Release Frequency: Varies

Financial Assurance 1: Financial Assurance Information

Financial assurance is intended to ensure that resources are available to pay for the cost of closure, post-closure care, and corrective measures if the owner or operator of a regulated facility is unable or unwilling to pay

Date of Government Version: 04/16/2021 Date Data Arrived at EDR: 04/21/2021 Date Made Active in Reports: 07/08/2021

Number of Days to Update: 78

Source: Department of Environmental Quality

Telephone: 225-219-3168 Last EDR Contact: 07/14/2021

Next Scheduled EDR Contact: 11/01/2021 Data Release Frequency: Varies

Financial Assurance 2: Financial Assurance Information Listing

Information for solid waste facilities. Financial assurance is intended to ensure that resources are available to pay for the cost of closure, post-closure care, and corrective measures if the owner or operator of a regulated facility is unable or unwilling to pay

Date of Government Version: 04/16/2021 Date Data Arrived at EDR: 04/21/2021 Date Made Active in Reports: 07/08/2021

Number of Days to Update: 78

Source: Department of Environmental Quality

Telephone: 225-219-3168 Last EDR Contact: 07/14/2021

Next Scheduled EDR Contact: 11/01/2021 Data Release Frequency: Varies

NPDES: LPDES Permits Database

A listing of sites with a Louisiana Pollutant Discharge Elimination System (LPDES) program issued permit.

Date of Government Version: 04/16/2021 Date Data Arrived at EDR: 04/21/2021 Date Made Active in Reports: 07/09/2021

Number of Days to Update: 79

Source: Department of Environmental Quality

Telephone: 225-219-3181 Last EDR Contact: 07/14/2021

Next Scheduled EDR Contact: 11/01/2021 Data Release Frequency: Varies

REM: Division of Remediation Services Database

Facilities or sites come to the Underground Storage Tank and Remediation Divison either through self notification or referral. These sites are designated for remediation via the following regulatory paths: Solid Waste (SW), Hazardous Waste (Haz Waste), Groundwater (Grwater), Inactive & Abandoned Sites (Confirmed or Potential), or Underground Storage Tanks (UST).

Date of Government Version: 06/28/2021 Date Data Arrived at EDR: 07/01/2021 Date Made Active in Reports: 07/02/2021

Number of Days to Update: 1

Source: Department of Environmental Quality

Telephone: 225-219-3168 Last EDR Contact: 06/28/2021

Next Scheduled EDR Contact: 10/25/2021 Data Release Frequency: Quarterly

UIC: Underground Injection Wells Listing

A listing of underground injection well locations.

Date of Government Version: 02/02/2021 Date Data Arrived at EDR: 02/24/2021 Date Made Active in Reports: 05/17/2021

Number of Days to Update: 82

Source: Department of fNatural Resources

Telephone: 225-342-5515 Last EDR Contact: 05/25/2021

Next Scheduled EDR Contact: 09/06/2021 Data Release Frequency: Varies

MINES MRDS: Mineral Resources Data System

Mineral Resources Data System

Date of Government Version: 04/06/2018 Date Data Arrived at EDR: 10/21/2019 Date Made Active in Reports: 10/24/2019

Number of Days to Update: 3

Source: USGS

Telephone: 703-648-6533 Last EDR Contact: 05/27/2021

Next Scheduled EDR Contact: 09/06/2021 Data Release Frequency: Varies

PCS: Permit Compliance System

PCS is a computerized management information system that contains data on National Pollutant Discharge Elimination System (NPDES) permit holding facilities. PCS tracks the permit, compliance, and enforcement status of NPDES facilities.

Date of Government Version: 07/14/2011 Date Data Arrived at EDR: 08/05/2011 Date Made Active in Reports: 09/29/2011

Number of Days to Update: 55

Source: EPA, Office of Water Telephone: 202-564-2496 Last EDR Contact: 06/30/2021

Next Scheduled EDR Contact: 10/18/2021 Data Release Frequency: No Update Planned

PCS ENF: Enforcement data

No description is available for this data

Date of Government Version: 12/31/2014 Date Data Arrived at EDR: 02/05/2015 Date Made Active in Reports: 03/06/2015

Number of Days to Update: 29

Source: EPA

Telephone: 202-564-2497 Last EDR Contact: 06/30/2021

Next Scheduled EDR Contact: 10/18/2021 Data Release Frequency: No Update Planned

PCS INACTIVE: Listing of Inactive PCS Permits

An inactive permit is a facility that has shut down or is no longer discharging.

Date of Government Version: 11/05/2014 Date Data Arrived at EDR: 01/06/2015 Date Made Active in Reports: 05/06/2015

Number of Days to Update: 120

Source: EPA

Telephone: 202-564-2496 Last EDR Contact: 06/30/2021

Next Scheduled EDR Contact: 10/18/2021 Data Release Frequency: No Update Planned

EDR HIGH RISK HISTORICAL RECORDS

EDR Exclusive Records

EDR MGP: EDR Proprietary Manufactured Gas Plants

The EDR Proprietary Manufactured Gas Plant Database includes records of coal gas plants (manufactured gas plants) compiled by EDR's researchers. Manufactured gas sites were used in the United States from the 1800's to 1950's to produce a gas that could be distributed and used as fuel. These plants used whale oil, rosin, coal, or a mixture of coal, oil, and water that also produced a significant amount of waste. Many of the byproducts of the gas production, such as coal tar (oily waste containing volatile and non-volatile chemicals), sludges, oils and other compounds are potentially hazardous to human health and the environment. The byproduct from this process was frequently disposed of directly at the plant site and can remain or spread slowly, serving as a continuous source of soil and groundwater contamination.

Date of Government Version: N/A Source: EDR, Inc.
Date Data Arrived at EDR: N/A Telephone: N/A
Date Made Active in Reports: N/A Last EDR Contact: N/A

Number of Days to Update: N/A Next Scheduled EDR Contact: N/A

Data Release Frequency: No Update Planned

EDR Hist Auto: EDR Exclusive Historical Auto Stations

EDR has searched selected national collections of business directories and has collected listings of potential gas station/filling station/service station sites that were available to EDR researchers. EDR's review was limited to those categories of sources that might, in EDR's opinion, include gas station/filling station/service station establishments. The categories reviewed included, but were not limited to gas, gas station, gasoline station, filling station, auto, automobile repair, auto service station, service station, etc. This database falls within a category of information EDR classifies as "High Risk Historical Records", or HRHR. EDR's HRHR effort presents unique and sometimes proprietary data about past sites and operations that typically create environmental concerns, but may not show up in current government records searches.

Date of Government Version: N/A Source: EDR, Inc.

Date Data Arrived at EDR: N/A Telephone: N/A

Date Made Active in Reports: N/A Last EDR Contact: N/A

Number of Days to Update: N/A Next Scheduled EDR Contact: N/A Data Release Frequency: Varies

EDR Hist Cleaner: EDR Exclusive Historical Cleaners

EDR has searched selected national collections of business directories and has collected listings of potential dry cleaner sites that were available to EDR researchers. EDR's review was limited to those categories of sources that might, in EDR's opinion, include dry cleaning establishments. The categories reviewed included, but were not limited to dry cleaners, cleaners, laundry, laundromat, cleaning/laundry, wash & dry etc. This database falls within a category of information EDR classifies as "High Risk Historical Records", or HRHR. EDR's HRHR effort presents unique and sometimes proprietary data about past sites and operations that typically create environmental concerns, but may not show up in current government records searches.

Date of Government Version: N/A Date Data Arrived at EDR: N/A Date Made Active in Reports: N/A Number of Days to Update: N/A Source: EDR, Inc. Telephone: N/A Last EDR Contact: N/A

Next Scheduled EDR Contact: N/A Data Release Frequency: Varies

EDR RECOVERED GOVERNMENT ARCHIVES

Exclusive Recovered Govt. Archives

RGA HWS: Recovered Government Archive State Hazardous Waste Facilities List

The EDR Recovered Government Archive State Hazardous Waste database provides a list of SHWS incidents derived from historical databases and includes many records that no longer appear in current government lists. Compiled from Records formerly available from the Department of Environmental Quality in Louisiana.

Date of Government Version: N/A
Date Data Arrived at EDR: 07/01/2013
Date Made Active in Reports: 01/03/2014
Number of Days to Update: 186

Source: Department of Environmental Quality Telephone: N/A

Last EDR Contact: 06/01/2012 Next Scheduled EDR Contact: N/A Data Release Frequency: Varies

RGA LF: Recovered Government Archive Solid Waste Facilities List

The EDR Recovered Government Archive Landfill database provides a list of landfills derived from historical databases and includes many records that no longer appear in current government lists. Compiled from Records formerly available from the Department of Environmental Quality in Louisiana.

Date of Government Version: N/A
Date Data Arrived at EDR: 07/01/2013
Date Made Active in Reports: 01/15/2014
Number of Days to Update: 198

Source: Department of Environmental Quality Telephone: N/A

Last EDR Contact: 06/01/2012

Next Scheduled EDR Contact: N/A Data Release Frequency: Varies

RGA LUST: Recovered Government Archive Leaking Underground Storage Tank

The EDR Recovered Government Archive Leaking Underground Storage Tank database provides a list of LUST incidents derived from historical databases and includes many records that no longer appear in current government lists. Compiled from Records formerly available from the Department of Environmental Quality in Louisiana.

Date of Government Version: N/A
Date Data Arrived at EDR: 07/01/2013
Date Made Active in Reports: 01/03/2014
Number of Days to Update: 186

Source: Department of Environmental Quality

Telephone: N/A

Last EDR Contact: 06/01/2012 Next Scheduled EDR Contact: N/A Data Release Frequency: Varies

OTHER DATABASE(S)

Depending on the geographic area covered by this report, the data provided in these specialty databases may or may not be complete. For example, the existence of wetlands information data in a specific report does not mean that all wetlands in the area covered by the report are included. Moreover, the absence of any reported wetlands information does not necessarily mean that wetlands do not exist in the area covered by the report.

CT MANIFEST: Hazardous Waste Manifest Data

Facility and manifest data. Manifest is a document that lists and tracks hazardous waste from the generator through transporters to a tsd facility.

Date of Government Version: 10/05/2020 Date Data Arrived at EDR: 02/17/2021 Date Made Active in Reports: 05/10/2021 Source: Department of Energy & Environmental Protection

Telephone: 860-424-3375 Last EDR Contact: 05/11/2021

Number of Days to Update: 82

Next Scheduled EDR Contact: 08/23/2021 Data Release Frequency: No Update Planned

NY MANIFEST: Facility and Manifest Data

Manifest is a document that lists and tracks hazardous waste from the generator through transporters to a TSD

acility.

Date of Government Version: 01/01/2019 Date Data Arrived at EDR: 04/29/2020 Date Made Active in Reports: 07/10/2020

Number of Days to Update: 72

Source: Department of Environmental Conservation

Telephone: 518-402-8651 Last EDR Contact: 04/30/2021

Next Scheduled EDR Contact: 08/09/2021 Data Release Frequency: Quarterly

PA MANIFEST: Manifest Information
Hazardous waste manifest information.

Date of Government Version: 06/30/2018 Date Data Arrived at EDR: 07/19/2019 Date Made Active in Reports: 09/10/2019

Number of Days to Update: 53

Source: Department of Environmental Protection

Telephone: 717-783-8990 Last EDR Contact: 07/07/2021

Next Scheduled EDR Contact: 10/25/2021 Data Release Frequency: Annually

WI MANIFEST: Manifest Information

Hazardous waste manifest information.

Date of Government Version: 05/31/2018 Date Data Arrived at EDR: 06/19/2019 Date Made Active in Reports: 09/03/2019

Number of Days to Update: 76

Source: Department of Natural Resources

Telephone: N/A

Last EDR Contact: 06/03/2021

Next Scheduled EDR Contact: 09/20/2021 Data Release Frequency: Annually

Oil/Gas Pipelines

Source: Endeavor Business Media

Petroleum Bundle (Crude Oil, Refined Products, Petrochemicals, Gas Liquids (LPG/NGL), and Specialty Gases (Miscellaneous)) N = Natural Gas Bundle (Natural Gas, Gas Liquids (LPG/NGL), and Specialty Gases (Miscellaneous)). This map includes information copyrighted by Endeavor Business Media. This information is provided on a best effort basis and Endeavor Business Media does not guarantee its accuracy nor warrant its fitness for any particular purpose. Such information has been reprinted with the permission of Endeavor Business Media.

Electric Power Transmission Line Data

Source: Endeavor Business Media

This map includes information copyrighted by Endeavor Business Media. This information is provided on a best effort basis and Endeavor Business Media does not guarantee its accuracy nor warrant its fitness for any particular purpose. Such information has been reprinted with the permission of Endeavor Business Media.

Sensitive Receptors: There are individuals deemed sensitive receptors due to their fragile immune systems and special sensitivity to environmental discharges. These sensitive receptors typically include the elderly, the sick, and children. While the location of all sensitive receptors cannot be determined, EDR indicates those buildings and facilities - schools, daycares, hospitals, medical centers, and nursing homes - where individuals who are sensitive receptors are likely to be located.

AHA Hospitals:

Source: American Hospital Association, Inc.

Telephone: 312-280-5991

The database includes a listing of hospitals based on the American Hospital Association's annual survey of hospitals.

Medical Centers: Provider of Services Listing

Source: Centers for Medicare & Medicaid Services

Telephone: 410-786-3000

A listing of hospitals with Medicare provider number, produced by Centers of Medicare & Medicaid Services,

a federal agency within the U.S. Department of Health and Human Services.

Nursing Homes

Source: National Institutes of Health

Telephone: 301-594-6248

Information on Medicare and Medicaid certified nursing homes in the United States.

Public Schools

Source: National Center for Education Statistics

Telephone: 202-502-7300

The National Center for Education Statistics' primary database on elementary

and secondary public education in the United States. It is a comprehensive, annual, national statistical database of all public elementary and secondary schools and school districts, which contains data that are comparable across all states.

Private Schools

Source: National Center for Education Statistics

Telephone: 202-502-7300

The National Center for Education Statistics' primary database on private school locations in the United States.

Flood Zone Data: This data was obtained from the Federal Emergency Management Agency (FEMA). It depicts 100-year and 500-year flood zones as defined by FEMA. It includes the National Flood Hazard Layer (NFHL) which incorporates Flood Insurance Rate Map (FIRM) data and Q3 data from FEMA in areas not covered by NFHL.

Source: FEMA

Telephone: 877-336-2627

Date of Government Version: 2003, 2015

NWI: National Wetlands Inventory. This data, available in select counties across the country, was obtained by EDR in 2002, 2005 and 2010 from the U.S. Fish and Wildlife Service.

STREET AND ADDRESS INFORMATION

© 2015 TomTom North America, Inc. All rights reserved. This material is proprietary and the subject of copyright protection and other intellectual property rights owned by or licensed to Tele Atlas North America, Inc. The use of this material is subject to the terms of a license agreement. You will be held liable for any unauthorized copying or disclosure of this material.

INTERVIEW DOCUMENTATION

X3. User Questionnaire

In order to qualify for one of the Landowner Liability Protections (LLPs)³⁵ offered by the Small Business Liability Relief and Brownfields Revitalization Act of 2001 (the "*Brownfields Amendments*"), ³⁶ the user must provide the following information (if available) to the environmental professional. Failure to provide this information could result in a determination that "all appropriate inquiry" is not complete.

	ana Economic Partnership (NLEP)		
ess: Roy Hop	py Hopkins Dr. Vivian, LA 71082	Phone:	(318) 677- 2512
ct Property:	Ward II Industrial Park	· 	
1. Enviro	onmental cleanup liens that are filed o	r recorded against	the site (40 CFR 312.25).
Are you awar	re of any environmental cleanup liens ag	gainst the property t	hat are filed or recorded under federal, tribal, state or local law?
As per the Ph	ase I ESA conducted by Alliance Inc. in De	ecember 2010, the ov	rner is not aware of any environmental liens filed or recorded against the s
2. Activit	ty and land use limitations that are in	place on the site or	that have been filed or recorded in a registry (40 CFR 312.26).
Are you awar		ontrols, land use res	trictions or institutional controls that are in place at the site and/or h
There is no z	oning at the site. However, the industr	rial park is intended	for industrial manufacturing and distribution. There are industrial p.
covenants th	at indicate height restrictions (45 ft.) a	nd minimum set-ba	cks.
3. Specia	lized knowledge or experience of the p	person seeking to q	ualify of rthe LLP (40 CFR 312,28).
As the user o involved in t	f this ESA do you have any specialized he same line of business as the curre	knowledge or expen	ience related to the property or nearby properties? For example, are ants of the property or an adjoining property so that you would h
As the user o involved in t specialized ke	f this ESA do you have any specialized he same line of business as the currenowledge of the chemicals and processe	knowledge or experent or former occupes used in this type of	ience related to the property or nearby properties? For example, are ants of the property or an adjoining property so that you would he follows:
As the user o involved in t specialized ke No, this park	f this ESA do you have any specialized he same line of business as the currenowledge of the chemicals and processe is owned by two public entities - Ward I	knowledge or expent or former occupes used in this type of Industrial Develop	ience related to the property or nearby properties? For example, are ants of the property or an adjoining property so that you would be business? The component of the Caddo Parish Commission. Neither property so the commission of the caddo Parish Commission.
As the user o involved in t specialized ke No, this park	f this ESA do you have any specialized he same line of business as the currenowledge of the chemicals and processe is owned by two public entities - Ward I	knowledge or expent or former occupes used in this type of Industrial Develop	ience related to the property or nearby properties? For example, are ants of the property or an adjoining property so that you would I f business?
As the user o involved in t specialized ke No, this park	f this ESA do you have any specialized he same line of business as the currenowledge of the chemicals and processe is owned by two public entities - Ward I	knowledge or expent or former occupes used in this type of Industrial Develop	ience related to the property or nearby properties? For example, are ants of the property or an adjoining property so that you would be business? The component of the Caddo Parish Commission. Neither property so the commission.
As the user o involved in t specialized ke No, this park	f this ESA do you have any specialized he same line of business as the currenowledge of the chemicals and processe is owned by two public entities - Ward I	knowledge or expent or former occupes used in this type of Industrial Develop	ience related to the property or nearby properties? For example, are ants of the property or an adjoining property so that you would be business? The component of the Caddo Parish Commission. Neither property so the commission.
As the user o involved in t specialized ke No, this park	f this ESA do you have any specialized he same line of business as the currenowledge of the chemicals and processe is owned by two public entities - Ward I	knowledge or expent or former occupes used in this type of Industrial Develop	ience related to the property or nearby properties? For example, are ants of the property or an adjoining property so that you would be business? The component of the Caddo Parish Commission. Neither property so the commission of the caddo Parish Commission.
As the user o involved in t specialized ke No, this park owner is eng	f this ESA do you have any specialized he same line of business as the currenowledge of the chemicals and processe is owned by two public entities - Ward I aged in business that provides special	knowledge or expent or former occup is used in this type of Industrial Developing of the knowledge of	ience related to the property or nearby properties? For example, are ants of the property or an adjoining property so that you would be business? ment Corporation and the Caddo Parish Commission. Neither prope chemicals and processes used by neighboring parcels.
As the user o involved in t specialized ke No, this park owner is eng	f this ESA do you have any specialized he same line of business as the currenowledge of the chemicals and processe is owned by two public entities - Ward I aged in business that provides special	knowledge or expent or former occup is used in this type of Industrial Developing of the knowledge of	ience related to the property or nearby properties? For example, are ants of the property or an adjoining property so that you would be business? The component of the Caddo Parish Commission. Neither property so the commission.
As the user o involved in t specialized kn No, this park owner is eng	f this ESA do you have any specialized he same line of business as the currenowledge of the chemicals and processe is owned by two public entities - Ward I aged in business that provides special onship of the purchase price to the fair chase price being paid for this propert	knowledge or expent or former occup is used in this type of Industrial Develop lized knowledge of the market value of the y reasonably reflective.	ience related to the property or nearby properties? For example, are ants of the property or an adjoining property so that you would be fouriess? ment Corporation and the Caddo Parish Commission. Neither proper chemicals and processes used by neighboring parcels. the property if it were not contaminated (40 CFR 312.29).
As the user o involved in t specialized kn No, this park owner is eng	f this ESA do you have any specialized he same line of business as the curre nowledge of the chemicals and processe is owned by two public entities - Ward I aged in business that provides special onship of the purchase price to the fair chase price being paid for this propert twe you considered whether the lower price in the same pric	knowledge or experint or former occup is used in this type of I Industrial Develope lized knowledge of r market value of to y reasonably reflect urchase price is because	ience related to the property or nearby properties? For example, are ants of the property or an adjoining property so that you would help business? ment Corporation and the Caddo Parish Commission. Neither proper chemicals and processes used by neighboring parcels.

	ommonly known or reasonably ascertainable information about the property (40 CFR 312.30).
Are you	aware of commonly known or reasonably ascertainable information about the property that would help the environmental professions
a)	fy conditions indicative of released or threatened releases? For example, as user, Do you know the past uses of the property?
b)	Do you know of specific chemicals that are present or once were present at the property?
c)	Do you know of spills or other chemical releases that have taken place at the property?
d)	Do you know of any environmental cleanups that have taken place at the property?
0.00	ance Records of Caddo Parish, LA were examined for the surface ownership of the subject property. Recent past owners have been Lakeway Development, Barrow Health, and Texaco,
u)	Texas.v.
b) No	
c) No	
d) No	
	he degree of obviousness of the presence of likely presence of contamination at the property, and the ability to detect the nation by appropriate investigation (40 CFR 312.31).
	ser of this ESA, based on your knowledge and experience related to the property are there any obvious indicators that point to the or likely presence of contamination?
No	
	lditional information required:
	or Phase I ESA:
	is information to help market Ward II Industrial Park as a viable location for manufacturers and distributors
Type of p Sale	property and type of property transaction (sale, purchase, exchange, ect.)
	Property Address:
Roy Ho	opy Hopkins Dr. Vivian, LA 71082
Any scop No	e of services required beyond those outlined in ASTM E 1527 05:
Identifica	tion of all parties who will rely on the Phase I report:
Ward II	Industrial Development Corporation, Caddo Parish Commission, North Louisiana Economic Partnership
Site Cont	act and contact information:
James L	aCaze, President, Ward II Industrial Development Corporation (318.470.8791 or info@caddoward2industrialpark.com)
Special T	erms and/or conditions:
And the same	
	r knowledge, experience or reports that may be pertinent to the environmental professional:
	is a Phase I ESA completed in December 2010 by Alliance Inc. Additional due diligence can be downloaded from this URL:
nttps://bu	ildingsandsites.com/nlep/Property/Detail/3371/Ward-II-Industrial-Park
-	
Signature	. M Date: 7 29 2021
J	ustyn B Dixon President NLEP
F	resident NLEP

Phone Interviews:

Our Client: North Louisiana Economic Partnership

Project # 2021-0236

Ward II Industrial Park

400 Roy Hoppy Hopkins Drive #B, Vivian, LA 71082

1. Fire Department

See response in Section 3. All public information requests are submitted to the Caddo Parish Communications manager.

Have you had any emergency response to this address? If yes, are you aware of any chemical or petroleum spills? See Section 3

2. Health Department

Please find a copy of the Consumer Confidence Report for the Vivian Water System, Public Water Supply ID: LA1017037, in the appendices of this report.

3. Emergency Management Agency

Public Information Requests are submitted to Krystle Beauchamp, Communications Manager for Caddo Parish

Phone: 318-226-6900 kbeauchamp@caddo.org

Have you had any emergency responses to this address, especially any instances of environmental concerns that you are aware of reported for subject property, such as petroleum spills? PH called and left a voicemail for Ms. Beauchamp on 08/23/2021 and followed up with an e-mail Public Information Request.

ADDITIONAL SERVICES DOCUMENTATION

VIVIAN WATER SYSTEM Public Water Supply ID: LA1017037

Consumer Confidence Report

2020 CCR

Additional Information and Electronic Copies can be found at www.ldh.la.gov/ccr

What you need to do:

Step 1: Review base report (numbered pages) for errors. If you are a surface water system, you must insert the turbidity data.

UCMR 4: If you have received data pertaining to the UCMR 4 list, that data must be included in the CCR Report. Additional information can be found at: www.ldh.la.gov/ccr

Step 2: Distribute completed report to your customers as outlined on the CCR Certification of Distribution Form no later than June 30, 2021.

Step 3: A completed CCR Certification of Distribution Form including a copy of the final CCR report shall be submitted to the State at the address provided on the form no later than September 30, 2021.

Notes:

This page is not part of your CCR; it is only the instruction page. The pages that are numbered in the upper right hand corner are the report pages.

The Water We Drink

VIVIAN WATER SYSTEM

Public Water Supply ID: LA1017037

We are pleased to present to you the Annual Water Quality Report for the year 2020. This report is designed to inform you about the quality of your water and services we deliver to you every day (Este informe contiene información muy importante sobre su agua potable. Tradúzcalo o hable con alguien que lo entienda bien). Our constant goal is to provide you with a safe and dependable supply of drinking water. We want you to understand the efforts we make to continually improve the water treatment process and protect our water resources. We are committed to ensuring the quality of your water.

Our water source(s) are listed below:

Source Name	Source Water Type	Source Water Body Name
INTAKE JAMES BAYOU CADDO LAKE	Surface Water	CADDO LAKE

The sources of drinking water (both tap water and bottled water) include rivers, lakes, streams, ponds, reservoirs, springs, and wells. As water travels over the surface of land or through the ground, it dissolves naturally-occurring minerals and, in some cases, radioactive material, and can pick up substances resulting from the presence of animals or from human activity. Contaminants that may be present in source water include:

<u>Microbial Contaminants</u> - such as viruses and bacteria, which may come from sewage treatment plants, septic systems, agricultural livestock operations, and wildlife.

<u>Inorganic Contaminants</u> - such as salts and metals, which can be naturally-occurring or result from urban stormwater runoff, industrial, or domestic wastewater discharges, oil and gas production, mining, or farming.

Pesticides and Herbicides - which may come from a variety of sources such as agriculture, urban stormwater runoff, and residential uses.

<u>Organic Chemical Contaminants</u> – including synthetic and volatile organic chemicals, which are by-products of industrial processes and petroleum production, and can also come from gas stations, urban stormwater runoff, and septic systems.

Radioactive Contaminants – which can be naturally-occurring or be the result of oil and gas production and mining activities.

A Source Water Assessment Plan (SWAP) is now available from our office. This plan is an assessment of a delineated area around our listed sources through which contaminants, if present, could migrate and reach our source water. It also includes an inventory of potential sources of contamination within the delineated area, and a determination of the water supply's susceptibility to contamination by the identified potential sources. According to the Source Water Assessment Plan, our water system had a susceptibility rating of 'HIGH'. If you would like to review the Source Water Assessment Plan, please feel free to contact our office.

In order to ensure that tap water is safe to drink, EPA prescribes regulations which limit the amount of certain contaminants in water provided by public water systems. Food and Drug Administration regulations establish limits for contaminants in bottled water which must provide the same protection for public health. We want our valued customers to be informed about their water utility. If you have any questions about this report, want to attend any scheduled meetings, or simply want to learn more about your drinking water, please contact RONNIE FESTERVAN at 318-375-3856.

If present, elevated levels of lead can cause serious health problems, especially for pregnant women and young children. Lead in drinking water is primarily from materials and components associated with service lines and home plumbing. VIVIAN WATER SYSTEM is responsible for providing high quality drinking water, but cannot control the variety of materials used in plumbing components. When your water has been sitting for several hours, you can minimize the potential for lead exposure by flushing your tap for 30 seconds to 2 minutes before using water for drinking or cooking. If you are concerned about lead in your water, you may wish to have your water tested. Information on lead in drinking water, testing methods, and steps you can take to minimize exposure is available from the Safe Drinking Water Hotline or at http://www.epa.gov/safewater/lead.

The Louisiana Department of Health routinely monitors for constituents in your drinking water according to Federal and State laws. The tables that follow show the results of our monitoring during the period of January 1st to December 31st, 2020. Drinking water, including bottled water, may reasonably be expected to contain at least small amounts of some contaminants. The presence of contaminants does not necessarily indicate that water poses a health risk.

In the tables below, you will find many terms and abbreviations you might not be familiar with. To help you better understand these terms, we've provided the following definitions:

Parts per million (ppm) or Milligrams per liter (mg/L) – one part per million corresponds to one minute in two years or a single penny in \$10,000.

Parts per billion (ppb) or Micrograms per liter (ug/L) – one part per billion corresponds to one minute in 2,000 years, or a single penny in \$10,000,000.

<u>Picocuries per liter (pCi/L)</u> – picocuries per liter is a measure of the radioactivity in water.

<u>Nephelometric Turbidity Unit (NTU)</u> – nephelometric turbidity unit is a measure of the clarity of water. Turbidity in excess of 5 NTU is just noticeable to the average person.

<u>Treatment Technique (TT)</u> – an enforceable procedure or level of technological performance which public water systems must follow to ensure control of a contaminant.

Action level (AL) – the concentration of a contaminant that, if exceeded, triggers treatment or other requirements that a water system must follow.

<u>Maximum contaminant level (MCL)</u> – the "Maximum Allowed" MCL is the highest level of a contaminant that is allowed in drinking water. MCL's are set as close to the MCLG's as feasible using the best available treatment technology.

<u>Maximum contaminant level goal (MCLG)</u> – the "Goal" is the level of a contaminant in drinking water below which there is no known or expected risk to human health. MCLG's allow for a margin of safety.

<u>Maximum residual disinfectant level (MRDL)</u> – The highest level of a disinfectant allowed in drinking water. There is convincing evidence that addition of a disinfectant is necessary for control of microbial contaminants.

<u>Maximum residual disinfectant level goal (MRDLG)</u> – The level of a drinking water disinfectant below which there is no known or expected risk to health. MRDLGs do not reflect the benefits of the use of disinfectants to control microbial contaminants.

<u>Level 1 assessment</u> – A study of the water system to identify potential problems and determine (if possible) why total coliform bacteria have been found in our water system.

<u>Level 2 Assessment</u> – A very detailed study of the water system to identify potential problems and determine (if possible) why an E. coli MCL violation has occurred and/or why total coliform bacteria have been found in our water system on multiple occasions.

During the period covered by this report we had below noted violations of drinking water regulations.

Compliance Period	Analyte	Type

No Violations Occurred in the Calendar Year of 2020

Our water system tested a minimum of 4 samples per month in accordance with the Total Coliform Rule for microbiological contaminants. With the microbiological samples collected, the water system collects disinfectant residuals to ensure control of microbial growth.

Disinfectant	Date	Highest RAA	Unit	Range	MRDL	MRDLG	Typical Source
CHLORAMINE	2020	1.7	ppm	0.57 - 3.21	4	4	Water additive used to control microbes.

In the tables below, we have shown the regulated contaminants that were detected. Chemical Sampling of our drinking water may not be required on an annual basis; therefore, information provided in this table refers back to the latest year of chemical sampling results.

Regulated Contaminants	Collection Date	Highest Value	Range	Unit	MCL	MCLG	Typical Source
No Detected Results were Found in the Calendar Year of 2020							

Radionuclides	Collection Date	Highest Value	Range	Unit	MCL	MCLG	Typical Source
GROSS BETA PARTICLE ACTIVITY	2/11/2020	2.3	2.3	pCi/I	50	0	Decay of natural and man-made deposits. Note: The gross beta particle activity MCL is 4 millirems/year annual dose equivalent to the total body or any internal organ. 50 pCi/L is used as a screening level.

Lead and Copper	Date	90 TH Percentile	Range	Unit	AL	Sites Over AL	Typical Source
COPPER, FREE	2017 - 2019	0.1	0 - 0.3	ppm	1.3	0	Corrosion of household plumbing systems; Erosion of natural deposits; Leaching from wood preservatives
LEAD	2017 - 2019	3	0 - 4	ppb	15	0	Corrosion of household plumbing systems; Erosion of natural deposits

Disinfection Byproducts	Sample Point	Period	Highest LRAA	Range	Unit	MCL	MCLG	Typical Source
TOTAL HALOACETIC ACIDS (HAA5)	959 S PINE ST	2020	58	40 - 122.2	ppb	60	0	By-product of drinking water disinfection
TOTAL HALOACETIC ACIDS (HAA5)	HOSSTON RD	2020	56	39.5 - 123	ppb	60	0	By-product of drinking water disinfection
ТТНМ	959 S PINE ST	2020	38	18.7 - 48.5	ppb	80	0	By-product of drinking water chlorination
ТТНМ	HOSSTON RD	2020	41	18.2 - 47.5	ppb	80	0	By-product of drinking water chlorination

Secondary Contaminants	Collection Date	Highest Value	Range	Unit	SMCL
ALUMINUM	2/11/2020	1.47	1.47	MG/L	0.2
CHLORIDE	2/11/2020	21	21	MG/L	250
IRON	2/11/2020	0.01	0.01	MG/L	0.3
MANGANESE	2/11/2020	0.03	0.03	MG/L	0.05
PH	2/11/2020	5.59	5.59	PH	8.5
SULFATE	2/11/2020	31	31	MG/L	250

Unresolved Significant Deficiencies

Additional Required Health Effects Language:

Some people who drink water containing haloacetic acids in excess of the MCL over many years may have an increased risk of getting cancer.

There are no additional required health effects violation notices.

Thank you for allowing us to continue providing your family with clean, quality water this year. In order to maintain a safe and dependable water supply we sometimes need to make improvements that will benefit all of our customers.

We at the VIVIAN WATER SYSTEM work around the clock to provide top quality drinking water to every tap. We ask that all our customers help us protect and conserve our water sources, which are the heart of our community, our way of life, and our children's future. Please call our office if you have questions.



United States Department of the Interior



FISH AND WILDLIFE SERVICE

Louisiana Ecological Services Field Office 200 Dulles Drive Lafavette, LA 70506

Phone: (337) 291-3100 Fax: (337) 291-3139

In Reply Refer To: September 28, 2021

Consultation Code: 04EL1000-2021-SLI-2562

Event Code: 04EL1000-2021-E-07004 Project Name: Ward II Industrial Park

Subject: List of threatened and endangered species that may occur in your proposed project

location or may be affected by your proposed project

To Whom It May Concern:

*Due to the Louisiana Governor's mandatory quarantine order for the coronavirus (COVID-19), and in order to keep our staff and the public safe, we are unable to accept or respond in a timely manner to consultation request or project review/concurrence that we receive through the U.S. Mail. Please submit your request electronically to lafayette@fws.gov or call 337-291-3100.

The enclosed species list identifies threatened, endangered and candidate species, as well as designated and proposed critical habitat that may occur within the boundary of your proposed project and may be affected by your proposed project. The Fish and Wildlife Service (Service) is providing this list under section 7 (c) of the Endangered Species Act (Act) of 1973, as amended (16 U.S.C. 1531 *et seq.*). Changes in this species list may occur due to new information from updated surveys, changes in species habitat, new listed species and other factors. Because of these possible changes, feel free to contact our office (337/291-3126) for more information or assistance regarding impacts to federally listed species. The Service recommends visiting the ECOS-IPaC site or the Louisiana Ecological Services website (www.fws.gov/lafayette) at regular intervals during project planning and implementation for updated species lists and information. An updated list may be requested through the ECOS-IPaC system by completing the same process used to receive the enclosed list.

The purpose of the Act is to provide a means whereby threatened and endangered species and the habitats upon which they depend may be conserved. Under sections 7(a)(1) and 7(a)(2) of the Act and its implementing regulations (50 CFR 402 et seq.), Federal agencies are required to utilize their authorities to carry out programs for the conservation of Federal trust resources and to determine whether projects may affect Federally listed species and/or designated critical habitat.

A Biological Assessment is required for construction projects (or other undertakings having similar physical impacts) that are major Federal actions significantly affecting the quality of the human environment as defined in the National Environmental Policy Act (42 U.S.C. 4332(2) (c)). For projects other than major construction activities, the Service suggests that a biological evaluation similar to a Biological Assessment be prepared to determine whether the project may affect listed or proposed species and/or designated or proposed critical habitat. Recommended contents of a Biological Assessment are described at 50 CFR 402.12.

If a Federal agency determines, based on the Biological Assessment or biological evaluation, that listed species and/or designated critical habitat may be affected (e.g. adverse, beneficial, insignificant or discountable) by the proposed project, the agency is required to consult with the Service pursuant to 50 CFR 402. In addition, the Service recommends that candidate species and proposed critical habitat be addressed within the consultation. More information on the regulations and procedures for section 7 consultation, including the role of permit or license applicants, can be found in the "Endangered Species Consultation Handbook" at http://www.fws.gov/endangered/esa-library/pdf/TOC-GLOS.PDF or by contacting our office at the number above.

Bald eagles have recovered and were removed from the List of Endangered and Threatened Species as of August 8, 2007. Although no longer listed, please be aware that bald eagles are protected under the Bald and Golden Eagle Protection Act (BGEPA) (16 U.S.C. 668 et seq.). The Service developed the National Bald Eagle Management (NBEM) Guidelines to provide landowners, land managers, and others with information and recommendations to minimize potential project impacts to bald eagles, particularly where such impacts may constitute "disturbance," which is prohibited by the BGEPA. A copy of the NBEM Guidelines is available at: http://www.fws.gov/southeast/es/baldeagle/NationalBaldEagleManagementGuidelines.pdf. Those guidelines recommend: (1) maintaining a specified distance between the activity and the nest (buffer area); (2) maintaining natural areas (preferably forested) between the activity and nest trees (landscape buffers); and (3) avoiding certain activities during the breeding season. Onsite personnel should be informed of the possible presence of nesting bald eagles within the project boundary, and should identify, avoid, and immediately report any such nests to this office. If a bald eagle nest occurs or is discovered within or adjacent to the proposed project area, then an evaluation must be performed to determine whether the project is likely to disturb nesting bald eagles. That evaluation may be conducted on-line at: http://www.fws.gov/southeast/es/ baldeagle. Following completion of the evaluation, that website will provide a determination of whether additional consultation is necessary. The Division of Migratory Birds for the Southeast Region of the Service (phone: 404/679-7051, e-mail: SEmigratorybirds@fws.gov) has the lead role in conducting any necessary consultation. Should you need further assistance interpreting the guidelines or performing an on-line project evaluation, please contact this office.

Guidance for minimizing impacts to migratory birds for projects including communications towers (e.g. cellular, digital television, radio and emergency broadcast) can be found at: http://www.fws.gov/migratorybirds/CurrentBirdIssues/Hazards/towers/towers.htm; http://fws.gov/migratorybirds/CurrentBirdIssues/Hazards/towers/comtow.html">http://fws.gov/migratorybirds/CurrentBirdIssues/Hazards/towers/comtow.html.

Activities that involve State-designated scenic streams and/or wetlands are regulated by the Louisiana Department of Wildlife and Fisheries and the U.S. Army Corps of Engineers, respectively. We, therefore, recommend that you contact those agencies to determine their interest in proposed projects in these areas.

Activities that would be located within a National Wildlife Refuge are regulated by the refuge staff. We, therefore, recommend that you contact them to determine their interest in proposed projects in these areas.

Additional information on Federal trust species in Louisiana can be obtained from the Louisiana Ecological Services website at: www.fws.gov/lafayette or by calling 337/291-3100.

We appreciate your concern for threatened and endangered species. The Service encourages Federal agencies to include conservation of threatened and endangered species into their project planning to further the purposes of the Act. Please include the Consultation Tracking Number in the header of this letter with any request for consultation or correspondence about your project that you submit to our office.

Attachment(s):

Official Species List

Official Species List

This list is provided pursuant to Section 7 of the Endangered Species Act, and fulfills the requirement for Federal agencies to "request of the Secretary of the Interior information whether any species which is listed or proposed to be listed may be present in the area of a proposed action".

This species list is provided by:

Louisiana Ecological Services Field Office 200 Dulles Drive Lafayette, LA 70506 (337) 291-3100

Project Summary

Consultation Code: 04EL1000-2021-SLI-2562

Event Code: Some(04EL1000-2021-E-07004)

Project Name: Ward II Industrial Park

Project Type: ** OTHER **

Project Description: The project is located in Caddo Parish, Louisiana and consists of

approximately 975.78 acres of predominately forested land. Additional smaller areas are in open field habitat. This site is being assessed for

potential industrial use.

Project Location:

Approximate location of the project can be viewed in Google Maps: https://www.google.com/maps/@32.83899200000005,-93.95870287687036,14z



Counties: Caddo County, Louisiana

Endangered Species Act Species

There is a total of 4 threatened, endangered, or candidate species on this species list.

Species on this list should be considered in an effects analysis for your project and could include species that exist in another geographic area. For example, certain fish may appear on the species list because a project could affect downstream species.

IPaC does not display listed species or critical habitats under the sole jurisdiction of NOAA Fisheries¹, as USFWS does not have the authority to speak on behalf of NOAA and the Department of Commerce.

See the "Critical habitats" section below for those critical habitats that lie wholly or partially within your project area under this office's jurisdiction. Please contact the designated FWS office if you have questions.

1. <u>NOAA Fisheries</u>, also known as the National Marine Fisheries Service (NMFS), is an office of the National Oceanic and Atmospheric Administration within the Department of Commerce.

Mammals

STATUS
Threatened

Birds

NAME	STATUS
Red-cockaded Woodpecker Picoides borealis	Endangered
No critical habitat has been designated for this species.	_
Species profile: https://ecos.fws.gov/ecp/species/7614	

Insects

NAME	STATUS
Monarch Butterfly <i>Danaus plexippus</i>	Candidate
No critical habitat has been designated for this species.	
Species profile: https://ecos.fws.gov/ecp/species/9743	

Flowering Plants

NAME	STATUS
Geocarpon minimum	Threatened

No critical habitat has been designated for this species. Species profile: https://ecos.fws.gov/ecp/species/7699

09/28/2021 Event Code: 04EL1000-2021-E-07004

Critical habitats

THERE ARE NO CRITICAL HABITATS WITHIN YOUR PROJECT AREA UNDER THIS OFFICE'S JURISDICTION.

